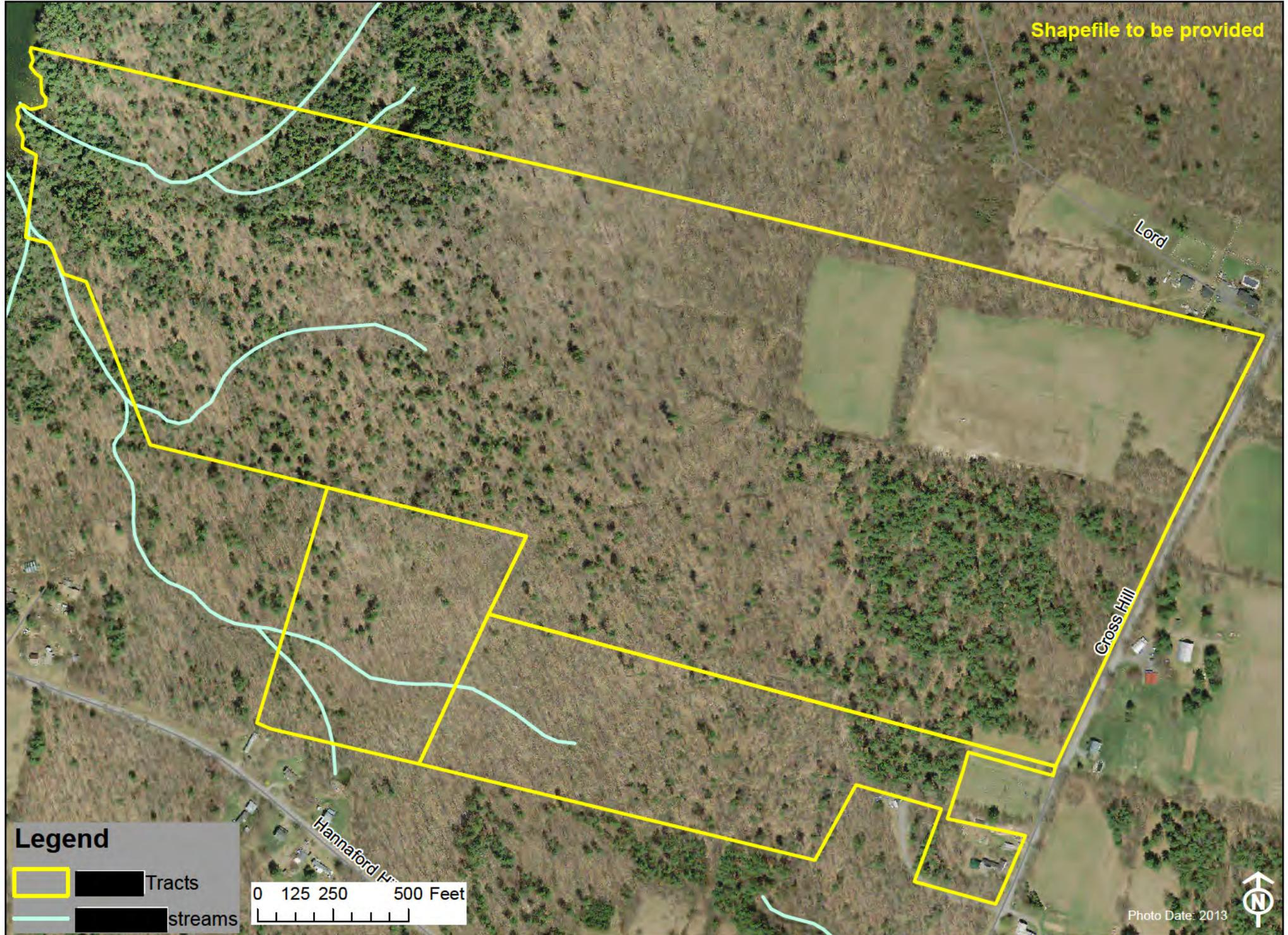


Shapefile to be provided



Legend

- [Yellow outline] [redacted] Tracts
- [Cyan line] [redacted] streams




Photo Date: 2013



Map 2 – Surveyed Acres and Search Route (track)

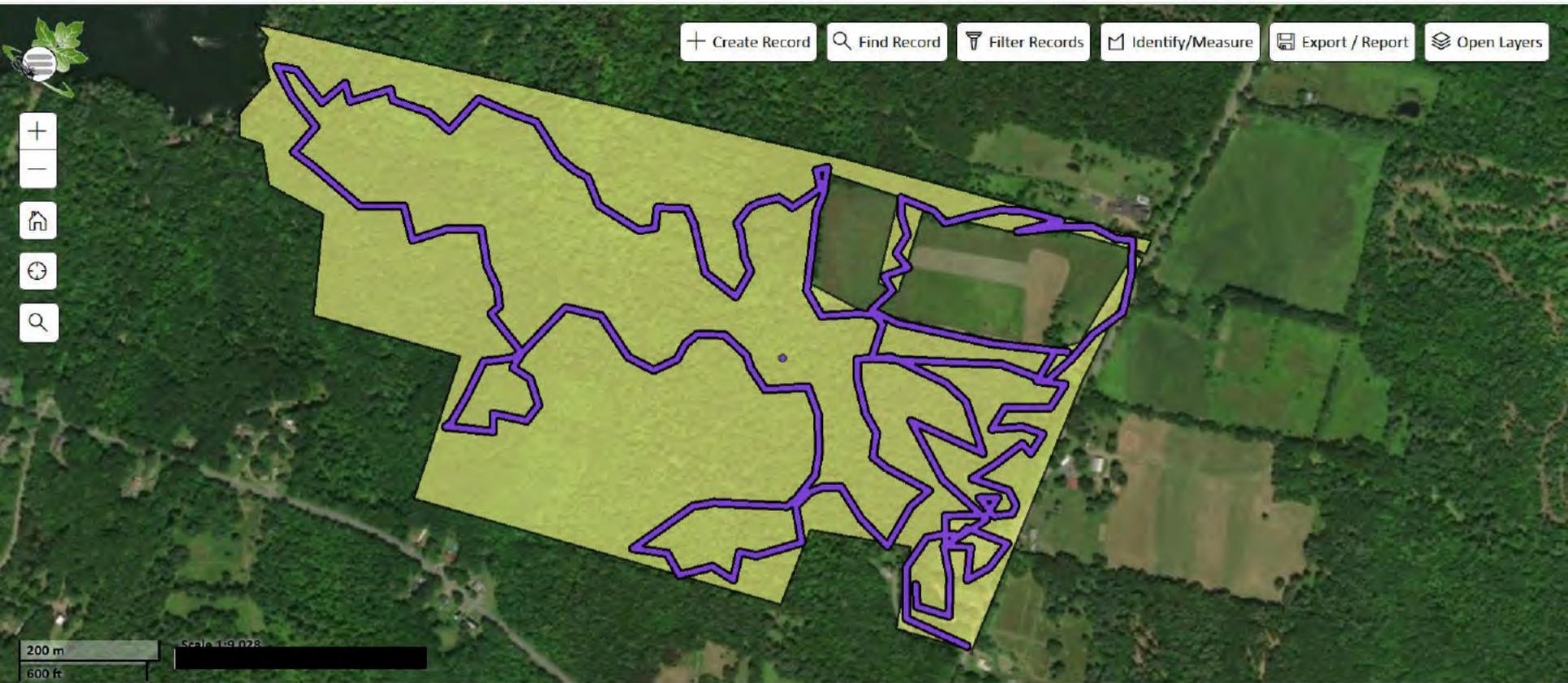
Accessed 04/08/2021
imapinvasives.natureserve.org
© 2021 NatureServe

Property, [REDACTED], Maine

Survey conducted on 7/6/2017
Surveyed Acres in Yellow
Survey Route (track) in purple



iMapInvasives
Sharing information for strategic management



Map 3 – All infestations

Accessed 04/08/2021

imapinvasives.natureserve.org

© 2021 NatureServe

Property, ██████████, Maine

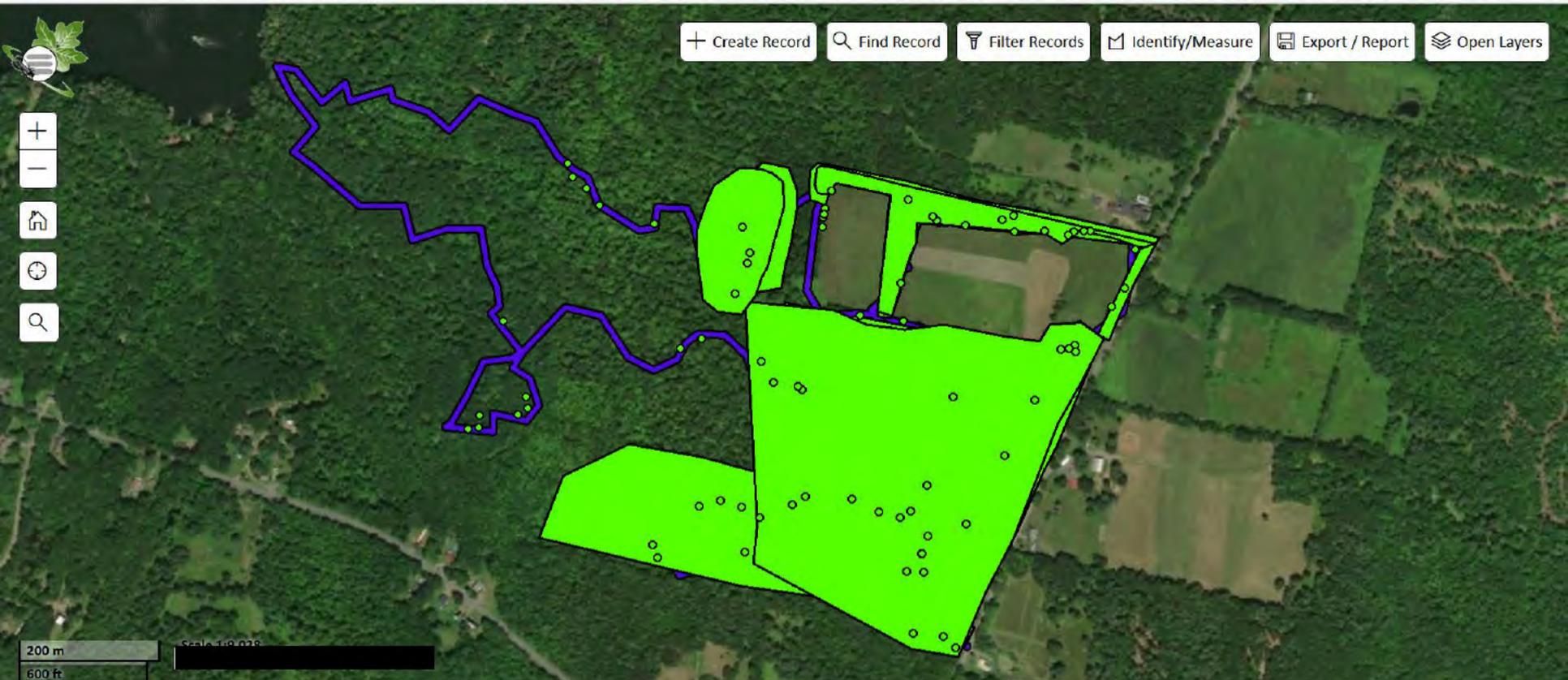
Survey conducted on 7/6/2017; survey route in purple.

Approximate areas of infestation shown by green present species locations including points and shapes.



iMapInvasives

Sharing information for strategic management



Map 4 – Asiatic bittersweet

Accessed 04/08/2021

imapinvasives.natureserve.org

© 2021 NatureServe

Property, , Maine

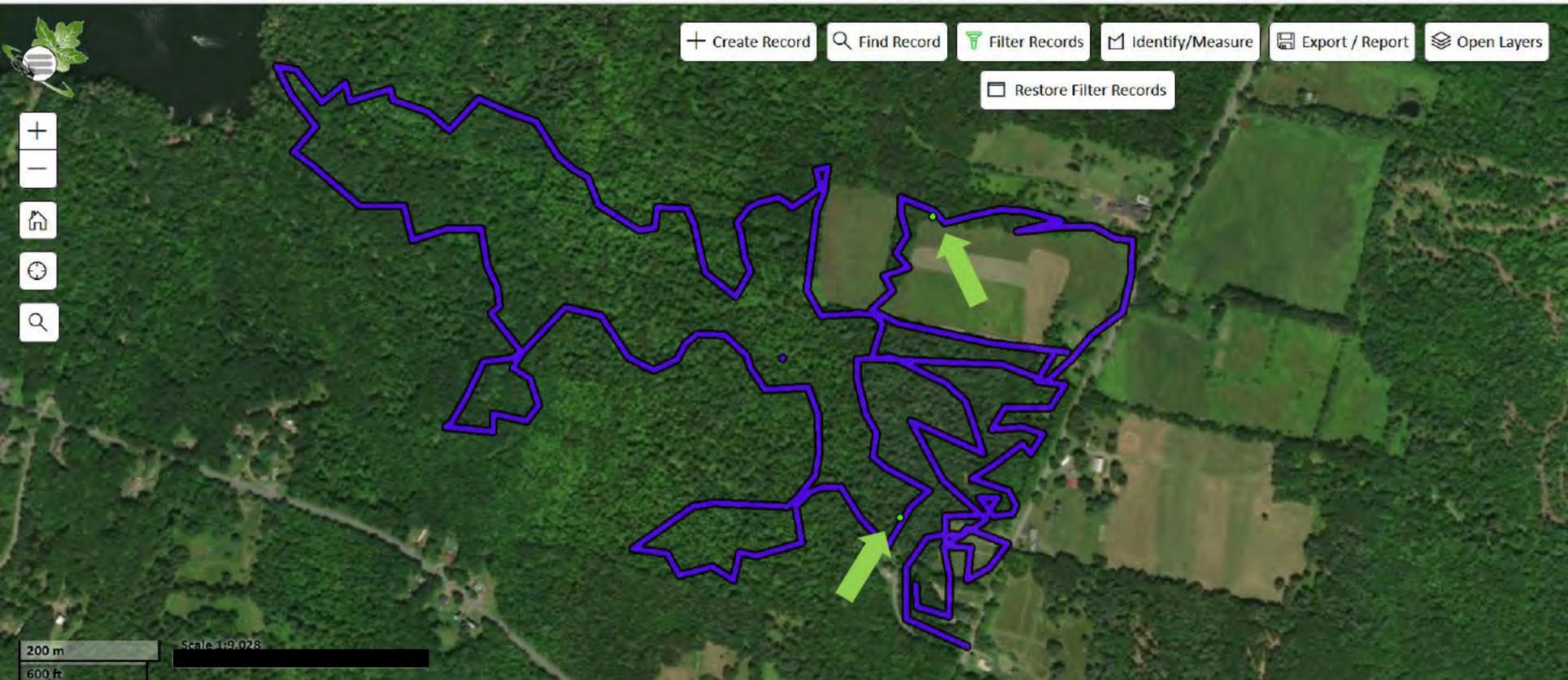
Survey conducted on 7/6/2017; survey route in purple.

Approximate areas of infestation shown by green present species points.



iMapInvasives

Sharing information for strategic management



Map 5 – Burning Bush

Accessed 04/08/2021

imapinvasives.natureserve.org

© 2021 NatureServe

Property, , Maine

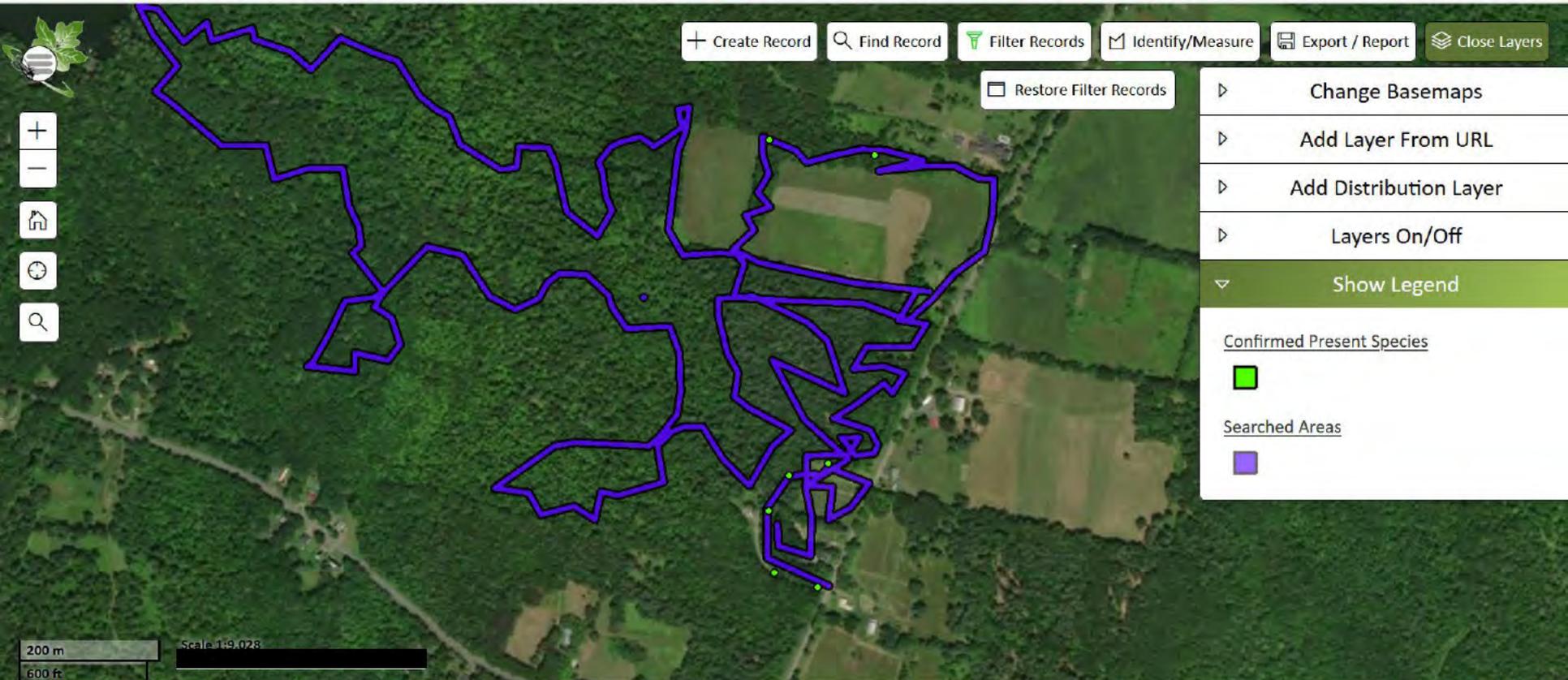
Survey conducted on 7/6/2017; survey route in purple.

Approximate areas of infestation shown by green present species points.



iMapInvasives

Sharing information for strategic management



Map 6 – Common buckthorn

Accessed 04/08/2021

imapinvasives.natureserve.org

© 2021 NatureServe

Property, , Maine

Survey conducted on 7/6/2017; survey route in purple.

Approximate areas of infestation shown by green present species locations including points and shapes.



iMapInvasives

Sharing information for strategic management



Note, map has been cropped and zoomed from original scale

200 m

600 ft

Scale 1:9,028

Map 7 – February daphne

Accessed 04/08/2021

imapinvasives.natureserve.org

© 2021 NatureServe

Property, , Maine

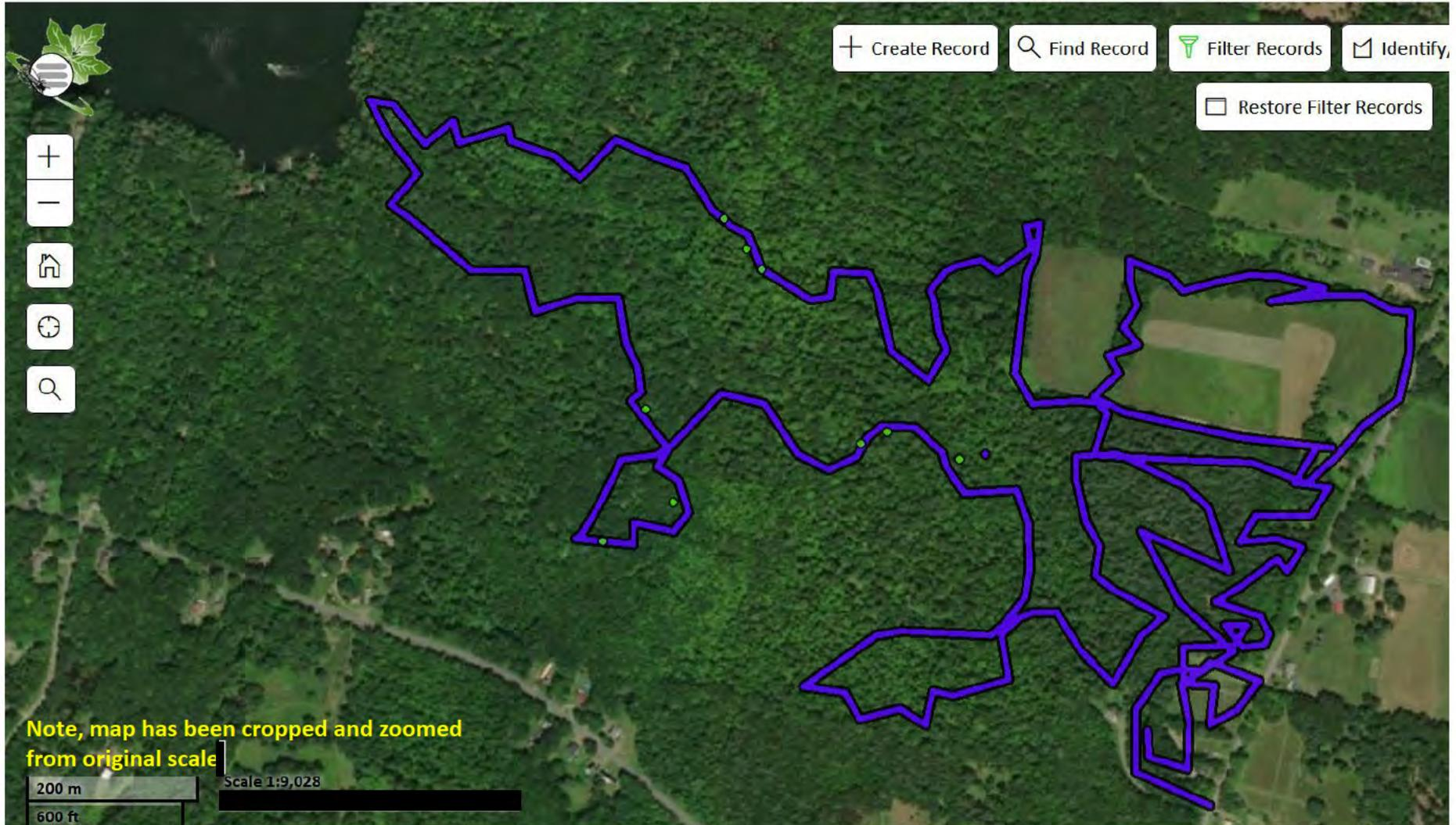
Survey conducted on 7/6/2017; survey route in purple.

Approximate areas of infestation shown by green present species points.



iMapInvasives

Sharing information for strategic management



Note, map has been cropped and zoomed from original scale

200 m

Scale 1:9,028

600 ft

Map 8 – Japanese barberry

Accessed 04/08/2021

imapinvasives.natureserve.org

© 2021 NatureServe

Property, , Maine

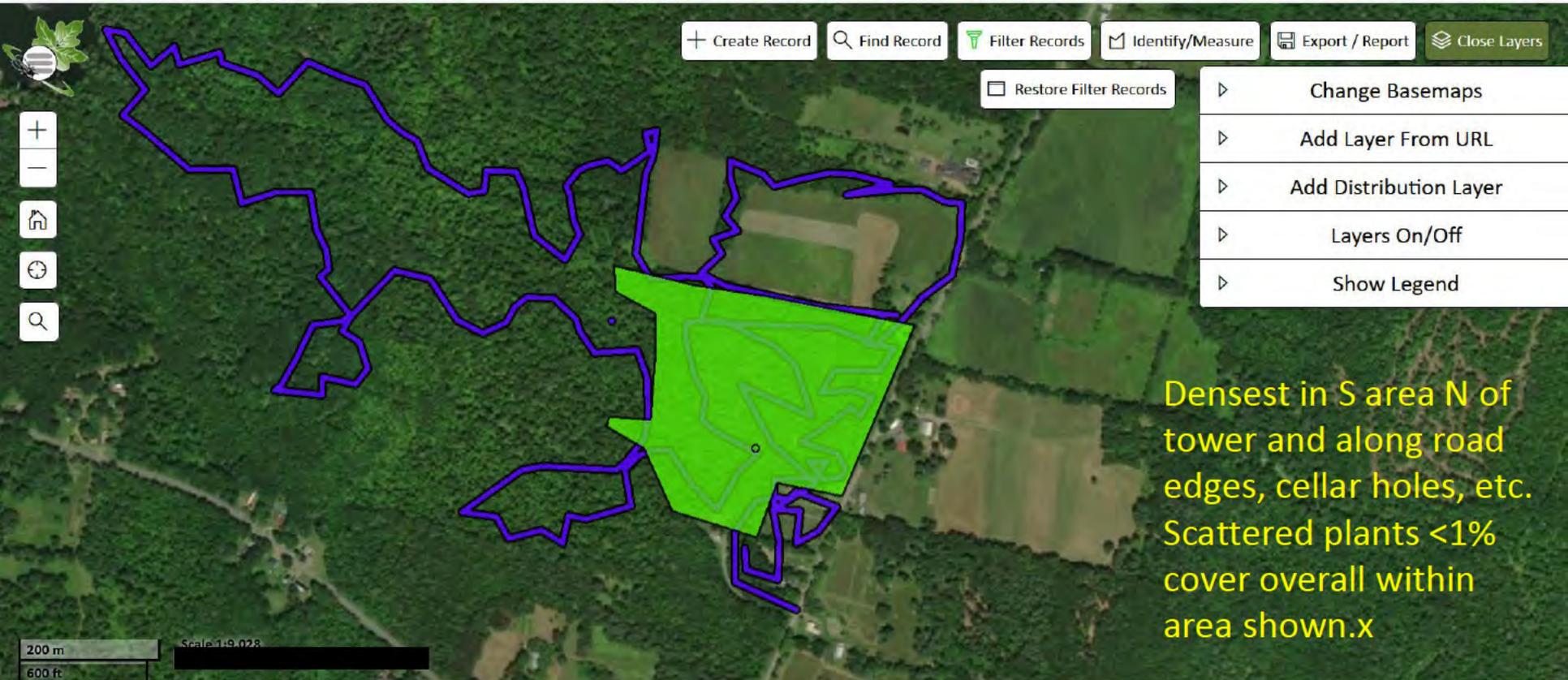
Survey conducted on 7/6/2017; survey route in purple.

Approximate areas of infestation shown by green present species shape.



iMapInvasives

Sharing information for strategic management



Map 9 – Multiflora rose

Accessed 04/08/2021

imapinvasives.natureserve.org

© 2021 NatureServe

Property, , Maine

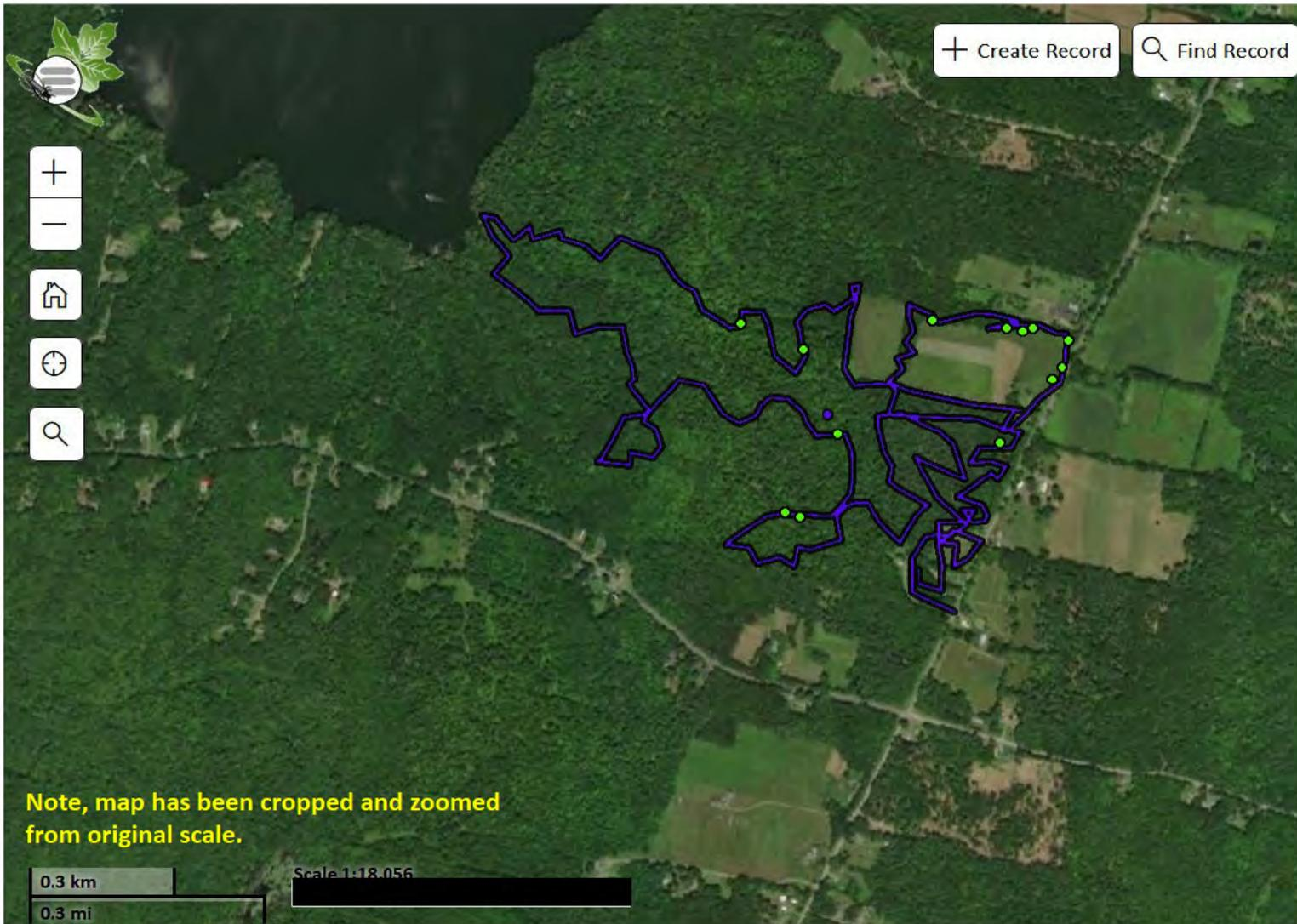
Survey conducted on 7/6/2017; survey route in purple.

Approximate areas of infestation shown by green present species points.



iMapInvasives

Sharing information for strategic management



Map 10 – Shrubby honeysuckle

Accessed 04/08/2021

imapinvasives.natureserve.org

© 2021 NatureServe

Property, ██████████, Maine

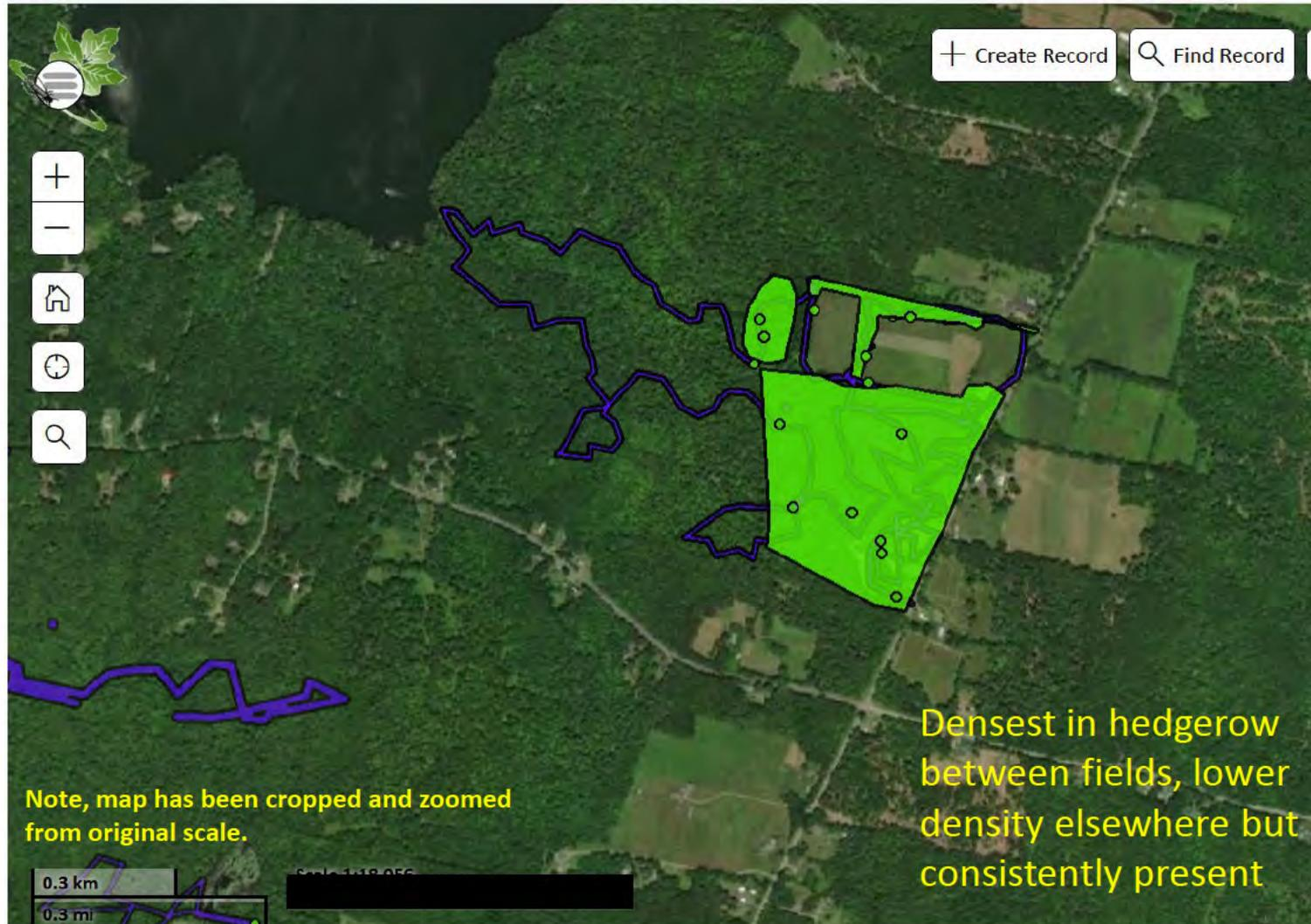
Survey conducted on 7/6/2017; survey route in purple.

Approximate areas of infestation shown by green present species locations including points and shapes.



iMapInvasives

Sharing information for strategic management



Densest in hedgerow between fields, lower density elsewhere but consistently present

Map 11 – Other species 1 plant ea.

Accessed 04/08/2021

imapinvasives.natureserve.org

© 2021 NatureServe

██████ Property, ██████, Maine

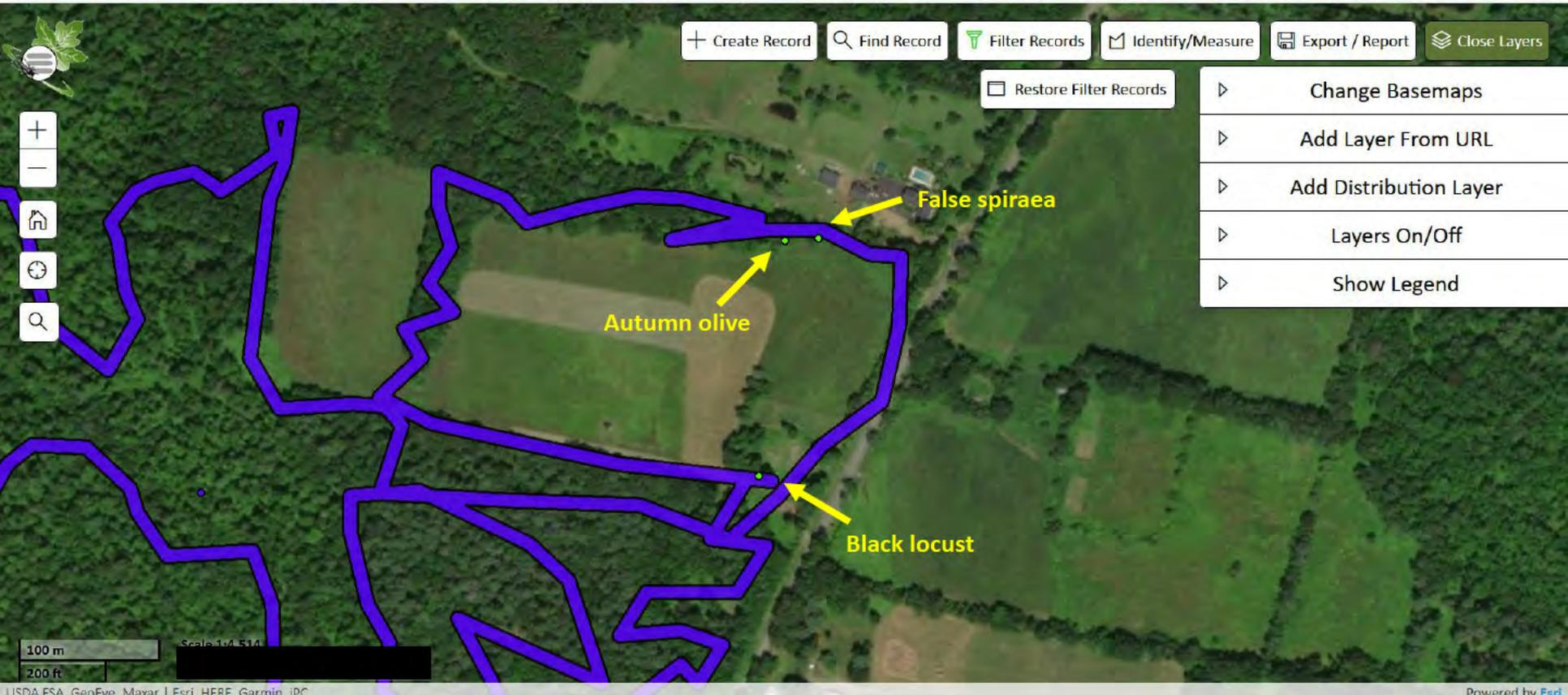
Survey conducted on 7/6/2017; survey route in purple.

Approximate areas of infestation shown by green present species points.



iMapInvasives

Sharing information for strategic management



100 m
200 ft

Scale 1:4,514