# Note from State of Maine Municipal Planning Assistance Program Staff

The following are the proposed amendments to the Fayette Comprehensive Plan. The state is conducting a review of the amendment and not a review of the entire plan. Per Chapter 208 the state only reviews the amended sections of the comprehensive plan. Public comments are best when they are focused on the sections that have been amended. Public comments are due 5/6/2024. State review of amendments does not reset the twelve-year consistency finding of the plan's original consistency finding of 6/7/2022.

Fayette has identified the proposed amended sections as follows:

Page numbers used are the page number of the PDF (1-147). This differs from the page numbers on the bottom of most pages.

Future Land Use Plan:

- 1.) Red font on pages 125 128.
- 2.) The new proposed Future Land Use Map is located on page 146.
  - The old Future Land Use map is located on page 145 and is for information only. This will be removed and not be included in the version for adoption.
  - The new proposed inset map located on page 147 is for information only and will not be included in the version for adoption.

## Fayette Joint Land Use Committee Composition and Job Description

# Approved by Select Board 9/19/23, Amended on 2/6/24

As recommended in the 2023 Comprehensive Plan, the Fayette Joint Land Use Committee is hereby constituted with members of the Planning Board and Comprehensive Plan Committee. Its responsibility is to:

- (1) Thoroughly review Fayette's current land use regulations for adequacy and appropriateness to align with the 2023 Comprehensive Plan, state statutes and common sense.
- (2) Review the 2023 Comprehensive Plan for any needed revisions.
- (3) Seek public input on recommendations no later than March 2024.
- (4) Propose a package of new and/or revised land use ordinances, along with any recommended amendments to the 2023 Comprehensive Plan, for a vote at the June 2024 town meeting (by secret ballot or on the floor).

The schedule will be aggressive to complete this task in time for the June town meeting, requiring an estimated 2 meetings/month with preparation in-between. Jess Leighton will provide staff support for the committee, with the members sharing tasks. The committee may engage other community members in working groups to accomplish its task, and may request targeted assistance from KVCOG, MMA or other professional resources with permission of the town manager.

# **Members**

Planning Board:

Mary Ann Hayes, Chair

Phil Colbath (replaced by Belinda Bothwick 12/12/23)

Joe Longtin

**CP Committee:** 

Lacy Badeau, Selectboard liaison

Joe Stevenson Andy Lilienthal

PB and CP Committee: Roy Krout

Marked up with proposed amendments to Land Use Plan to be considered at June 13, 2024 Town Meeting and submitted for State Consistency Review

# Town of Fayette

# 2022 Comprehensive Plan

Prepared by Kennebec Valley Council of Governments



The Town of Fayette and the Comprehensive Plan Committee have dedicated Fayette's 2022 Comprehensive Plan to:

# Ronald "Ron" Giard (1949-2021)

Ron brought the kindness of a gentleman to everything he did. He loved the Town of Fayette and could always be relied upon to say yes when asked to help or volunteer. Ron was a Past-President of the Echo Lake Association and a Trustee of the Kennebec Land Trust. Ron was also a valued member of Fayette's 1997 Comprehensive Plan Committee.

# Forward from the Chair of the Fayette Comprehensive Plan Committee:

"Looking to the future, we the citizens of Fayette, Maine shall continue to protect its scenic, recreational and natural resources in keeping with the unique character of our town. We hope to preserve and improve upon the rural qualities we value while building for opportunities enabling our community to live and work across the lifespan. Our focus would lend direction for plans that are environmentally sound and growth that is sustainable, ensuring good stewardship of our history and culture."

It is my pleasure to share with you the development of the new Fayette Comprehensive Plan. The residents of Fayette voted at the 2018 Town Meeting to make funds available to outsource the project. After the Select Board reviewed proposals from various consulting firms, the contract was awarded to Kennebec Valley Council of Governments (KVCOG). The Select Board recruited a very diverse group of volunteer residents to be members of the Comprehensive Plan Committee (CPC), which began their monthly meetings in April of 2019.

A comprehensive plan is an official, public document adopted by local government as a guide to decisions regarding the future development of the town. The Plan is not an ordinance, it is more of a document that delves into the town's past, present and desired future. It is necessary to review and revise periodically to ensure that it continues to reflect the condition and wants and needs of the community. The State of Maine requires that all towns and cities have a comprehensive plan and update every 12 years.

The CPC in Fayette consisted of 14 dedicated members of the community and one principal planner from KVCOG. Much of what the State requires in a plan are standardized elements across Maine. The challenge was to include varied perspectives and recommendations that are specific to our community. Our committee was tasked not only to oversee the progress of our planner and KVCOG's scope of work, but to contribute historical data, ideas and information that accurately represents the unique character of our town. We met monthly and discussed the issue papers, identifying additional local issues, policies, goals and develop strategies to achieve and complete the project with the collective thoughts and input from our community.

Public participation is vital to any successful comprehensive plan. Local public opinion and recommendations were most welcome and encouraged. We included the residents of Fayette in this project by initiating a public opinion survey via the Town's website and hard copies in various locations throughout the town. The survey had 16 questions pertaining the strengths and weaknesses in numerous areas, such as, Land Use Development, Agriculture and

Forestry, Recreation and Transportation, Natural and Water Resources, Housing and Population to name a few. The completed surveys were compiled, and results distributed on the Town's website and at a public "Vision Meeting" where we engaged with our friends and neighbors, listened to their views and answered any questions. KVCOG's objective is to write usable plans that are concise, readable and user-friendly. Our collaborative work was rewarding and informative. The Fayette Comprehensive Planning Committee is proud to submit this plan to the State for approval.

In closing, I would like to thank the members of the CPC for their enthusiasm and perseverance in bringing this guide of future goals and aspirations to the Town of Fayette. Your time and effort, patience and vision were a show of how volunteers in a community can come together and collaborate on the important issues of our future. We all walked away having more knowledge of our town and renewed respect for our history as proud citizens of Fayette

Respectfully Submitted, Kirstie Ludwig

The members of Fayette's Comprehensive Plan Committee:

Kirstie Ludwig (Chair), Roy Krout, Joe Stevenson, Dick Darling, Ron Giard, Andy Lilienthal, Ray Braithwood, Pat Stanton, Belinda Bothwick, Lacy Bedeau, Ron Hewett, Paula Thompson, Rosetta White, and Barbara Chisholm. Mark Robinson (Town Manager) and Brenda Medcoff (Code Enforcement Officer) participated and shared their expertise on numerous topics.

The staff at KVCOG guided us expertly and we pass along our gratitude to Nick Aschauer, Joel Greenwood, and Charles Tetelman for keeping this project on schedule.

# TABLE OF CONTENTS

Forward from the Chair of the Comprehensive Plan Committee (ii-iii)

Table of Contents (iv)

Part I: Introduction (1-2)

Part II: Community Assessment (3)

- 1. Historic Profile (4-9)
- 2. Demographic Profile (10-17)
- 3. Natural Resources (18-32)
- 4. Forest and Agriculture (33-38)
- 5. Recreation and Culture (39-44)
- 6. Existing Land Use (45-51)
- 7. Business and the Economy (52-68)
- 8. Local Housing Profile (69-78)
- 9. The Transportation System (79-85)
- 10. Essential Public Services (86-91)
- 11. Fiscal Capacity *(92-98)*

Part III: General Recommendations (99-127)

- 1. General Recommendations (99-115)
- 2. Future Land Use Plan (116-119)
- 3. Capital Investment Plan (122-127)
- 4. Regional Coordination (129-129)

# Appendices (130)

- Basic Planning Map
- Relief Map
- Soils Map
- Critical Natural Resources Map
- Water Resources Map
- Land Coverage Map
- Future Land Use Map

# **PART I: INTRODUCTION**

# THE PLANNING PROCESS

# **Fayette Comprehensive Plan Vision Statement:**

"Looking to the future, we the citizens of Fayette, Maine shall continue to protect its scenic, recreational and natural resources in keeping with the unique character of our town. We hope to preserve and improve upon the rural qualities we value while building for opportunities enabling our community to live and work across the lifespan. Our focus would lend direction for plans that are environmentally sound and growth that is sustainable, ensuring good stewardship of our history and culture."

# History of the Comprehensive Plan:

A comprehensive plan is a mechanism for managing the future of a community. Much like a business plan for a private business, the town's plan evaluates our assets and customer satisfaction levels, determines strategies to improve performance and profitability, and allocates resources. When it is a town doing the planning, our resources are the taxpayers' money, so even greater thought and effort must be put into spending wisely.

The Town of Fayette has recognized the need for a new comprehensive plan, as the last plan has become obsolete both in real terms and in the eyes of the State. The last plan was completed long enough ago that the great majority of the information within it is outdated and of little use now except for valuable historical information.

Maine enacted the Growth Management Act in 1988, specifying the format and goals for local comprehensive planning and was subsequently amended to require local comprehensive plans to undergo a new State review for consistency every 12 years, incorporating new data and findings into the planning process. Therefore the Town felt the need to take a fresh look, using the new State guidelines. This led to the 2018-2020 planning process.

Since the current plan is supposed to still technically guide the Town in its everyday activities, its age makes it of little use. Responsibility for the update was assigned to the newly created Comprehensive Plan Committee, with the instruction to involve all community members to the extent possible.

# **Planning Process:**

The key to a successful plan is not in the number of recommendations it can generate, but how well those recommendations can be put into action. This requires an implementation plan. Though assembled by the Comprehensive Plan Committee, the plan contains ideas and contributions from town staff, elected officials, committees, outside organizations, and

individuals. These constituents all have one thing in common: they are stakeholders in the future of Fayette, and thus in this plan. It is their duty to see that the recommendations of the plan are carried forward.

While the implementation of the plan is dispersed through several individuals and organizations, a mechanism to monitor progress and resolve impediments is necessary. This plan recommends an annual, two-stage process:

- 1. The Planning Board will dedicate one meeting a year to review of progress on implementation of the plan. This meeting may be timed to coordinate with the annual report by the Code Enforcement Officer on residential and commercial growth for the year. The Planning Board will maintain a checklist of action steps that have been accomplished, those in progress, and those due to be addressed. The board will note any obstacles to implementation and suggest new or revised action steps if necessary.
- 2. The checklist will be forwarded to the Town Manager, who will present it to the Town Select Board for review and direction. The review may be timed to correspond with the beginning of the annual budget process, so that any recommendations requiring a dedication of town funds or personnel may be integrated into the budget process. The chair of the Planning Board may attend this meeting to assist with interpretation of the recommendations or follow-up. The Select Board shall make a record of the actions taken to implement the plan.

This process should provide adequate oversight and feedback to ensure that this plan is not ignored or forgotten. The process should also tell us when the plan is nearing its completion and will require updating.

# **PART II: COMMUNITY ASESSMENT**

- 1: Historic and Archaeological Resources
- 2: Demographic Profile
- 3: Natural Resources
- 4: Forest and Agriculture
- 5: Recreation and Culture
- 6: Existing Land Use and Development
- 7: Business and the Economy
- 8: Local Housing Profile
- 9: Transportation
- 10: Public Services
- 11: Fiscal Capacity

\*\*\*Data in these chapters was the best available at the time of writing and should be used as such, new data may be available since the completion of the plan. \*\*\*



# 1. HISTORIC AND ARCHAEOLOGICAL RESOURCES

# A Brief History of Fayette:

The town of Fayette is largely identified by its location near Echo Lake and Parker and Lovejoy Ponds. It is also home to many smaller ponds. Fayette is bordered on the north by Chesterville, on the east by Readfield and Mount Vernon, on the south by Wayne, and on the west by Livermore Falls. Augusta, the state's capital, is just over 15 miles to the east and the biggest community in the region.

# **Early Settlement:**

Prior to the Revolutionary War, the great majority of Maine's population was found in the southwestern reaches of the state. Just 15 or so percent of Mainer's lived east of the Androscoggin River. The relationship with native tribes transformed into an allied relationship and the new settlers expanded into the eastern frontier. As a result, many residents of New Hampshire and Massachusetts moved to the area. Soldiers, farmers and mechanics came in particularly large numbers, incentivized by the government's offer of 150-acre tracts of land for 1 dollar. Prior to incorporation, Fayette, then known as Sterling Plantation, was home to 53 families and 166 residents in 1790. The effort to incorporate Fayette as a town began on December 20, 1794 with a petition made to the Massachusetts Senate which began as such:

"Your Petitioners (Inhabitants of a Plantation called Sterling in the County of Lincoln containing about seventy Families) humbly sheweth that we labour under many disadvantages in consequence of our unorganized State such as want of means for the education of our youth laying out and Repairing Roads etc. which can be removed only by Incorporation. We therefore pray your Hons to take our case into your wise consideration and Incorporate us into a town by the name of New Sterling."

On February 28, 1795 incorporation was approved and the first town meeting was held on April 13, 1795 in the house of Cyrus Baldwin in which the Act of Incorporation was read. During this inaugural meeting selectmen/assessors, a town clerk, a treasurer, and a constable were all elected. Funds were appropriated to highways, town charges, and schooling. By 1796 the number of families in Fayette had grown to more than seventy. By 1800 the population had reached 532, 804 in 1810, and broke 1,000 by 1830.

The mainstay of the early economy was agriculture, with the majority of residents making their living from this activity. Surprisingly, and contradictory to the ways of the region at the time, just a couple of mills were in operation. The principal agricultural interests were livestock, grain, potatoes, and orchards, specifically apples and pears.

By 1840 a significant uptick in manufacturing and trade began. A fulling mill, three tanneries, a gristmill, and four sawmills were all in operation. Fayette Corner emerged as the center of activity at this time, with several taverns and general stores. The post office was also here and served as a meeting place for residents on Saturdays when they went to pick up the mail.

During the second half of the 1800's, Fayette's population started to fall from its peak in 1850 and agriculture would again stand at the forefront of the economy. Of particular reputation were Fayette's cattle breeders, with the Underwood family breeding the oldest herd of Herefords in the country. By 1900, the population was 560, about the same as in 1800. Reasons ventured for this decline include the growth of cities, American westward expansion, and the town's lack of good access to a railroad. Without this it was too difficult to expand its industrial production and make a profit doing so.

Going into the 1900's, there were still sawmills operating in Fayette and agricultural production remained the backbone of the community. Owing to its location in a choice lake region, seasonal businesses emerged as a real driver in Fayette's economy. Echo Lodge and two well-known summer camps, Camp Vega and Camp Winnebago, for school children come into operation.

These historic patterns of settlement are still evident in the community and there has not been significant amounts of growth to change these patterns.

# **Prehistoric and Archeological Sites:**

Fayette, like most of Maine, had residents far before settlers with European roots migrated to the area from the settlements of the coast. Prehistoric archeological sites reveal information about these Native American inhabitants, who rarely left any records. The following four types of sites are significant in the state of Maine:

- Campsites
- Village locations
- Rock quarries and workshops
- Areas containing petroglyphs and rock carvings

The Maine Historic Preservation Commission (MHPC) has not identified any pre-historic sites in the Town of Fayette. Surveys, inventory studies, and analyses to determine the occurrence of pre-historic sites along lake shorelines have been identified as needs, especially along the shorelines of Echo Lake and other smaller ponds and along the western border of town where glacial outwash/eolian soils exist. Given the reach of the natives and the large

nature of Maine, it is highly likely that sites exist. Some of these potential sites are unknowingly protected due to the set-back requirements imposed by the Town's Shoreland Zoning Ordinance. Due to the changing landscape of the waterbodies' shoreline, sites may be under water. It is recommended that the Town place into its ordinances a demand that any proposed development in close proximity to a probable archeological site be reviewed by the Maine Historic Preservation Commission.

# **Historic Archeological Sites:**

Historic archeological sites statewide often include early houses foundations and cellar holes, foundations for various farm buildings, mills, boat yards and wharves, and forts. Since transportation, and then power generation, were largely provided by the State's many waterways, they are often the location for these historic sites. No historic archaeological sites have been documented in the Town. No professional survey of the Town has ever been conducted, however, and one should be carried out with a focus on the potential identification of resources attributable to Fayette's industrial, residential, and agricultural past, particularly those associated with the early settlers of the 18<sup>th</sup> and 19<sup>th</sup> centuries.

# **Listed Historic Buildings and Structures:**

Fayette does, however, have identified historic buildings. Formal identification and protection for historic structures is embodied in listing on the National Register of Historic Places. The National Register currently lists three properties in Fayette:

Kent Burying Ground: Fayette Corners Road

<u>Joseph H. Underwood House</u>: 1957 Main Street, surveyed in 2003, and built between 1815 and 1820, this single family, Greek Revival home was inventoried in 2012.

Starling Grange #156: 2769 Main Street, surveyed in 2003, the Town owned grange is now the home of the Historical Society. The building was constructed between 1875 and 1880 and was the oldest continuously operating grange hall specifically built for that purpose. There is some controversy as to the correct spelling; Fayette was known as the Sterling Plantation and it was later corrupted in the 1790 census report.

# **Buildings Eligible for Historic Register Listing:**

Main Street Barn. 1820-1825.

Main Street School. 1835-1840.

## **Local Historic Sites and Places:**

Other structures in Town are known to exhibit historic qualities, but for a variety of reasons, are not listed on the National Register. Buildings and infrastructure such as these must be considered as part of Fayette's architectural heritage.

<u>The Mills of Fayette</u>: The mills are gone and only the sites remain; remnants of Dunn Edge Tool Co. can be found on Fayette Mills Stream, Jackman Mills between David and Tilton Ponds, Brown and Berry Box Mill at the outlet of Schoolhouse Pond, and Richmond Mills at the outlet of Hales Pond.

<u>North Fayette Community Church</u>: It was built in 1832. With the exception of some modern conveniences it remains as originally built. This building has a capacity of 120 and religious services are held every Sunday.

<u>The Fayette Baptist Church</u>: It was built in 1835 to replace an earlier church. It is of federal style architecture and is being restored to its original style. Religious services are held every Sunday and the church has a capacity of 200 people.

# **Condition of Historic Resources**

The majority of historic structures in Fayette are generally known to be in good enough condition so as not be of concern presently, although effort should be made to check on their condition on a semi-regular basis going forward.

Specifically, **Starling Grange** suffered deferred maintenance by the Town for several decades until a group of Fayette volunteers took interest in 2015. The Friends of Starling Hall (FOSH) was formed, and they have made significant strides in renovating this historic hall. The renovations have saved this hall from further deterioration. These have included moving the Hall on-site to new foundation, substantial structural steel supports, installing a new well, electrical system and furnace and a rebuilt front entrance. With additional investments by the Town, grants, and private donations the Town and FOSH intend to return this historic hall to its full use as Fayette's Community Center.

Also, Main Street School (built from 1835-1840) has been the home of the Fayette Library since the 1970's. It has suffered from deferred maintenance but through the efforts of the current Library Board of Trustees the Underwood Library has seen considerable improvements and renovations. The Board has successfully pursued grants and donations which they have utilized to make significant structural repairs, improved ADA accessibility and use, revitalized the interior and exterior and added modern shelving and fixtures.

### **Current Protections**

The towns Land Use Ordinance and subdivision regulations require applicants proposing development in areas that may contain historic or archaeological resources to create a protection plan to preserve them

Other than these simple performance standards the town currently doesn't have any specific incentives or regulations that help to protect the historic areas and buildings but would possibly consider a local historic preservation ordinance which would allow Fayette to designate and protect historic resources such as historic districts, buildings, sites, monuments and archaeological sites from demolition, destruction, incompatible new construction or insensitive rehabilitation.

Considering this would help maintain a sense of community pride in its heritage and history, protecting investments of owners and residents of historic properties, positively impacting the local economy through tourism and enhancing business recruitment potential.

Generally speaking, the potential ordinance, requires a property owner to request to make changes – usually exterior – to their designated historic home, and the Planning Board or other designated committee would decide on this request. If it is determined that the proposed action is not compatible with the historic structure, the town would work with the property owner to find a solution that complies with the preservation ordinance and the property owner can then move forward with their project. A local historic preservation ordinance is not intended to prevent changes to a historic property from occurring; it should be used as a tool to help guide changes to a historic property in a way that is sensitive to the history and historic fabric of the building and the community.

# Threats to Significant Historic Resources

There are no direct immediate threats to the historic resources in Fayette but that does not mean that there is nothing to plan for. One of the most significant threats to the preservation of historic resources is public awareness of the resources themselves. It is becoming increasingly difficult to maintain a connection to the land and places sustained over generations the way many long time Fayette residents enjoy. Without fostering a connection to Fayette's past for both newer residents and for younger residents, historic resources are threatened to be lost, and historic properties and buildings may be developed in such a way as to diminish their historic value.

It should also be noted that the location of new development may also pose a threat to historic resources. The areas at the shorelines of Echo Lake are sensitive for prehistoric archaeological

resources and have some of the listed buildings in town. Much of this area is also targeted as a growth area.

# Private Ownership:

Several of the historic buildings in Fayette are now private homes, therefore the primary threat to most of these buildings is the desire of their owners, present and future, to alter them in ways that destroy their architectural integrity. The buildings' survival in their present form is likely to depend largely upon the willingness of the individual owners to conserve the historic heritage of which their homes are an irreplaceable part.

As mentioned above, the recognized standard for historic or archaeological resources is listing on the National Register of Historic Places. One benefit of National Register listing is that certain buildings may qualify for a 20% investment tax credit. To qualify the building must be income producing, depreciable and a "certified" historic structure. Structures on the National Register are also given a limited amount of protection from alterations or demolition where federal funding is utilized.

### Cemeteries:

Cemeteries are also important areas linking present day Fayette to its storied past. The Town has an obligation to protect and maintain some cemeteries, while others are private or family cemeteries. The following is a listing of known cemeteries in Fayette:

- Berry Family Cemetery
- Fayette Corner Cemetery
- Fayette Mills Cemetery
- Fellows Cemetery
- Kent Cemetery
- North Fayette Cemetery
- Old Fayette Mills Cemetery
- Old North Fayette Cemetery

# 2. DEMOGRAPHIC PROFILE

Demographics, or statistics of a particular place, like Fayette, are incredibly valuable and greatly affect how and why decisions are made. Demographic data can affect and impact nearly every decision made on the municipal level. For example, how much taxes a town needs to generate is impacted by factors like senior citizen services provided, the size of the school system, waste management services provided to the residents, and how many recreational amenities are to be provided. The amount of services the town needs to provide for senior citizens can be assumed using demographic data, just as the total school system size will be affected by total family households in the area.

# **Historical Population Trends:**

Table 1: Population Change in Fayette: 1890 to 2017

| Year            | Population         |        | Year | Population |
|-----------------|--------------------|--------|------|------------|
| 1890            | 649                |        | 1960 | 328        |
| 1900            | 560                |        | 1970 | 447        |
| 1910            | 533                |        | 1980 | 812        |
| 1920            | 523                |        | 1990 | 855        |
| 1930            | 396                |        | 2000 | 1,040      |
| 1940            | 438                |        | 2010 | 1,140      |
| 1950            | 397                |        | 2017 | 1,044      |
| Source: America | n Community Survey | (2017) |      | •          |

Fayette's Historical Population 1,200 1,000 

Figure 1: Population Change in Fayette: 1890 to 2017

Source: American Community Survey (2017)

The population data used to generate the above table and figure were provided by the US Census and the American Community Survey. The Census and the ACS measure more than simply population. Other elements of the census are used in subsequent sections on housing and the local economy. Table 2 reports a breakdown of population characteristics over the past three Census reports and 2017's ACS data.

The historical population trends have real planning implications for our community. For instance, population illustrates that both the average age of the residents and the total number of households are increasing. The number of single-person households is also increasing at a healthy rate. Other than in urban areas or college towns, single person households tend to be elderly households. That is the case in Fayette as approximately one-third of Fayette's single person households are elderly households. Elderly households can have unique requirements and demand a whole different set of public services than younger residents. It also highlights the fact that while the 2017 population is roughly equivalent to 2000's population, there are more households, demonstrating the shrinking average household size. Since 1990, Fayette went from 2.78 persons per household to 2.45 and the number of single-person households increased by nearly 50%. This is a national trend, reflecting social changes like smaller families, lower birth rates, and elderly and independent living. This decrease in household size has real implications in Fayette: more houses will be needed to meet the needs of the smaller household size.

These figures gain importance when we project the population and housing demand for the future. If the average household size continues to decrease, Fayette will need to build more houses to accommodate the demand.

Table 2: Population and Household Characteristics: 1980-2010

| General Population Characteristics        | 1990 | 2000  | 2010  | 2017  |
|---|------|-------|-------|-------|
| Total Population                          | 855  | 1,040 | 1,140 | 1,044 |
| Male Population                           | 444  | 523   | 560   | 534   |
| Female Population                         | 411  | 517   | 580   | 510   |
| Median Age                                | 36.6 | 40.5  | 48    | 51.1  |
| Total Households                          | 308  | 417   | 491   | 426   |
| Family Households                         | 240  | 297   | 330   | 345   |
| Married Couple Family Households          | 212  | 258   | 281   | 302   |
| Nonfamily Households                      | 68   | 120   | 161   | 81    |
| Nonfamily Households Living Alone         | 45   | 88    | 123   | 61    |
| Single-Person Household 65 years +        | 21   | 26    | 44    | 23    |
| Average Household Size                    | 2.78 | 2.49  | 2.32  | 2.45  |
| Source: 1990, 2000, 2010 Census, 2017 ACS | 5    |       |       |       |

# **Components of Population Change:**

Between 2001 and 2017, the town's population saw an increase through 2010 and then decreased back to its 2000 level for a flat overall population change. Population change in a community is a result of both natural change and migration. Natural change is the difference between deaths and births in the community over a period of time. Migration accounts for people moving in and moving out. Net migration is population change not explained by births and deaths. Between 2000 and 2017 the natural change in Fayette accounted for a

decrease in 10 persons, based on Maine's Department of Health and Human Services reports of vital statistics. That means that net migration accounted for just a handful of persons.

Negative natural population change is alarming by itself. However, when negative natural population change is combined with slow net migration, then population loss becomes a real problem. As said, the natural change in Fayette from 2001 to 2017 was a decrease in 10 persons. However, when looking at Figure 2, it becomes clear that from 2010 and on, the death rate has begun to really outpace the birth rate. In fact, from 2010 to 2017, the natural population change in Fayette was a decrease in 35 persons.

Natural Population Change 2001-2017

18
16
14
12
10
8
6
4
2
0
20012002200320042005200620072008200920102011201220132014201520162017

■ Births ■ Deaths

Figure 2: Natural Population Change in Fayette

Source: Maine DHHS

Will the ratio of natural change and net migration continue? Considering the aging of the population, a trend toward smaller families, and increasing housing values, it seems that deaths will continue to outpace births, resulting in a continuing decline in natural change.

Availability of land, ease of access to Augusta, access to water and other outdoor recreation, and other factors will continue to make Fayette an attractive place to live. In other words, Fayette could attract population growth. We cannot impact the rate of natural change with town policy; we can, however, affect the rate of migration – managing land use, economic development, and public service policies.

The table below shows age trends – which age groups are gaining, which are losing. Since the overall population increased by 22.1 percent, any age group gaining more than 22.1 percent is increasing; those gaining less are shrinking.

Table 3: Age Trends 1990 to 2017

|                    | 1990 | 2000  | 2010  | 2017  | % Change 1990-<br>2017 |
|--------------------|------|-------|-------|-------|------------------------|
| Population         | 855  | 1,040 | 1,140 | 1,044 | 22.1%                  |
| Median Age         | 36.6 | 40.5  | 48    | 51.1  | 39.6%                  |
| Under 5 years old  | 41   | 58    | 47    | 32    | -22.0%                 |
| 5 - 17 years old   | 174  | 196   | 161   | 129   | -25.9%                 |
| 18 years and older | 640  | 786   | 932   | 883   | 38.0%                  |
| 18 - 24 years old  | 64   | 51    | 55    | 72    | 12.5%                  |
| 25 - 44 years old  | 293  | 310   | 241   | 169   | -42.3%                 |
| 45 - 54 years old  | 117  | 193   | 253   | 225   | 92.3%                  |
| 55 - 59 years old  | 37   | 67    | 112   | 125   | 237.8%                 |
| 60 - 64 years old  | 41   | 50    | 98    | 93    | 126.8%                 |
| 65 years and older | 88   | 115   | 173   | 199   | 126.1%                 |

Source:1990, 2000, 2010 Census, American Community Survey (2017)

Some important population changes and trends:

- The median age increase is significant. This aging trend is statewide, and Maine is the oldest state in the nation. It will take a statewide effort to slow this trend.
- The number of children (under 18 years old) has decreased by roughly a quarter. This has already led to lower school enrollments.
- The "family-age adults" age bracket (18 to 44) age category is decreasing. Without those adults of child-bearing age, the population of children will continue to decline.

- The "mature adult" age bracket (45 to 64) has more than doubled since 1990. This is a clear indication that the baby boom are no longer babies. The post-war glut of children are now entering their 60's. As this group was the one that put enormous strain on the school system in the 60's and 70's, and on the housing market in the 80's and 90's, they are about to put the same strain on senior housing and health care services.
- The 65 and older age has also more than doubled since 1990. The real impact will begin in this coming decade as more and more seniors compete for services that suit their needs like housing and medical services. This will have serious short-term implications for housing, health care, transportation, recreation, and other services.

# **Seasonal Population:**

Due to its location in the central Maine lakes region, seasonal residences have always been a makeup of the town. According to the 2000 Census, of the 690 total housing units in town, 254 were for season, recreational, or occasional use. In other words, 36.8% of all housing units in Fayette were vacation homes or camps. In 2010, 284 housing units were listed as seasonal, recreational, or occasional use homes.

Total homes in Fayette also saw an increase as there were 813 total housing units according to the 2010 Census. Of all housing units, vacation homes made up 34.9% in 2010, fairly similar to 2000's 36.8%. The 2017 ACS estimates that of the 781 total housing units, 282 are used for vacation purposes, or 36.1%. This is right in line with the share for both 2000 and 2010. Assumptions can be made using these numbers to accommodate for seasonal population fluctuations. If we were to assume during the height of the summer that 75% of all vacation homes were occupied with an average family size of 3 persons, then Fayette would experience a seasonal population bump of 634 persons, a greater than 50% town population increase.

Say, however, we assume that peak vacation season draws 90% occupancy of the town's camps and that the average size of the vacationing families is still three. Fayette would experience a population bump of 761 people. Additionally, Echo Lake's private summer camps, Winnebago and Vega, attract hundreds of campers and staff each summer to Fayette. All told, Fayette potentially experiences a doubling of its population in the height of the summer. This seasonal bump, while expected and easily planned for, still has a drastic effect on the makeup of town.

# **Regional Perspective:**

Fayette has, historically, developed in much the same pattern as the rest of rural Kennebec County. Most of the towns of the region were agriculturally dependent in the 1800's and experienced a decline as westward expansion and urbanization took hold during the late-19<sup>th</sup>-early 20<sup>th</sup> centuries. Just as the region experienced its greatest growth during the 70's and 80's, Fayette saw its greatest population boom from the 60's through the 80's as seen in Figure 1.

Between 1960 and 1980, Fayette's population grew from 328 to 812 persons, or 147.6%. Similarly, Vienna, to the north of Fayette, saw a 183.8% population growth during the same time period as their population exploded from 160 to 454. Neighboring Mount Vernon, Chesterville, and Readfield also saw significant growth during this same period. Mount Vernon's 71.3% increase from 596 to 1,021 and Chesterville's 72.1% growth from 505 to 869 was just eclipsed by Readfield's 88.8% growth from 1,029 to 1,943. No regional town saw population loss during this twenty-year period. Both Augusta (0.6% growth) and Livermore Falls (6.9% growth) had the weakest growth, regionally speaking.

Conversely, the period following the 1960 to 1980 boom saw slowing growth in Fayette. From 1990 to 2010, Fayette grew 33.3% from 812 to 1,140. It was eclipsed, again, by Vienna which saw 36.7% growth from 417 to 570. It was also outpaced by Chesterville, which experienced 33.6% growth, from 1,012 persons in 1990 to 1,352 persons in 2010. Regionally speaking, most towns saw growth rates during this period in the 20 to 30 percent range. However, both Augusta and Livermore falls saw significant population loss. Livermore Falls' population shrunk from 3,455 persons in 1990 to 3,187 persons in 2010, or -7.8%. Augusta, meanwhile, suffered double-digit population loss of -10.3% as it dropped from 21,325 persons in 1990 to 19,136 persons in 2010.

# **Population Projections and Impacts:**

How much, if at all, can Fayette be expected to grow in the future? Population projections provide the short and easy answer. These are mathematical extrapolations of past population growth and factors such as age distribution and household size.

Maine's Office of the State Economist frequently publishes population projections. The Office projects that Fayette's population will be 1,148 in the year 2036. This is approximately 1% growth from the Office's observed population of 1,137 persons in 2011. While 1% growth may seem low, Fayette is in a better situation than its neighbors. Only Mount Vernon is expected to outpace Fayette's growth during the next twenty years. Most of the region is expected to see significant population loss through 2036.

The Kennebec Valley Council of Governments also computes population projections. KVCOG estimates that Fayette's population in 2030 will be between 1,320 and 1,286 persons, with a best projection of 1,300 persons. KVCOG uses past trends to make population projections.

It is worth noting that one projection, KVCOG's, indicates substantial growth, while the State believes that growth will be flat. It is impossible to predict the future and both projections rely on past trends and other factors. It is impossible to dictate exactly how Fayette is to grow in the future, but as a town, we can attempt to manage growth. Changes to allowable land use, new housing developments, the attraction of local businesses can all have an impact in the future of Fayette.

For example, housing development is an important tool to predict the future. It can also be used to shape the future. Local policies can affect the rate of housing growth through their influence on the cost of development or land use restrictions. Fayette could encourage large-scale housing developments with large, family-sized homes. The construction of these developments, in theory, would attract large families that value comfortable space with easy commutes to Augusta.

It is worth considering that both population growth and new housing developments increase the demand and use of public services. Furthermore, unless specifically designed for senior citizens, each new household must have one or more regional jobs to support it. Younger, larger households will generate school children, creating demand on the school system. Nearly all households require added waste management and road maintenance costs. All of these factors must be taken into account when projecting population growth.

While some towns can use municipal policies to impact population change, it requires a need and consensus to take strong action, which Fayette may or may not have. It is important, however, that the community pay attention to annual changes in housing development and other local and regional indicators to assess and plan for their future. The town should continue to monitor the rate of new construction and the type of homes that are being built and should continue to discuss the implications and address them through policy changes.

# 3. NATURAL RESOURCES

# **Community Overview:**

Fayette's lakes and ponds, rolling hills, distant views, open fields and forested areas combine to create a visual character that is appealing in its diversity. The resources that make up the natural setting of the town provide much of that visual diversity. People's actions on the land, development, and the use and transformation of the Town's natural resources can enhance Fayette's appeal -- and can also destroy it. This chapter profiles natural resources that significantly influence development decisions in Fayette. It addresses the relationship between natural resources, environmental preservation, and development.

The general topography provides the physical framework within which people live, affecting development decisions in various ways. People tend to settle and build structures and roads most frequently on lowlands, moderate hillsides and level ridges, while steep hills often remain forested, or at least less densely developed, such is the case in Fayette. Numerous hills and extensive ridgelines, scattered throughout town, characterize Fayette's topography. Several offer spectacular views of both Maine and New Hampshire's higher peaks. Many more provide expansive views of the town itself and of neighboring communities.

# **Critical Natural Resources:**

Critical natural areas are at the heart of natural resource protection. The state defines critical areas as those containing plant and animal life or geological and ecological features worthy of preservation in their natural condition or of significant scenic, scientific, or historical value. Maine's Beginning with Habitat (BwH) program is a collaborative program of federal, state, and local agencies and non-governmental organizations that uses a habitat-based approach to conserving wildlife and plant habitat on a landscape scale. The goal of the program is to maintain sufficient habitat to support all native plant and animal species currently breeding in Maine. BwH compiles habitat information from multiple sources, integrates it into one package, and makes it accessible to towns, land trusts, conservation organizations and others to use proactively. Each Maine town is provided with a collection of maps, accompanying information depicting and describing various habitats of statewide and national significance found in the town, and with tools to implement habitat conservation in local land use planning efforts. BwH is designed to help local decision makers create a vision for their community, to design a landscape, and to develop a plan that provides habitat for all species and balances future development with conservation.

High on the list of critical natural areas are locations of endangered species. The Maine Endangered Species Act authorizes the IFW to designate and protect Essential Habitat for Rare and Endangered Species.

# Rare and Endangered Species and Habitats:

Bald eagles (*Haliaeetus leucocephalus*) nest along the shore of Parker Pond, near Fellows Cove Road. These symbolic fliers were nearly eradicated in Maine but, thanks to conservation policy, have now rebounded and nest in great numbers. In the 1970's it is believed that there were less than 30 nesting pairs of bald eagles in Maine. In 2009 they were removed from the state Endangered Species list and Maine is now home to more than 700 nesting pairs. Bald eagles are also now not a State species of Special Concern. Bald eagles generally nest along bodies of water. Breeding habitat includes large trees, primarily old white pines, in close proximity to water where their food source is abundant and human disturbance is minimal. Bald eagles and their nests are protected by the U.S. Fish and Wildlife Service under the Bald and Golden Eagle Protection Act.

Scarlet bluet (*Enallagma pictum*) are known to occupy less than 20 sites in Maine. In Fayette, they are found in, and around, Tilton Pond. These small, fiery-red damselflies are typically found on ponds with lily pads and have a fairly scattered geographical reach in Maine. At least 90% of the scarlet bluet's global geographic range is within the Canadian Maritime Provinces and extreme southeastern Quebec. While the scarlet bluet is rare, it is potentially secure at its known Maine locations. Lack of knowledge is the



greatest threat assigned to the scarlet bluet. Specifically, the lack of a comprehensive survey effort to identify additional occurrences in Maine has attributed to this knowledge gap. General physical threats include disturbance to emergent aquatic vegetation from recreational activities such as docks, moorings, and boat traffic as well as residential shoreline modifications. This species is currently a State species of Special Concern.

# Inland Waterfowl and Wading Bird Habitat (IWWH):

Five criteria are used to rate IWWHs as high, moderate, or low value: (1) wetland type composition, (2) number of different wetland types, (3) size, (4) interspersion, and (5) percent of open water. Wetlands with a rating of "High" or "Moderate" are the only ones required to be protected under Shoreland Zoning and other State Laws. These are depicted on the

map and listed in Table 4: Significant Waterfowl and Wading Bird Habitat. Despite some of these features being rated a "low value" from a bird use perspective, these wetlands still provide important ecological functions and values and are likely still considered Wetlands of Special Significance by the Maine DEP.

Table 4: Waterfowl and Wading Bird Habitat

| Location  | MDIF&W# | Rating |
|---|---------|--------|
| Mosher Pond, around the Fayette and Chesterville border (51.7 acres)      | 201057  | Low    |
| Northern fringe of David Pond (12 acres)                                  | 032200  | Low    |
| Wetlands on unnamed stream east of Mosher Pond (8.7 acres).               | 032198  | Medium |
| Wetlands extending south from Mosher Pond to 12 Corners (54.9 acres).     | 032196  | Medium |
| Tract between North and East Roads, just north of Tilton Pond (2.6 acres) | 201019  | Low    |
| Wetlands between David Pond and Tilton Pond (7.0 acres).                  | 032204  | Low    |
| Tilton Pond and surrounding areas (121.0 acres).                          | 032205  | Medium |
| Southeast of 17 and Campground Road (15.5 acres).                         | 032194  | Medium |
| Cranberry Pond and surrounding areas (21.9 acres).                        | 032210  | Medium |
| Burgess Pond and surrounding areas (24.8 acres).                          | 201020  | Low    |
| Meadow due south of Cranberry Pond (14.3 acres).                          | 032209  | Low    |
| Large area encompassing Schoolhouse Pond (78.0 acres).                    | 031106  | Medium |
| Small area due west of Camp Vega (7.5 acres).                             | 201021  | Medium |
| Small area due west of Camp Vega (6.9 acres).                             | 201033  | Low    |
| West of Town Office (20.6 acres).   | 032207  | Medium |
| South of Town Office, along Hales Brook (18.8 acres).                     | 032208  | Low    |
| Middle section of Hales Brook (38.3 acres).                               | 032214  | Medium |
| Northeast of Fayette Corner (2.9 acres).                                  | 201036  | Low    |
| Significant portion of Meadow Brook (66.0 acres).                         | 201034  | Low    |
| Area south of Meadow Brook (123.8 acres).                                 | 201035  | Low    |
| Hales Pond and section of Hales Brook to the north (104.5 acres).         | 032217  | Medium |
| Mill Pond and surrounding areas (39.1 acres).                             | 032222  | Medium |
| Northern end of Lovejoy Pond (68.7 acres).                                | 032212  | Low    |
| Area south of Oak Hill Road and Route 17 (14.3 acres).                    | 032213  | Low    |
| Area encompassing Scott Brook (25.0 acres).                               | 032220  | Medium |
| Beginning of Scott Brook (unlisted acreage).                              | 206922  | Low    |
| Hales Brook close to Wayne border (11.8 acres).                           | 031411  | Low    |
| Small stream on Wayne border (8.7 acres).                                 | 032218  | Low    |

# Significant Wildlife Habitats:

### Wetlands:

Ground water at or near the surface creates a wetland. Wetlands are sufficiently saturated to support the growth of aquatic and moist soil vegetation and limit the construction of foundations and septic systems. Wetlands are often viewed as a waste of land and filled in order to accommodate development. However, wetlands perform significant natural functions. They provide habitat for a diversity of wildlife, temporarily store floodwaters to moderate floods, create clean water by filtering sediments and pollutants, and recharge aquifers. Since these functions are not readily apparent, wetlands are too often misused.

Fayette, due to its lowland nature, has several large wetland areas and many smaller wetlands, both forested and non-forested. Development activity in any wetland area is strictly regulated by state and federal governments. Non-forested wetlands of ten acres in extent or greater are protected from development by the Natural Resources Protection Act and all wetlands, regardless of size or type, fall under the jurisdiction of the NRPA and that non-forested wetlands greater than 10-acres in size fall under the jurisdiction of local shoreland zoning. The Town's Land Use Ordinance also limits development in areas adjacent to wetland areas. Development and timber harvesting are restricted in these areas, providing maximum protection to the wetland and wildlife dependent thereon.

# **Significant Vernal Pools:**

A naturally occurring temporary to permanent inland body of water that forms in a shallow depression and typically fills during the spring or fall and may dry during the summer. The vernal pool contains no viable populations of predatory fish, and it provides the primary breeding habitat for wood frogs, spotted salamanders, blue spotted salamanders and fairy shrimp. The presence of any one or more of these species is usually conclusive evidence of a vernal pool.

Protection of vernal pools is required under Maine Law, but identification is difficult, because they are ephemeral, and can usually only be identified in mid-spring. At this time there have been no formally identified in Fayette although there are several in bordering communities.

Significant Vernal Pools are a subset of the many vernal pools likely to occur within Fayette's boundaries. Just because Significant Vernal Pools have not been formally identified to date

(based on abundance and diversity of vernal pool dependent species), it is likely that additional vernal pools in Fayette meet "Significance" thresholds but have yet to be surveyed. While Significant Vernal Pools receive additional regulatory treatment through the Natural Resources Protection Act, all vernal pools are typically regulated as wetlands and impacts should be avoided as practicable.

# **Deer Wintering Areas:**

Deer are relatively common in Fayette but their existence and survival relies on sufficient habitat. The discussion of sufficient habitat centers on deer wintering areas, or DWA's. A deer wintering area is defined by the Maine IF&W as a critical forested area used by white-tailed deer living at their range's northern fringe. A DWA is an area where deer can seek refuge and protection from the harsh winter weather. In Maine, deer will require DWA's for as little as 20 days a year to as many as 125 days a year. Non-forested wetlands, non-stocked clear-cuts, hardwood types, and stands are included within the DWA only if less than 10 acres in size. Agricultural and development areas within DWAs are excluded, regardless of size.

Fayette has 21 identified candidate DWA's that can be seen on the critical resources map. The DWA's vary in size and location. Some are rather large while others are rather small. They have a fairly even distribution throughout town. At this time the MDIFW is classifying all deeryards as indeterminate and calling areas "Candidate Deer Wintering Areas" that would need verification on the ground.

# **Undeveloped Forest Blocks:**

There is a direct relationship between the number and variety of wildlife and the size of their habitat. Fayette residents are used to common wildlife, such as squirrels and chickadees, which do not need much open land to thrive. Other types of animals are less often seen because they thrive in unbroken patches of forest. As roads, farms, and houses intrude on the landscape, the large habitat blocks are broken up and the wildlife that relies on them disappear.

The critical natural resources map illustrates the distribution of undeveloped blocks within Fayette. Of particular interest are the undeveloped blocks on the west side of Town. This area, south of Route 17 and west of both Baldwin Hill Road and South Road, contains over 6,000 acres of undeveloped land. It is no coincidence that this area provides both a sizable deer wintering area and prime inland waterfowl and wading bird habitat. The northwest corner of Fayette is also notable because it is part of the largest undeveloped block in the area. Covering over 9,000 acres of land, this undeveloped block includes portions Fayette, Chesterville, Livermore Falls, and Jay.

Other significant undeveloped forest blocks in town are a 1,539-acre tract to the west of Echo Lake, north of Route 17. This tract includes both Basin and Cranberry Ponds. On the southern edge of Town, west of Lovejoy Pond and south of Route 17, and shared with Fayette, is a 1,637-acre tract of undeveloped land. Both major tracts provide critical deer wintering areas and inland waterfowl and wading bird habitat. Outside of the major road corridors, most land in Fayette remains undeveloped, and is not pressured at this time.

### **Conserved Lands:**

Fayette, all told, has 717 acres set aside as conservation lands. Most conserved land in Town is held by the Kennebec Land Trust. Their largest holding in Town are the combined Meadow Brook and Sturtevant Farm Conservation Areas. This 327-acre easement permanently protects active farms, wetlands, a cedar seepage forest, a homestead dating back to 1784, and provides fantastic views of mountains to the west. The area also contains a hiking trail for recreational enjoyment.

Also held by Kennebec Land Trust is the Parker Pond Headland Preserve. Located off Sandy River Road and Fellows Cove Road, the Parker Pond Headland Preserve has a combined 142 acres of forested land on a peninsula jutting out into Parker Pond. Blueberries, huckleberries, and giant hemlocks abound in this protected area that provides an extensive hiking trail network and allows for swimming, hunting, fishing, and snowshoeing in the winter. The Headland is owned by the Kennebec Land Trust and is further protected through a conservation easement held by the Parker Pond Association.

Located in Readfield near Fayette, the Echo Lake Watershed Preserve, whose property lies off Route 41, is a combined 304-acre conservation area that is currently managed with low-impact recreation activities in mind. A network of trails is planned by not yet developed. This preserve is also owned and managed by the Kennebec Land Trust.

### Wild Brook Trout:

Maine supports the most extensive distribution and abundance of wild brook trout (*Salvelinus fontinalis*) in their native range within the United States; more than 1,200 lakes and ponds are managed for brook trout, of which approximately 60% are sustained by natural reproduction. In addition, brook trout occur in an estimated 22,248 miles of stream habitat, the vast majority of which are wild. Although brook trout populations are declining across their historic range within the United States (Maine to Georgia), a 2006 range-wide assessment by the Eastern Brook Trout Joint Venture (EBTJV) concluded that Maine is the last remaining state with an extensive population of wild and self-reproducing brook trout.

"Maine is the only state with extensive intact populations of wild, self-reproducing brook trout in lakes and ponds, including some lakes over 5,000 acres in size. Maine's lake and pond brook trout resources are the jewel of the eastern range: lake populations are intact in 185 sub watersheds (18% of the historical range), in comparison to only six intact sub watersheds among the 16 other states." Furthermore, Maine is the last true stronghold for stream dwelling populations of wild brook trout, supporting more than twice the number of intact sub watersheds as the other 16 states in the eastern range combined.

Maine's native and wild brook trout lakes, ponds, and flowing waters represent a unique and abundant resource not available elsewhere in the United States. Not surprisingly the MDIFW places a high priority on the management of this important resource, with a focus on protection, conservation, enhancement, and restoration of self-sustaining populations and the Town of Fayette should work to protect this resource also. On-the-ground inventories for this species in Fayette are limited and additional wild brook trout resources are likely to occur in local cold-water streams. Town efforts to protect riparian buffers along streams and to avoid undersized and poorly installed stream crossing structures are key strategies that Fayette can employ to conserve this species.

# **Water Resources:**

Since clean water is one of our greatest needs, good water quality is a priority in Fayette. In addition to drinking water, good water quality supports property values, recreation, the local economy, and fish and wildlife populations. Fayette's most visible water resources includes the lakes and ponds that dot the landscape.

### Lakes:

Fayette is part of the greater Winthrop Lakes Region. Most of Fayette's land falls within the watersheds of its many lakes and ponds, such as Parker Pond, Echo Lake, Lovejoy Pond, David Pond, Hales Pond, and Mosher Pond. Both Tilton Pond and David Pond flow into Parker Pond which is primarily in the Town of Chesterville. From there the water drains into Taylor Pond, Echo Lake, Lovejoy Pond, Pocasset Lake and Androscoggin Lake in the Town of Wayne, finally emptying into the Androscoggin River.

The Echo Lake Watershed is the most highly developed area in the Town of Fayette with Taylor Pond, Echo Lake, Lovejoy Pond and several unnamed tributaries draining into it. The total drainage area for Echo Lake is 42 square miles.

David Pond runs into the Parker Pond Watershed along with Tilton Pond, Basin Pond, Cranberry Pond, Parker Pond and several unnamed streams. The Parker Pond watershed has a total drainage area of approximately 12 square miles. Burgess Pond, Mosher Pond and some unnamed streams drain into the Mosher Pond Watershed with Meadow Brook, School House Pond and Scott Brook draining into the Meadow Brook Watershed.

Most water in Fayette eventually finds its way to the Androscoggin River. However, the northwestern area of Town, specifically the Mosher Pond watershed, eventually finds its way to the Kennebec River. In recognition of the fact that activities within a watershed may affect to quality of surface water great distances away, the development of both local and regional policies are necessary to ensure the continued quality of these resources.

The State enacted a new Water Classification Program in 1987 that required, among other things, that lakes must exhibit a stable or decreasing (improving) trophic state. No change of land use in the watershed, by itself or in combination with other activities, may cause water quality degradation. Trophic state is a measure of biological productivity. DEP defines changes in trophic state in part by phosphorus concentrations in the water, with a one part per billion increase indicating a decrease in water quality.

Phosphorus is a nutrient present in most Maine lakes in small amounts, essential for aquatic plant growth. Certain land uses, specifically agriculture and development, can increase phosphorus levels. Practices such as exposing soils, covering land with pavement and removing vegetation along waterways increases the amount of phosphorus reaching lakes. This is not an issue limited to lakeshores; any of these practices which result in surface runoff reaching ditches and streams will increase the flow of phosphorous into lakes.

Green algae begin to multiply in profusion when phosphorus concentrations reach a certain level, usually around 15 parts per billion (ppb). Such algal blooms color lakes green and rob the water of vital oxygen. The excessive growth of algae can cause odor, taste, and treatment problems in water supplies, deplete cold water fisheries, lessen people's interest in using lakes for recreation, tend to depress property values, and overall, diminish a valuable community asset.

**Echo Lake** lies in the eastern side of town. It is the second largest water body in Fayette and has a watershed area of more than 4,000 acres – draining most of the center of Fayette (including the village area) before it's water eventually drains into Pocasset Lake. The shoreline is somewhat developed, particularly with popular summer camps, but remains undeveloped in many areas. Echo Lake has a surface area of 1,037 acres with a maximum depth of 111 feet. Its total drainage area is 8.4 square miles consisting of the towns of Fayette, Mount Vernon, and Readfield. The lake supports populations of lake trout and salmon and

receives stockings of brook trout and salmon. Transparency readings in 1980 averaged 20.3 feet. Average transparency readings in 2017 had climbed to 27.9 feet. The deeper areas of the lake remain well oxygenated throughout the summer, and the lake experiences two flushes per year. Echo Lake is listed as having good water quality.

**Parker Pond** is the other major lake located in Fayette, covering the most acreage and lying along the northern boundary of town. Parker Pond has a drainage area of 6.3 square miles and has a maximum depth of 76 feet. The watershed of the pond is in the towns of Chesterville, Fayette, Mount Vernon, and Vienna. Parker Pond has just a 0.3 flush per year rate, but still maintains a high-water quality. In fact, Parker Pond had an average transparency reading in 1980 of 23.0 feet. In 2017, its average transparency reading is 27.6 feet. Parker Pond receives annual stockings of both landlocked salmon and brook trout.

**David Pond** has a total surface area of 282 acres and a total drainage area of 2 square miles. David Pond is managed for warm water fish. Largemouth and smallmouth bass, perch, pickerel and hornpout are the established species. By late summer, David Pond experiences an oxygen deficiency in even its deepest reaches. The average depth is 10 feet with a maximum depth of 37 feet. Average transparency readings have climbed from 13.5 feet in 1981 to 19.0 feet in 2017. Even though David Pond has 1.86 flushes per year, it still has moderate water quality.

**Lovejoy Pond** is a 379-acre surface area pond with a maximum depth of just 22 feet. Lovejoy Pond has a moderate water quality with the ability to withstand an increase in phosphorus. Transparency readings have remained fairly constant throughout the years, with an average reading of 18.7 feet in 1979 and 19.0 feet reading in 2017. Lovejoy Pond receives 11.4 flushes per year. The pond is managed for bass, perch, and pickerel.

**Tilton Pond** has a surface area of 99 acres and a maximum depth of 44 feet. Its total drainage area is 2.2 square miles and receives 1.55 flushes per year. Transparency readings for Tilton Pond are relatively sporadic but had an average reading of 14.8 feet in 2017. Tilton Pond has an oxygen deficiency in deeper water, and as such, is not managed for cold water fish. Largemouth bass and chain pickerel are the primary fisheries.

**Hales Pond** has a surface area of 76 acres and a maximum depth of 50 feet. Hales Pond averages 4.99 flushes per year and has a total drainage area of 3.5 square miles. Transparency readings are only available for a four-year period from 2001-2004, and average roughly 15 feet during that time. Hales Pond has excellent bass habitat and as such, has become a popular bass fishery.

**Mosher Pond** is a medium pond in Town with a surface area of 72 acres. It has a total drainage area of 4 square miles and has a flushing rate of 4.9 flushes per year. Its maximum depth is just 32 feet. Water quality monitoring has been sparse. Mosher Pond is managed for warm water fish species.

No lakes in Fayette are listed on the Maine DEP's list of lakes at risk of having an algal bloom. However, Echo Lake, Parker Pond, David Pond, and Lovejoy Pond are all currently on the state's Nonpoint Source (NPS) Priority Watersheds List, which indicates that they have significant value from a regional or statewide perspective and have water quality that is either impaired or threatened to some degree from nonpoint source water pollution. This list, which was adopted by the Land & Water Resources Council in October 1998, helps identify watersheds where state and federal agency resources for NPS water pollution prevention or restoration should be targeted. Furthermore, both David Pond and Parker Pond have recorded depleted oxygen levels in recent years. These findings are not currently a cause for concern, but worthy of continued monitoring.

It should not be forgotten that a significant factor contributing to the water quality issues will always be non-point source pollution from development in the watershed that flushes nutrients into the lakes and ponds. Non-point source pollution is diffuse and widespread, originating from numerous sources across the watershed such as soil erosion, lawn and agricultural fertilizers, pet waste, septic systems, and gravel roads. Local regulations should continue to be implemented and adhered to in order to reduce this risk.

Thankfully there are no known or recorded point sources of pollution in Fayette such as wastewater outfalls overboard discharges.

# **Regional Lake Associations**

There are local or regional advocacy groups that promote water resource protection amf the main one is the 30-mile River Watershed Association. Numerous town officials and lake association members in the 30 Mile River Watershed, from Kimball Pond down to the Androscoggin Dead Water, joined to form a non-profit corporation to protect and preserve the watershed. Vienna's eight-year lake warden and courtesy boat inspection program was the local model, and the group sought out other organizations in Maine during its planning.

Local stakeholders formed the 30 Mile River Watershed Association to help the region's communities respond to threats from development and invasive plants with a comprehensive and more organized approach. They look to amplify their impact by pooling resources. It operates as a public-private collaboration of seven rural towns, eight lake associations and

two land trusts. With this unique organizational structure, 30 Mile truly embodies collaboration to be greater than the sum of their parts.

Fayette should continue to be a supporting member of this organization.

Other regional organizations that might be useful include the 7 Lakes Alliance and Kennebec Land Trust as well as the Kennebec County Soil & Water Conservation District that all use excellent programs to help preserve lakes and ponds.

# **Brooks and Streams:**

Streams are an integral part of Fayette's lake watersheds, impacting the health of Fayette's lakes and ponds. They are also an important ecological resource, providing habitat for a variety of aquatic organisms as well as animals that use streamside areas. Many streams are also associated with wetlands or forested wetlands, another important component of Fayette's watersheds and significant wildlife habitat.

All streams in Fayette are classified by the state as "Class B" waters, meaning they are general-purpose waters that must be managed to attain good water quality. Discharges to these streams shall not cause adverse impact to aquatic life, and water quality should be good enough to support indigenous aquatic species without change to the resident biological community.

No Fayette Stream is currently listed on the NPS Priority Watershed List, however, as with the town's lakes and ponds, streams are at risk from the impacts of development. Riparian zones must be protected from development to preserve habitat and water quality, including maintaining the natural streamside vegetation.

# Additional Fisheries and Fisheries Habitat Comments

The town of Fayette has many important fisheries resources, and they are comprised of both lotic (flowing) and lentic (lacustrine) habitat. The are several lakes and ponds within town boundaries, and three waters including Echo Lake, Parker Pond, and Basin Pond, are managed for managed for put-grow-take fisheries (i.e. with stocked or wild trout and/or salmon) by the Fisheries Division – Maine IFW. Mid-summer water quality (i.e. temperature and dissolved oxygen) in all three of these waters is above average for trout/salmon survival. To help maintain higher water quality standards it should be recommended that landowners maintain riparian buffers, minimize fertilizer use, and limit impervious surfaces along the water's perimeter. In a section of the state with few trout resources, these waters are very

important to freshwater anglers, and it is paramount that their water quality and public access be maintained in order to ensure future salmonine management.

Although there are no larger rivers in Fayette, there are many small tributaries that host robust fish assemblages (including wild brook trout), and these are a valuable inland fisheries resource. Therefore, it should be recommend that any construction/road crossing projects that impact these lotic waters be completed during the construction window of July 15-September 30. Additionally, it should be recommended that pre- and post- construction projects utilize Best Management Practices (BMP) with concern to erosion and sedimentation control. Reducing onsite sedimentation and erosion will benefit resident fish species downstream, ultimately reducing the impact on their health and habitat.

# Groundwater and Public Water Supplies:

Development and groundwater quality have a significant relationship. In general, it is best to avoid many forms of commercial development and high-density residential development over sand and gravel aquifers. More specifically, though, we need to be aware of public water supplies in the community, whether there is arsenic present, and protect the supplies from contamination.

A public water supply is not necessarily limited to the wells of the town's water system, which Fayette doesn't have. The Maine Department of Human Services, Bureau of Health, Drinking Water Program (DWP), which regulates public water supplies, defines it as one that serves 15 or more individual hookups or 25 or more persons from a single source. Public water supplies are further classified based on whether they serve the general community or individual populations.

There are multiple public water supplies in Fayette:

- The first is a pair of bedrock wells serving Camp Vega, source ID number's 781104 and 781103. The DWP has no record of a Source Water Assessment for these wells
- The second is a bedrock well serving Camp Winnebago, source ID number 782102. The well is rated as a low risk well for both present and future contamination due to the depth and landowner control around the well.
- The third is a well serving the Fayette Central School on Route 17, source ID number 242101. This is a relatively shallow well at 133 feet and because of the proximity to Route 17 and the lack of landowner control over the area surrounding the well, the DWP rates this as being high risk of future contamination. A new well was discussed in 2011 but has yet to be approved.
- The fourth water supply is a bedrock well that serves the Echo Lake Lodge, source ID number 6924101. This well is also rated as a low risk well for future contamination.

The Drinking Water Program promotes the establishment of wellhead protection plans for public water supplies. General guidelines recommend that all wells should maintain a minimum 300' radius of restricted land uses around their wellhead (more for larger systems). The location of these wellheads, particularly at the Fayette Central School, becomes a constraint on development in the immediate vicinities.

Private wells in Fayette are highly susceptible to high arsenic levels and residents experience great costs associated with proper well design and water filtration systems as a result.

### Floodplains:

Floodplains are defined as areas adjacent to a river, stream, lake, or pond which can reasonably be expected to be covered at some time by floodwater. The primary function of floodplains is their ability in accommodate large volumes of water from nearby overflowing channels and dissipate the force of flow by reducing the rate of flow through a widening of the channel. Since flooding only occurs periodically, flood prone areas have high value as open space and for outdoor recreation involving minimal development. Many flood prone areas have highly fertile soils and thus can be used for productive agriculture without interfering with their emergency overflow capacity.

Intensive urban development on floodplains and flood prone areas can increase the severity of floods and cause flooding of previously unaffected areas. The major consequence of intensive development in floodplains and flood prone areas is the widespread property damage and loss of life which results from severe flooding. Other significant consequences include the public costs associated with cleanup and rebuilding, increased insurance costs, water pollution and the contamination resulting from toxic and hazardous materials.

The enormous public costs involved in flood damage and flood control nationwide resulted in the establishment of the National Flood Insurance Program which helps the victims of floods to rebuild their homes and businesses and reduce the future risk of flood losses. The Town of Fayette at this time is not in the Flood Insurance Program, although a Flood Ordinance Plan was approved at the October 1993 Town Meeting.

Because of the potential for serious loss of life and property during floods, the enormous costs involved to cleanup and rebuilding after floods, the enormous costs involved with the construction of flood control projects and their ultimate ineffectiveness, further development in floodplains, flood prone areas, and "special flood hazard areas" should be avoided and only compatible, non-intensive uses permitted.

The land adjacent to lakes, rivers, and streams subject to inundation by floodwaters are floodplains. Floodplains carry and store floodwaters during peak runoff seasons. They attract development because of level ground, fertile soils, and waterfront locale. Development in the floodplain, with filling and construction, constricts the flow of water, increasing floodwater velocities and increasing the likelihood of damage to both the property and downstream.

Floodplains are a definite constraint to development, though not one that is always visible. In fact, the risk of damage from development is so great that the federal government has taken on the responsibility for insuring flood prone property. The National Flood Insurance Program requires communities to regulate and restrict development in 100-year floodplains for their residents to participate.

The Town of Fayette cooperates by having adopted the Flood Ordinance Plan at the 1993 October Town Meeting. Flood hazard areas occur around the Town's many lakes and ponds and along the various brooks. The most extensive floodplains incorporate the wetlands and lowlands along Hales Brook, an area south of Tilton Pond, and an area to the south of the Oak Hill Road and Route 17 intersection.

### **Existing Water Protection Measures**

The State of Maine, through the Department of Environmental Protection is responsible for protecting the water resources of the State. The purpose of this body is to protect and improve Maine's natural environment and the resources which constitute it for the purpose of enhancing the public's opportunity to enjoy the environment and the resources it offers by directing growth and development in an ecologically sound and aesthetically pleasing manner. To accomplish this goal the State Legislature has enacted a number at laws governing the preservation of Maine's water resources.

### Ground Water Protection Program

The Maine Legislature has declared that an adequate supply of safe drinking water is a matter of highest priority and will protect, conserve, and maintain the State's ground water resources by eliminating sources of pollution such as leachate from landfills, hazardous waste sites, and underground sewerage disposal, and by identifying potential sources of ground water pollution.

### Protection of Natural Resources Act

In order to protect Maine's rivers, streams, great ponds and freshwater wetlands, this Act requires permits through the DEP for any construction adjacent to identified water resources.

# Maine State Water Classification Program

The purpose of this program is to classify the water resources of Maine by level of quality in order to eliminate discharge of pollutants into State waters where appropriate, and protect the quality of the State's waters.

# Mandatory Shoreland Zoning and Subdivision Control Ordinance

This Act requires towns to adopt shoreland zoning ordinances which control development within 250 feet of the shore of great ponds, rivers, and streams; and set a minimum setback for development of 100 feet from the shores of great ponds, rivers and streams. Fayette's standards conform to the current State standards and guidelines. It should be checked to see if the standards are consistent with neighboring communities.

### Maine State Plumbing Code

This Code sets minimum standards for the citing and construction of wastewater disposal systems. These standards prohibit new septic systems in steep areas and poor soils.

The towns **Land use Ordinance** is the best current tool it has to protect water resources which utilizes standards for Phosphorous Control, Stormwater management, erosion and sedimentation controls as well as overall water quality provisions. These standards can always look to be improved and strengthened on an ongoing basis.

# 4. AGRICULTURE AND FOREST RESOURCES

Fayette's traditional landscape and economy is really owed to our rural resources – agriculture, forest management, and other resource-based activity. Though the time has passed when most of the population owned a farm or worked with timber, rural towns like Fayette still value the traditional land uses that keep our community healthy and productive.

Maintaining farm, forest, and other open space land is good for the tax base. Some towns, particularly fast-developing ones, conclude that, to get on top of rising taxes and service demands, they must add to their tax base, usually in the form of more development. But case after case shows that in more undeveloped towns, taxes are lower. The simple fact is that even though open land pays very little in taxes, it costs less than it pays because it makes few demands on public services. The same cannot be said of commercial, residential, or any other type of development.

The American Farmland Trust, a national agricultural advocacy organization, has documented the value of farming to a community in their *Cost of Community Services* studies across the country, including Maine. Their findings: the average home requires about \$1.16 in municipal spending for every \$1 it generates in tax revenue. The average farm requires only \$0.37. That means a community takes two out of every three dollars that farmland owners pay in taxes to provide services to their new tax base. It might make sense, therefore, to keep as much land in farming as possible.

# **Agriculture in Fayette:**

Farming in Fayette is a vital and continuing part of the community. Agriculture formed the backbone of its economy until recently. A combination of changes farming, competition, demand for suburban land, improvements in transporting food, and other factors have contributed to a tremendous drop-off in local agriculture. There are, however, signs of a transition in farming, which could benefit both Fayette and its surrounding region.

Farming in Fayette, as in most of New England, has moved from being commodity oriented and land-intensive to being labor-intensive, value-added, and generally smaller-scale and with a local emphasis. Between 1987 and 2012, Kennebec County went from 299 full-time farmers to 276 and total farm acreage dropped from 112,203 acres to 78,050 acres, a 30% decrease. Furthermore, the average size of farms decreased 34% from 195 acres in 1987 to 129 acres in 2012. Yet, the number of farms increased from 576 to 604 and the market value of products

sold grew by more than 12% in that same 25-year period. In other words, farms have become smaller, yet more profitable.

# **Fayette Agriculture Inventory:**

In Kennebec County, crop sales now account for 29% of all agriculture sales while the remaining 71% is comprised of sales of livestock, poultry, and their associated products. In 1987, just 12% of sales were attributable to specialized crops and 88% came from the sale of livestock, poultry, and their products. The sale of specialized crops has increased significantly in Kennebec County. The same trends are notable in Fayette. As of 2019, just one active dairy farm remains, while several more have found niches that contribute to household income and are compatible with small-scale living. Principal farms in Fayette include:

- Meadow Brook Farm. Dairy and beef. Bamford Hill Road.
- Home-Nest Farm. Sheep. Baldwin Hill Road.
- Steep Hill Farm. Blueberries and raspberries. Clyde Wells Road.
- Moose Hill Farm. Christmas Trees, spices. Moose Hill Road.
- Pinkham Farm, Beef.
- Mark O'Clair, Beef.
- Leo St. Pierre. Beef.
- Joe Stevenson. Beef.
- Bob Gray. Sheep.
- Beaten Path Farm, Goat, Giles Road.
- Marvin Crocker. Beef.
- Forest Flagg. Beef.

# Soils and Slopes:

The Soil Survey of Kennebec County, a set of maps published by the U.S. Soil Conservation Service (now Natural Resource Conservation Service), delineates the soils found throughout Fayette, and describes their attributes and limitations.

For development planning, we do not need to know the technical details of soils. We are concerned with the limitations that soils may impose on development. Soils may be too saturated or too erodible for construction of foundations, septic systems, or roads. Or the topography (also reflected in soil types) may be too steep for construction. In general, septic systems, for example, are prohibited on slopes more than 20 percent. Development restrictions are typically placed on areas of both poorly drained soils and steep or erodible soils.

Poorly drained soils and soils with seasonally high-water tables (marine sediments and wetlands) pose problems for road construction, structures with basements, and subsurface waste disposal systems. Such soils occur most extensively in wetlands and along streams and ponds in Fayette. By avoiding such high-cost soils, developers also avoid wetlands. Soils on steep or erodible slopes are also mapped. However, isolated steep areas tend not to show up on maps, so the best way to regulate development on steep slopes is on a case-by-case basis. The most likely areas in town to encounter slopes of greater than 20 percent are the western shore of Echo Lake, east of Young Road, and Pine Hill. Also, some slopes leading down to lakeshores and streambeds will have areas more than 20 percent.

Just as there are soils very difficult and expensive to develop, other soils are very easy. These are not a constraint on development; they are an opportunity. On these soils, we are much less likely to create environmental problems or raise housing costs. These soils, too, are depicted on the map. To the extent possible, we should encourage growth on the best soils.

# **Prime Agricultural Soils:**

Fayette possesses extensive areas of prime agricultural soils and farmlands within its boundaries. Prime farmland is that land which has the best soils types nationwide to produce food for human consumption, feed for livestock forage, and oilseed crops. Prime farmland has the soil quality, growing season, and moisture supply needed to produce a sustained high yield of crops while using acceptable farming methods. Prime farmland produces the highest yields and requires minimal amounts of energy and economic resources and farming it results in less damage to the environment. Paxton, Paxton-Charlton, and Woodbridge soils occur extensively along the Town's many ridgelines while Buxton soils lie in lower areas.

Prime farmland soils are among those best suited and easiest to develop, placing competing values upon a limited resource.

# **Support Efforts:**

In this era of intensive farming, the quality of the farming support systems may be just as important to successful agriculture as the quality of land and soil. Farmers need the support of infrastructure, from useable roads to equipment dealers to marketing assistance. This is particularly true for the new generation of farmers, who are looking for niche markets and local sales to sustain them.

The Maine Department of Agriculture provides support through publicity, events, and marketing strategies for small farms. Other organizations, such as the University of Maine Cooperative Extension, also aid.

The state's Farm and Open Space Law Program is encouraged locally – property in Fayette is held in the Farm Tax Law Program. To qualify, designated farmland must consist of at least five contiguous acres and produce gross agricultural income of at least \$2,000 annually (in at least one out of the last two years or three out of the last five years).

Ralph Black. Fayette Ridge Road. Mechanic- performs tractor and farm equipment repair.

As of 2019, there were 11 tax parcels in Fayette registered in the Farmland Program. This included 136 acres of farmland and another 388 acres of woodlot, for about 2.6% of the total land area.

# Forest Land:

Forests contribute to the community in many ways. They provide a source of pleasure and income to landowners and residents. Trees collect water into the landscape and aquifer by intercepting precipitation, reducing the rate of runoff, soil erosion, and phosphorus loading. Forests also bind up soil moisture in an area that may otherwise be subject to seasonal flooding or drought. In addition, they provide outdoor recreation and habitat for wildlife.

# **Tree Growth Program:**

Enacted by the Maine Legislature in 1972, the Tree Growth Tax Law helps Maine landowners maintain their property as productive woodlots and incentivizes the designation by reduced valuation and tax burden. Any woodlands greater than 10 acres and meeting program qualifications are eligible to enroll." The town should encourage woodland owners'

participation in the program through outreach efforts. There is a municipal reimbursement appropriation that is calculated on the basis of 90% of the per acre tax revenue lost.

Small-scale forestry activities are the norm in Fayette. While forestland comprises much of the land cover in Fayette, only a small portion of that is commercial forest. As such there is no seeming danger of large tracts of agricultural or industrial forest land that have been or maybe sold for development in the foreseeable future. There is no real worry of impact on the community.

Statewide, Certified Tree Farms and forestland registered under the Tree Growth Program make up what is generally recognized as working forests. However, the State allows all parcels of land over ten acres with commercial tree species to be classified.

Currently as of 2020, there are a total of 5,692 acres of land registered in Tree growth representing 113 parcels and 73 landowners.

#### **Timber Harvest:**

Because wooded land is so extensive, not just in Fayette but also throughout the State, people tend to take its presence for granted. However, forests add another dimension to the local economy. The clearest example is in the harvesting of timber. According to landowner reports to the Maine Forest Service, between 1991 and 2017, Fayette landowners averaged 25 timber harvest operations per year. Each operation averaged about 18 acres. Most harvests were a selection of individual or small groups of trees; just 2% of harvested trees were clear cuts.

"Change in land use" was the reason for cutting in only 1.7% of cases. It is worth noting that the last significant clear-cut harvest in Fayette occurred in 2000 when 16 acres were harvested using clear-cut measures. Of the 246 acres harvested by clear-cut since 1991, 240 acres were harvested in 2000 or earlier. Local timber businesses include D-R Pepper Wood Harvesting and Tim Pepper. There are firewood suppliers (Dean Peppers, Matt Chalmers) and Consulting Foresters (John Churchill, Joe Stevenson) in town.

The use of Best Management Practices for timber harvesting within the shoreland zone as part of Fayette's shoreland zoning ordinance is a important conservation tool. Fayette has adopted statewide standards (Option 1), The Forest Service administers and enforces these standards. This rule establishes statewide standards for timber harvesting and related activities in shoreland areas. In general, timber harvesting activities in shoreland areas must protect shoreline integrity and not expose mineral soil that can be washed into water bodies, including non-forested freshwater and coastal wetlands and tidal waters. Timber harvesting and related activities in shoreland areas below the 300-acre drainage point must leave windfirm stands of

trees that provide adequate shade. If located in shoreland areas, roads used primarily for timber harvesting and related activities must be constructed and maintained to standards designed to minimize the chance of exposed soil washing into water bodies, including wetlands. Stream crossings must not disrupt the natural flow of water and must not allow sediment into water bodies.

# **Mineral Resources:**

Mineral extraction in the town of Fayette generally means gravel extraction. The occurrence of gravel pits is limited to areas of gravel-bearing soils. These soils are usually either glacial formations or outwash plains. These occur in few locations in Fayette, predominantly around Mosher Pond. Because of the lack of significant gravel-bearing soils, gravel pits are a relatively small issue in Fayette. The only licensed mining facility in Town, under the DEP's performance standards, is the Horne Pit, which is an active gravel pit. A second pit, the Mercier Pit, is located on Chesterville Ridge Road.

Nevertheless, due to the potential for impact on groundwater aquifers and lake watersheds, the town must be sensitive to any future development of open pits, for gravel, topsoil, or other resources.

# 5. RECREATIONAL AND CULTURAL RESOURCES

### Overview:

Recreational opportunity in Fayette is a key determinant in the residents' quality of life. Much like Maine as a whole, residents of Fayette enjoy and have come to expect access to outdoor and recreational amenities. The many lakes and streams provide residents with abundant opportunities for swimming, boating, and fishing. The Town's fields and forests provide areas for hunting, hiking, and birdwatching. During the winter snowshoeing, snowmobiling, and ice fishing are popular. The many rural roads provide an outlet for people who simply enjoy a Sunday drive or stroll through scenic country.

Fayette's recreational infrastructure is comprised of the Town's fields and playground at Fayette Central School, the boat launches on Tilton Pond and Basin Pond, and the many opportunities provided by the public access to conserved lands. Similar to Maine's land use history, much of Fayette's lands are privately owned but, more often than not, are open to recreation. In fact, most of Fayette's hunting and snowmobiling occur on private land. In recent years, many local landowners have posted their land.

**Table 5: Public Use Facility Inventory** 

| Name of the Facility     | Brief Description   |  |
|--------------------------|---|--|
| Fayette Central School   | Playground, gymnasium, basketball court, softball field, field, garden.   |  |
| Basin Pond               | Hand-carry boat launch owned and operated by the State.                   |  |
| Tilton Pond              | Hand-carry boat launch owned and operated by the Town.                    |  |
| Meadow Brook and         | 327-acre conservation area suitable for hiking, cross-country skiing, and |  |
| Sturtevant Farm          | snowshoeing.  |  |
| Echo Lake Watershed      | 304-acre conservation area in Fayette and Readfield. Hiking, cross-       |  |
| Preserve                 | country skiing, snowshoeing, and hunting are all available.               |  |
| David Pond Woodland      | 67-acre conservation area.  |  |
| Mathews Wildlife Habitat | 15-acre conservation area.  |  |
| Parker Pond Headland     | 142-acre conservation on Parker Pond. Provides access to fishing,         |  |
| Parker Pond Headiand     | hiking, swimming, snowshoeing, and hunting.                               |  |
| Carager II;11            | The project would conserve 330 acres for hiking, mountain biking,         |  |
| Surry Hill               | hunting, snowmobiling, and blueberry picking.                             |  |

# **Water-Based Recreation:**

Lakes have long shaped the character and development of Fayette. Early settlers used the outlets for power generation and water supply. Current use generally involves recreation. Parker Pond, David Pond, Tilton Pond, Basin Pond, Echo Lake, Lovejoy Pond, and Hales Pond all provide a great recreational amenity to the Town. Furthermore, many streams and smaller ponds are located with The Town and provide many more outlets for recreation. When the waterways are frozen, residents enjoy snowmobiling, ice-fishing, skating, and cross-country skiing and snowshoeing on their surfaces. During most of the year, when the water is devoid of ice, residents participate in fishing, sailing, swimming, canoeing, boating, and kayaking.

# **Boating:**

In addition to The Town's launch offerings, the many surrounding towns operate public boat launches that are near Fayette residents. The Town has two public-use boat launches at the following locations:

- Tilton Pond: The hand-carry boat launch has 3 parking spaces and 1 parking space for a vehicle with a trailer. It is owned and operated by the Town.
- Basin Pond: The state owned-and-operated hand-carry launch is rustic but provides access to a wonderful fishery.

### **Swimming Access:**

There are no public beaches in Town but swimming in Parker Pond is available at the preserved Parker Headlands. Creating public swimming areas has been discussed in the community. Town surveys revealed a desire by residents for increased water access for recreational purposes.

# **Outdoor Recreational Opportunities:**

In general open space can informally be used for recreation and there are several permanently conserved lands that act as recreational opportunities and are protected as such into the future:

Fayette, all told, has 717 acres set aside as conservation lands. Most conserved land in Town is held by the Kennebec Land Trust. Their largest holding in Town are the combined Meadow Brook and Sturtevant Farm Conservation Areas. This 327-acre easement permanently protects active farms, wetlands, a cedar seepage forest, a homestead dating back

to 1784, and provides fantastic views of mountains to the west. The area also contains a hiking trail for recreational enjoyment.

Also held by Kennebec Land Trust is the Parker Pond Headland Preserve. Located off Sandy River Road and Fellows Cove Road, the Parker Pond Headland Preserve has a combined 142 acres of forested land on a peninsula jutting out into Parker Pond. Blueberries, huckleberries, and giant hemlocks abound in this protected area that provides an extensive hiking trail network and allows for swimming, hunting, fishing, and snowshoeing in the winter. The Headland is owned by the Kennebec Land Trust and is further protected through a conservation easement held by the Parker Pond Association.

Located in Readfield near Fayette, the Echo Lake Watershed Preserve, whose property lies off Route 41, is a combined 304-acre conservation area that is currently managed with low-impact recreation activities in mind. A network of trails is planned by not yet developed. This preserve is also owned and managed by the Kennebec Land Trust.

The town should look to work with the land Trust or other organizations to create a mechanism, such as an open space fund, to acquire important open spaces and access sites, either outright or through conservation easements. Additionally, it would be useful to provide educational materials regarding the benefits and protections for landowners allowing public recreational access on their property. At a minimum this will include information on Maine's landowner liability law regarding recreational uses.

### **Hunting & Fishing:**

Wildlife habitat in Fayette is adequate and many hunters enjoy the undeveloped tracts in Town. Many of Fayette's residents enjoy the traditional recreational pursuits of hunting and fishing. The many lakes provided excellent fishing for warm water species.

**Parker Pond:** Public access is provided on the north end of the pond with a small boat launch. The 1,610-acre pond is a good cold-water fishery and receives annual stockings of landlocked salmon and brook trout.

**David Pond:** This shallow 297-acre pond is not conducive to cold-water fish but has a decent bass and pickerel population. Trout are occasionally caught because of dropdowns from Basin Pond.

**Basin Pond:** This small, deep, 27-acre pond was reclaimed in 1955 to remove unwanted species. It receives annual stockings of splake and occasional stockings of brook trout.

**Tilton Pond:** Accessed by a hand-carry launch along Route 17, Tilton Pond's 115 acres contain largemouth bass and chain pickerel. It is not adequate for cold-water species management.

**Mosher Pond:** While there is no formal boat launch, canoe access from the Ridge Road is easy for this 70-acre pond. Mosher Pond is an excellent warm-water species fishery thanks to its abundant aquatic vegetation.

**Echo Lake:** This deep, cold, 1,185-acre lake is accessed via a public launch in West Mount Vernon. Echo Lake is a decent cold-water fishery and is managed as such. It receives annual stockings of splake, brook trout, and landlocked salmon.

**Lovejoy Pond:** Small, shallow, and warm, Lovejoy Pond is managed for warm-water species only. This 372-acre pond is a mediocre bass fishery but maintains fantastic fishing for white perch.

### **ATV and Snowmobiling:**

Aside from private, recreational riding, the Fayette Ridge Riders Snowmobile Association (formerly known as the Rainbow Riders) through volunteers and membership dues, maintains approximately 24 miles of trails throughout The Town for public use. Members have access to the trail network and are encouraged to participate in monthly meetings, social events, and philanthropic events. The association also organizes group trail rides for Snowmobiles and their revenues support trail maintenance, improvement, and expansion.

The Maine Snowmobile Association and the statewide Interconnected Trail System have a club sponsored and maintained trail network that helps oversee some of Maine's 14,000 miles of snowmobile trails. A 24-mile portion of Interconnected Trail System Trail 115, which runs from Sabattus to Chesterville, flows through the entire length of Fayette.

Hiking Trails, Nature Preserves, Parks, and Undeveloped Lands:

**Meadow Brook and Sturtevant Farm:** The contiguous 327-acre Meadow Brook and Sturtevant Farm Conservation Areas permanently protect two active farms, wetlands, a cedar seepage forest, a homestead built in 1784, and a beautiful view of the western mountains. Allowable uses are hiking, nature observation, cross-country skiing, and snowshoeing. Dogs are allowed on the property either on-leash or under voice command. There is a one-mile trail network accessed from Bamford Hill Road. Parking is limited to the side of the road.

**Parker Pond Headland Preserve:** This preserve protects a stunning 142-acre forested peninsula with 5,000 feet of rocky undeveloped shoreline along the clear waters of Parker

Pond in Kennebec County. The peninsula rises from a boulder-strewn shore to rocky ledges 250 feet above the lake level. With giant hemlocks, a stump with the bright orange hemlock reishi fungus in the forest and blueberries and huckleberries along the shore, Parker Pond Headland is a stunning and diverse place to visit. Hiking, snowshoeing, swimming, fishing, ice fishing, and hunting are all allowed and encouraged. There are two designated trails totaling over 2.5 miles in combined length. There is a four-car parking lot at the end of Fellows Cove Road.

**Echo Lake Watershed Preserve:** The 304-acre Echo Lake Watershed Preserve was acquired by the Kennebec Land Trust in three separate purchases ranging from 2004-2009. The land is currently used for low-impact recreation activities, but does not yet have a network of trails. There is a 0.1 mile path across the road from the Torsey Pond Nature Preserve parking space that ends at a scenic lookout. Hiking, nature observation, cross-country skiing, snowshoeing, and hunting are all allowed.

# Area Youth Sports (AYS):

AYS was founded by local citizens with the goal to empower kids with healthy bodies and minds, instill strong sportsmanlike conduct, and ingrain respect and modesty for what's around them through energizing team sports for children pre-K through 8th grade in the communities of Fayette, Jay, and Livermore. AYS currently has programs in football, cheerleading, field hockey, soccer, indoor soccer, basketball, wrestling, baseball, softball, tee ball, and volleyball.

### **Fayette Central School:**

The Fayette Central School provides recreation opportunities for The Town's residents as well. At the school is a softball field, a multi-purpose field, a basketball court, a playground area with swing sets and play structures. There are also four-square courts and a garden.

### Cycling and Walking:

As noted in the Transportation chapter, there are no designated bike paths or bike lanes in Fayette. Furthermore, pedestrian infrastructure, like sidewalks, is also nonexistent. While walking and hiking trails are available at the many conserved lands in Town, there are no paths near the village center. Cycling infrastructure is also limited in scope.

# **Summer Camps:**

Summer camps for boys and girls have long maintained a rich tradition in Fayette. Founded in 1919, Camp Winnebago is one of Maine's oldest camps for boys. Winnebago has two camp sessions per summer that operate in the June through August timeframe. Campers may also elect to attend the full camp season. The Camp's facilities, located on 400 acres of land include two miles of lakefront with docks and beach, tennis courts, multi-purpose fields, a fieldhouse, an archery range, a ropes course, a museum, and a stage for performance arts.

Founded in 1936 as an all-girls camp, Camp Vega is located just north of Camp Winnebago on the western shore of Echo Lake. Camp Vega operates in the same timeframe as Camp Winnebago and also boasts first-rate facilities that include boating infrastructure, a ropes course, an equestrian center, a field house, a gymnastics center, mountain biking trails, a large beach, numerous docks, multi-use fields, tennis courts, and a theater.

# **Cultural Resources:**

**Underwood Memorial Library:** The historic library, conveniently located on Route 17, recently received an anonymous donation that will allow for significant interior renovations. Aside from its collections, the library also provides a summer reading program for local youths and other programs for residents.

**Starling Hall:** For 135 years, Starling Hall served as Fayette's Grange Hall. It was a focal point for community activities, theatrical productions, hosting town meetings, elementary school graduations, private parties, voting, dances, oyster suppers, 4-H clubs, historical artifacts, plays and winter balls. In the 1990s when the grange operations ceased, the hall came under town ownership. Town improvements made the building more useable with plumbing, a concrete foundation, heating system, restrooms, and a partial electrical upgrade. In 2014, a small group of local people formed a group called Friends of Starling Hall (FOSH). FOSH is an association of local citizens determined to save Starling Hall and return it, once again, to its role as a community center.

# 6. EXISTING LAND USE AND DEVELOPMENT

### The purpose of this section is:

- 1. To identify and understand the uses of land throughout the town in terms of amounts and locations of land generally to various land uses.
- 2. To identify and understand the changes in the town's land use patterns and how they might reflect future land use patterns.
- 3. To predict the amount of undeveloped land area needed to accommodate the predicted future growth or needs in housing, commercial and industrial development, transportation systems, public facilities and services, open space areas and recreational facilities.

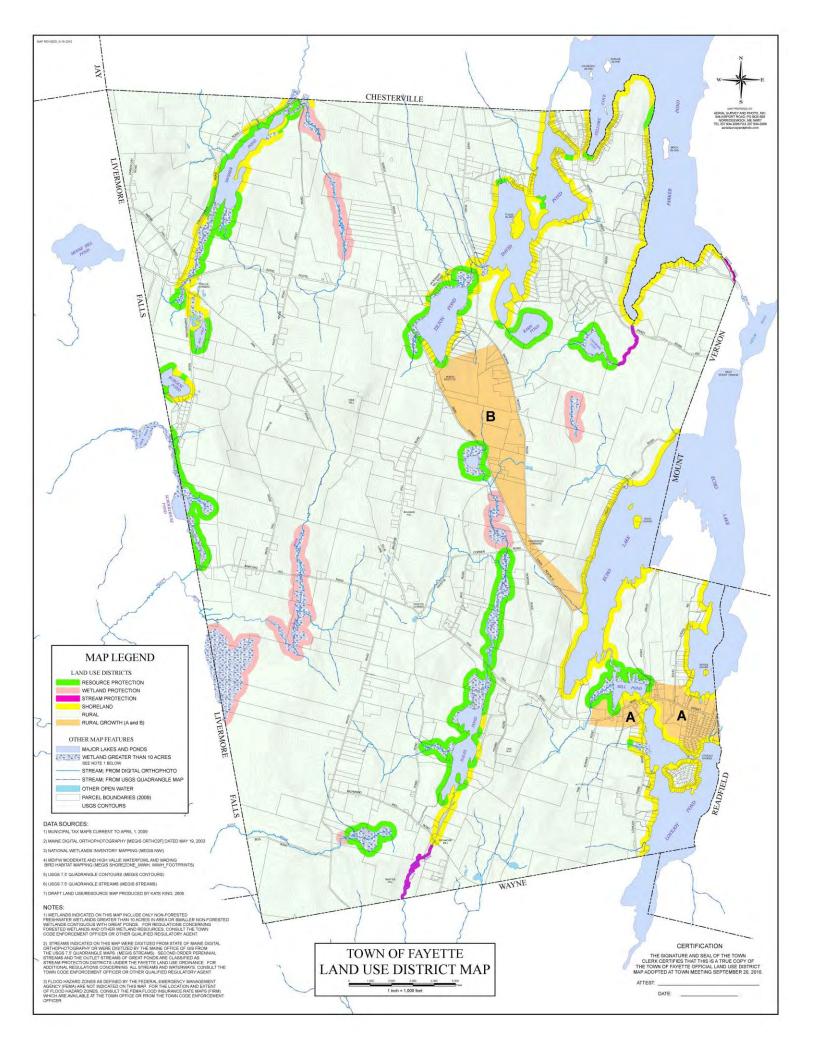
### **Community Overview:**

Located on the western border of Kennebec County, Fayette is a rural town within commuting distance to Augusta and the Lewiston-Auburn area. Like many rural communities in the region, Fayette concentrates on residential and rural land uses. With many residents commuting outside the town for work, commercial, and industrial development is limited, and a focus is placed upon utilizing and conserving the natural elements found throughout Fayette.

During the last decade, Fayette has experienced an increase in the amount of land being used for residential purposes. That growth has taken place throughout the town as the population has increased. There has been an increase in the number of subdivisions which is, in turn, increasing the number and- availability of residential lots in Fayette.

As land use has changed over the last 10 years and continues to do so in the future, it is imperative that Fayette develop land use management strategies designed to direct the growth of the Town in order to preserve the rural character of the town and to protect those resources which are sensitive to development. These areas have been discussed in more detail in the previous inventory sections of this plan.

The Existing Land Use Map (updated in 2009) is on the follow page.



### **Existing Land Uses:**

The total area of Fayette is 20,139 acres or about 31.5 square miles. The existing land uses in Fayette are shown on the Existing Land Use Map at the end of this Section. Previous sections of this plan, including Housing, Agriculture and Forest Resources, Critical Natural Resources, Water Resources and Recreation also address specific issues of land use.

### 1. Open Space

There is a huge amount of open space, farmland and forest land throughout Fayette that has remained undeveloped, approximately 17,046 acres. Some of this land (5,085 acres) has been protected to a degree by registration under the Tree Growth Tax Law Program. Of the 4,429 acres of farmland in town about 900 acres are considered as prime by National standards and none is registered under the Farm and Open Space Tax Law Program.

### 2. Kennebec Land Trust

The Kennebec Land Trust has continued to invest in conservation efforts throughout Fayette. Current Kennebec Land Trust properties include David Pond Woodland Conservation Area, Echo Lake Watershed Preserve (304 acres), Matthews Wildlife Habitat, Meadow Brook and Sturtevant Farm Conservation Areas (327 acres), Parker Pond Headland Preserve (142 acres), and Surry Hill (331 acres).

### 3. Residential and Commercial Development

As profiled on the Land Use Map, residential and commercial areas in Fayette are located throughout town. Many of the commercial land uses are small non-intensive home-based businesses but there are also important summer camp and summer cabin businesses operating adjacent to several of Fayette's scenic lakes. Residential uses are the predominant uses in the community and these areas are spread throughout the town.

### 4. Lakes and Ponds

These areas are, obviously unsuitable for development. Over 2200 acres (3.4 square miles) of Fayette is surface water. This includes David Pond, Echo Lake, Lovejoy Pond, Parker Pond, Hales Pond, Basin Pond, Burgess Pond, Cranberry Pond, Tilton Pond, School House Pond, and Mosher Pond.

# 5. Planning Implications

The existing land use pattern in Fayette is characterized by the mixture of extensive tracts of undeveloped land and open spaces intermixed with residential areas and small commercial uses. Thus far this has worked very well and has posed no threat to the rural character of the town. As Fayette continues to grow and there will be more demand for land for both residential and commercial uses, the currently undeveloped land may come under pressure from development. To avoid the

proliferation of incompatible land uses in various areas of town, proper planning and the establishment of rural areas, resource protection areas and growth areas will be necessary to preserve the rural nature and character of Fayette.

# Changes in Land Use Over the Last 10 Years:

During the last decade, Fayette has experienced a relatively steady amount of residential development. There has not been a significant number of subdivisions during this time. Even though land use and development has remained consistent, it is imperative that Fayette continue to revise and develop land use management strategies designed to maintain the current level of growth. The rural character of the town needs to remain at the core of land use planning and development while also protecting the sensitive resources detailed in previous inventory sections of this plan.

# Natural Areas Posing a Hazard to Development:

There are several types of areas which occur naturally which are either threatened environmentally by development or pose a threat to development itself due to their natural instabilities. Previous sections of this plan have discussed Critical Natural Areas, Flood Plains, Soils, Shorelands, and Wetlands all of which are issues which deal with the interaction between the environment and development.

In addition to these areas already discussed, the primary environmental limitation to development is topography, most specifically the slope or gradient of land. In general, most land use activities encounter serious problems and significant additional construction and maintenance costs when located on slopes greater than 15%. Areas with slopes greater than 20% in the resource protection, shoreland, wetland, or stream protection zones have been designated as a resource protection zone and unsuitable for development. The map at the end of Section VII, Land Use Map shows some of these areas and synthesizes all other natural areas such as flood plains and soils which could threaten, or be threatened by, development.

The soil potential ratings which follow were developed by the Kennebec County Soil and Water Conservation District should be used in conjunction with a detailed soils map when planning new development. A soils map is available from the Kennebec County Soils and Water Conservation District or the U.S. Department of Agriculture Soil Conservation Service. A high rating indicates that the soil is highly suitable for the use designated.

Since slopes from 8 to 20 percent are considered difficult and expensive to build on, future growth and development should be carefully regulated when proposed on these gradients, with careful attention given to accelerated surface water runoff and erosion. Slopes greater than 20 percent are considered as unbuildable gradients and future growth and development of approaching and beyond this degree of slope should be prohibited, including any alteration of the natural vegetative cover. Other natural areas, as discussed elsewhere in this section, should also be regulated to protect both the environment and the development itself.

**Table 6: Soil Potentials by Rating Class for Fayette** 

| Soil Type |  | Dwellings | Roads     | Development |
|-----------|--|-----------|-----------|-------------|
| BkB       | Berkshire fine sandy loam, 3-8% slope                    | high      | high      | high        |
| Во        | Biddeford mucky peat                                     | very low  | very low  | very low    |
| DeB       | Deerfield loamy fine sand, 0-8% slope                    | high      | high      | medium      |
| HkB       | Hinkley gravelly sandy loam, 3-8% slope                  | very high | very high | medium      |
| HkC       | Hinkley gravelly sandy loam. 8-15% slope                 | high      | high      | medium      |
| HrB       | Hollis fine sandy loam, 3-8% slope                       | medium    | high      | medium      |
| HrC       | Hollis fine sandy loam, 8-15% slope                      | 1ow       | medium    | medium      |
| HrD       | Hollis fine sandy loam, 15-25% slope                     | 1ow       | low       | low         |
| HIC       | Hollis Rock outcrop complex, 8-15% slope                 | 1ow       | medium    | medium      |
| PbB       | Paxton fine sandy loam, 3-8% slope                       | high      | high      | high        |
| PbC       | Paxton fine sandy loam, 8-15% slope                      | medium    | medium    | medium      |
| PcC       | Paxton very stony fine sandy loam, 8-15% slope           | medium    | medium    | medium      |
| PdB       | Paxton-Charlton fine sandy loam, 3-8% slope              | high      | high      | high        |
| PdC2      | Paxton-Charlton fine sandy loam, 8-15% slope, eroded     | medium    | medium    | medium      |
| PeB       | Paxton-Charlton very stony fine sandy loam, 3-8% slope   | high      | high      | high        |
| PeC       | Paxton-Charlton very stany fine sandy loam, 8-15% slope  | medium    | medium    | medium      |
| PeD       | Paxton-Charlton very stony fine sandy loam, 15-30% slope | low       | low       | very low    |
| RdA       | Ridgebury very stony fine sandy loam                     | very low  | very low  | very low    |
| Fit       | Rifle mucky peat   | very low  | very low  | very low    |
| ScA       | Scantic silt loam  | very low  | very low  | very low    |
| Sd        | Scarboro mucky peat                                      | very low  | very low  | very low    |
| Го        | Togus fibrous peat                                       | very low  | very low  | very low    |
| WmB       | Windsor loamy sand, 3-8% slope                           | very high | very high | medium      |
| WmC       | Windsor loamy sand, 8-15% slope                          | high      | high      | medium      |
| Wrn0      | Windsor loamy sand, 15-30% slope                         | medium    | medium    | very low    |
| WrB       | Woodbridge fine sandy loam, 3-8 % slope                  | high      | high      | high        |
| WsB       | Woodbridge very stony fine sandy loam, 3-8% slope        | high      | high      | high        |
| WsC       | Woodbridge very stony fine sandy loam, 8-15% slope       | medium    | medium    | medium      |

### **Existing Land Use Controls:**

Fayette's existing land use controls are important tools that guide the Planning Board, Town Manager, and Code Enforcement Officer while also preserving the natural resources found throughout Fayette. These Land Use Controls need to reflect Maine State Statues (specific sections are listed below), however the Fayette Planning Board is responsible for reviewing and updating these ordinances. Over the last decade, some of these ordinances have become cumbersome and restrictive and need to be revised to improve planning efficiency.

# 1. Fayette Land Use Ordinance

- This ordinance was adopted pursuant to Home Rule powers as provided for in Article VIII, Part Second, Subsection 2 of the Maine Constitution, and in Title 30-A, M.R.S.A., Section 3001 et. seq. and pursuant to zoning powers provided for in Title 30-A, M.R.S.A., Section 4352 et. Seq.
- To promote, protect, and facilitate the health, safety; and general welfare of the Fayette residents, and the Town's natural environment.
- To prevent overcrowding, blight, and such nuisance conditions as may be caused by waste and toxic discharge, noise, glare, fumes, smoke, dust, odors, or auto or truck traffic.
- To prevent and control air and water pollution, to protect spawning grounds, fish, aquatic life, bird, and other wildlife habitat, to protect freshwater wetlands and to conserve shore cover, visual and actual points of access to lakes, ponds, and streams.
- To provide for residential development in locations compatible with existing sound land use practices, and in a manner appropriate to the economical provision of community services and utilities.
- To provide for a variety of commercial and industrial uses in a manner appropriate to their location and the economical provision of essential community services and utilities so as to avoid the blight, congestion, and inconvenience caused by inappropriate and poorly located and cited development of commercial and industrial facilities;
- To encourage open space uses, conserve natural beauty and public scenery;
- To control building sites, placement of structures and land uses, to protect buildings and lands from flooding and accelerated erosion, to anticipate and respond to the impacts of development in shoreland areas, and their watersheds.

### 2. Fayette Subdivision Ordinance

This ordinance is designed to promote the orderly growth of the community. The ordinance allows the Planning Board to review proposed subdivisions and to determine that the proposed subdivision does in fact meet the criteria for approval set forth in the ordinance. For a more detailed explanation, this ordinance is

available at the Fayette Town Office. Over the last decade, there has not been a significant number of subdivisions in Fayette.

# 3. Fayette Site Plan Review Ordinance

The substantial development or major change in the uses of land can have a profound impact on the environment and municipal facilities and services. This ordinance is designed to avoid these impacts when they appear to be unreasonable. This ordinance can be used as a guideline for permits of proposed developments.

# 4. Planning Implications

The existence of effective land use controls is necessary in maintaining orderly growth in a town. These ordinances are designed to promote orderly and environmentally sound growth while still enjoying the benefits offered by a growing community. It is recognized that community's administrative capacity adequate to manage its land use regulation program, including planning board and code enforcement officer is minimal. Assistance is available for KVCOG as needed but it limits what the town can achieve via Land use. At the least, the Planning Board should review and revise Fayette's Land Use Controls after this plan goes into effect.

# 7. BUSINESS AND THE ECONOMY

#### **Introduction:**

As with many central Maine communities in recent times, Fayette, broadly speaking, has found economic development challenging. Changes in the both the local and national economy have created a need for towns, once reliant on manufacturing and retail, to broaden and reinvent their economies.

This chapter seeks to describe current conditions, outline Fayette's role in the regional economy, identify the Town's economic development assets, examine visible trends and areas of need, incorporate public sentiment and lay out a direction and strategy to guide the Town's economic development efforts for the foreseeable future.

### **Economic Profile:**

The economy section of the comprehensive plan seeks to describe issues and trends in the economic climate of the community and identify opportunities in public policy to promote the type of economic growth and development that will be in the best interests of the citizens and community. Census data in this section comes primarily from the American Community Survey (ACS), which provides annual estimates in between the traditional census years.

#### **Education: The Foundation of Economic Growth**

The contemporary job market is competitive and demands a high skill level from each worker. The loss of unskilled manufacturing jobs, the growing importance of the global economy, and rapid advances in technology have made education a necessity for today's workforce. The level of educational attainment is a basic measure of the ability of the community to sustain economic growth.

Table 7: Educational Attainment: 2000 to 2017

|  | Fayette | Fayette | Kennebec    | Kennebec    |
|--|---------|---------|-------------|-------------|
|  | 2017    | 2000    | County 2017 | County 2000 |
| Total adults 25 and older                            | 811     | 743     | 86,934      | 79,362      |
| Less than 9 <sup>th</sup> grade                      | 44      | 38      | 3,164       | 4,528       |
|  | (5.4%)  | (5.1%)  | (3.6%)      | (5.7%)      |
| 9 <sup>th</sup> to 12 <sup>th</sup> grade no diploma | 58      | 52      | 4,394       | 7,183       |
|  | (7.2%)  | (7.0%)  | (5.1%)      | (9.1%)      |
| High school graduate                                 | 260     | 283     | 28,978      | 29,882      |
|  | (32.1%) | (38.1%) | (33.3%)     | (37.7%)     |
| Some college, no degree                              | 141     | 165     | 17,998      | 15,143      |
|  | (17.4%) | (22.2%) | (20.7%)     | (19.1%)     |
| Associate degree                                     | 90      | 77      | 9,214       | 6,224       |
|  | (11.1%) | (10.4%) | (10.6%)     | (7.8%)      |
| Bachelor's degree                                    | 135     | 79      | 14,228      | 10,397      |
|  | (16.6%) | (10.6%) | (16.4%)     | (13.1%)     |
| Graduate/professional degree                         | 83      | 49      | 8,958       | 6,005       |
|  | (10.2%) | (6.6%)  | (10.3%)     | (7.6%)      |

Source: 2000 Census, American Community Survey (2017)

According to Table 7, the Town has seen a significant shift regarding its educational attainment since 2000. Both residents with a bachelor's degree and residents with a graduate or professional degree have seen growth. In total, 26.8% of Fayette residents have a bachelor's degree or higher in 2017, compared to just 17.2% of residents in 2000. While Kennebec County has a relatively similar rate of high-end educational attainment, it has seen less growth, up from 20.8% in 2000 to 26.7% in 2017.

However, the number of persons with post-secondary degrees in both Kennebec County and Fayette are lower than most of the New England States. Taken together with the declining number of young persons in the state, problems for new enterprise creation, especially in the

high-tech fields, arise. The shortage of younger workers with advanced degrees will make it difficult to attract new high wage jobs. Strategies to retain young people and attract them back into the state are necessary along with strategies to increase the educational attainment of the existing labor force whenever possible. Much of the task of increasing educational levels falls on the state or the school systems, but some – such as increasing the availability of affordable housing for young people – can be affected at the municipal level.

### **Labor Force and Commuting Patterns:**

Governmentally speaking, available workers are defined as the labor force. The labor force is everyone above 16 years of age who is not retired or disabled. In Fayette, the labor force participation rate is about 60% of the total over-16 population. The roughly 10% decline in the labor force participation rate is probably due to more people retiring. As the table below shows, the labor force is composed of 53.7% men, 46.3% women. The percentage of women in the workforce has grown steadily over the years as women pursue higher levels of education and, in turn, have greater access to jobs and careers.

Table 8: Labor Force Trends 2000 to 2017

|                                | 2000 Census    | 2017 ACS       |
|--------------------------------|----------------|----------------|
| Population 16 years and over   | 823            | 892            |
| Labor force, 16 years and over | 554<br>(67.3%) | 521<br>(58.4%) |
| Total employed persons         | 529<br>(95.5%) | 512<br>(98.3%) |
| Total unemployed persons       | 23<br>(4.2%)   | 9<br>(1.7%)    |
| Total employed males           | 304<br>(55.4%) | 275<br>(53.7%) |
| Total employed females         | 236<br>(44.6%) | 237<br>(46.3%) |

Source: 2000 Census, 2017 ACS

Table 8 shows just 1.7% unemployment in 2017. However, the Census, and more specifically the ACS, is a poor measure of unemployment. The Maine Department of Labor monitors employment by town on a monthly and annual basis. As the chart below shows, after nearly ten years of a steady unemployment rate increase, Fayette's unemployment rate shot up during the 2008 recession, remained above 8% for a few years, then dropped precipitously since. At the close of 2018, the unemployment rate in Fayette stood at 4.1%. That is a strong rate, generally considered to be near full employment, and better than any other time in the past ten years. It also means, however, that there is little additional opportunity for job growth, as nearly all available workers are already employed. New employers would also have trouble drawing workers from outside of town; both Kennebec County and Maine have a lower rate than Fayette.

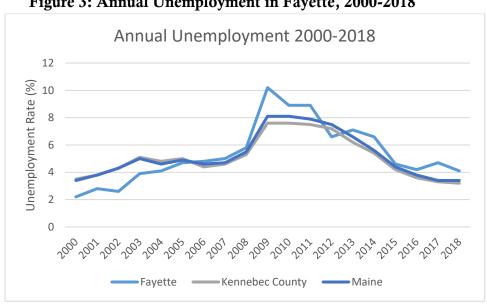


Figure 3: Annual Unemployment in Fayette, 2000-2018

The location of employment is an element of the discussion as well as simply the numbers. Fayette is part of a larger labor market, technically the Farmington LMA. However, most residents of Fayette work in Augusta and Lewiston-Auburn. Unlike prior eras, when residents usually worked in a local business, if not on their own property, only 18 Fayette residents work in Fayette, according to the Census Bureau.

Commuting patterns have implications for the transportation network and income levels (people will drive longer distance for higher wages). The average commute time for a Fayette worker is about 28 minutes and Table 9 below shows the numbers of Fayette residents that work in other towns, while Table 10 shows the towns from which other workers commute to work in Fayette. It's not surprising that Augusta is by far the largest destination of Fayette residents, drawing roughly a quarter of all Fayette workers. Lewiston-Auburn also has a sizable draw of Fayette workers with 58 total. Conversely, the highest portion of Fayette jobs

are serviced by workers from nearby, Wayne which provides 29 workers, compared to Fayette's 18. Readfield and Winthrop also contribute a sizable share of workers. The rest of Fayette's jobs are serviced in low numbers by other nearby towns.

Table 9: Commuting Patterns for Fayette Residents

| Place of Work | Worker<br>s | Place of Work | Worker<br>s |
|---------------|-------------|---------------|-------------|
| Augusta       | 95          | Readfield     | 16          |
| Lewiston      | 33          | Winthrop      | 16          |
| Auburn        | 25          | Bangor        | 14          |
| Fayette       | 18          | Farmington    | 14          |
| Monmouth      | 18          | All others    | 226         |

Source: 2015 US Census Bureau, Center for Economic Studies

Table 10: Commuting Patterns for Persons Working in Fayette

| Place of<br>Residence | Worker<br>s | Place of Residence | Worker<br>s |
|-----------------------|-------------|--------------------|-------------|
|                       |             |                    |             |
| Wayne                 | 29          | Jay                | 4           |
|                       |             |                    |             |
| Fayette               | 18          | Mount Vernon       | 4           |
|                       |             |                    |             |
| Readfield             | 11          | Monmouth           | 3           |
|                       | 9           |                    |             |
| Winthrop              |             | All others         | 44          |

Source: 2015 US Census Bureau, Center for Economic Studies

### Job Profile:

The Census measures workers in several categories, so that we can tell how the workforce is profiled and how it is changing. The first of these is "Occupation." The table below indicates that in Fayette, sales and office occupations are gaining in share mainly at the expense of production, transportation and moving occupations. This is a result in the decline of manufacturing jobs statewide.

Table 11: Employed persons 16 years and Over by Occupation. 2000 to 2017

| projett persons to jeurs unu e v                | or of our part | 0111           |
|---|----------------|----------------|
|   | 2000 Census    | 2017 ACS       |
| Total Employed                                  | 529            | 512            |
| Service Occupations                             | 52<br>(9.8%)   | 41<br>(8.0%)   |
| Natural Resource, construction Occupations      | 90 (17.0%)     | 78<br>(15.2%)  |
| Professional & Management Occupations           | 171<br>(32.3%) | 172<br>(33.6%) |
| Sales & Office Occupations                      | 109<br>(20.6%) | 140<br>(27.3%) |
| Production, Transportation & Moving Occupations | 107<br>(20.2%) | 81<br>(15.8%)  |

Source: 2000 Census, 2017 ACS

The census also classifies workers based on the industrial sector in which residents worked. This doesn't tell us so much about the workers themselves as it does the health of the various industrial sectors.

Between 2000 and 2017, some of the following trends have been marked:

- Jobs in the agricultural and forestry industry have dropped from 28 in 2000 to 8 in 2017.
- Jobs in manufacturing have dropped from 128 to 52, continuing a long term, national trend.
- Jobs in construction have remained steady; 52 in 2000 and 46 in 2017.
- The professional, scientific, and management sector has seen a big jump from 13 to 48.

- Much smaller, but also meaningful gains have been posted by both retail and recreation services; 49 to 63 and 12 to 18, respectively.
- The public administration sector has increased, from 33 in 2000 to 59 in 2017, while educational, health and social services has gained from 106 to 116.

The census also records the type of employer that residents work for. In Fayette, about 71 percent of all workers are in the private sector. Twenty two percent work for public sector entities, while seven percent are self-employed.

# Income as a Measure of Economic Stability:

Building a good economy is all about raising the standard of living of the community. Income levels are a good standard of measurement. Below, Table 12 compares Fayette's income profile over the recent past to that of Kennebec County on average. Table 13 shows how Fayette's median household income compares to neighboring towns.

Table 12: General Income Data for Kennebec County and Fayette

|  | Kennebec<br>2017  | Kennebec<br>2000 | Fayette 2017 | Fayette<br>2000 |
|--|-------------------|------------------|--------------|-----------------|
| Per capita income                        | \$27,336          | \$18,520         | \$31,825     | \$17,903        |
| Median household income                  | \$50,116          | \$36,498         | \$61,667     | \$40,000        |
| Median family income                     | \$65,348          | \$43,814         | \$71,625     | \$46,500        |
| Persons below poverty level              | 16,623<br>(14.1%) | 12,637<br>11.1%  | 98<br>(9.4%) | 98<br>(9.4%)    |
| Persons under 18 below poverty level     | 4,636<br>(20.1%)  | 3,592<br>(13.2%) | 15<br>(9.3%) | 36<br>(14.3%)   |
| Persons 65 and older below poverty level | 2,109<br>(9.9%)   | 1,624<br>(10.2%) | 8<br>(4.0%)  | 9 (8.1%)        |
| Families below poverty level             | 2,844<br>(8.9%)   | 2,655<br>(8.5%)  | 16<br>(4.6%) | 16<br>(5.4%)    |

Source: 2000 Census, 2017 ACS

Fayette's median household income has risen by over \$20,000 since 2000. The median household income grew at a rate (54.2%) greater than that of both Kennebec County (37.3%)

and inflation (42.3%) over this period. Fayette's median family income grew 54% over the period, meaning family incomes grew at the same rate as non-family incomes.

Median household income is the basic measure of income levels. It measures the revenue, from all sources, for all members of a household, with the median being the point at which half of all households earn more and half earn less.

Table 13: 2017 Median Household Income Comparison

| Location           | Median<br>Income | Location        | Median<br>Income |
|--------------------|------------------|-----------------|------------------|
| State of Maine     | \$53,024         | Mount Vernon    | \$53,594         |
| Kennebec<br>County | \$50,116         | Livermore Falls | \$29,868         |
| Fayette            | \$61,667         | Chesterville    | \$41,389         |
| Readfield          | \$74,559         | Winthrop        | \$70,146         |
| Wayne              | \$65,139         | Augusta         | \$40,181         |

Source: 2017 ACS

In western Kennebec County, Fayette, Readfield, Wayne, Mount Vernon, and Winthrop all have household incomes greater than both the county's average and the state's average. Augusta and Livermore Falls (Androscoggin County) are both below Maine's median household income. The source of income helps us to understand how the economy is supported. In Fayette, 367 (71.7%) households earn their primary income through wages, with another 33 (6.4%) self-employed. 174 (40.8%) households receive Social Security and 126 (29.6%) households receive retirement income (some overlap with all three sources). Only 24 (5.6%) households out of 426 get public assistance, although 42 (9.9%) get food stamp/SNAP benefits.

Table 14 shows a breakdown by income cohort. A very small portion of Fayette households have incomes less than \$10,000 per year. Fewer than 10% of Fayette households make less than \$25,000. On the high end, more than 27% of households have total income over \$100,000 per year.

Table 14: 2017 Household Income Ranges

| Income Range         | Households | Income Range           | Households  |
|----------------------|------------|------------------------|-------------|
|                      |            |                        |             |
| Less than \$10,000   | 10 (2.3%)  | \$50,000 to \$74,999   | 140 (32.9%) |
| \$10,000 to \$14,999 | 25 (5.9%)  | \$75,000 to \$99,999   | 51 (12.0%)  |
| \$15,000 to \$24,999 | 5 (1.2%)   | \$100,000 to \$149,999 | 81 (19.0%)  |
| \$25,000 to \$34,999 | 43 (10.1%) | \$150,000 to \$199,999 | 21 (4.9%)   |
| \$35,000 to \$49,999 | 35 (8.2%)  | \$200,000 or more      | 15 (3.5%)   |

Source: 2017 ACS

# Fayette's Role as Regional Employment Center:

Fayette is a limited source of labor for the region with an estimated 475 townspeople working according to 2015 data. As one can see from the table below, only a small fraction of Fayette workers holds jobs in town, with the largest number of workers coming from Wayne. Most local employees come from numerous assorted towns combined. In total there are an estimated 122 people working jobs within the town.

Table 15: Fayette's Role as a Regional Employment Center

| Town of   | Employed   | Working    | Percent   | 2015       |  |
|---|------------|------------|-----------|------------|--|
| Residence   | Workers in | in Fayette | of        | Unemployme |  |
|   | 2015       | in 2015    | Fayette's | nt Rate    |  |
|   |            |            | Employed  |            |  |
| Fayette   | 475        | 18         | 14.8%     | 3.2 %      |  |
| Wayne   | 553        | 29         | 23.8%     | 3.3%       |  |
| Readfield   | 1,375      | 11         | 9.0%      | 2.8%       |  |
| Winthrop  | 3,133      | 9          | 7.4%      | 3.9%       |  |
| Jay   | 621        | 4          | 3.3%      | 3.3%       |  |
| Source: 2015 U.S. Census Bureau, Center for Economic Studies, |            |            |           |            |  |

Where the vast majority of Fayette residents work is illustrated below. The largest destination for work is, unsurprisingly, nearby Augusta with the Lewiston/Auburn market employing a large portion as well. The rest of Fayette workers are employed by various towns throughout the region.

Table 16: Fayette Residents Town of Employment 2015

| Town of Employment                                    | Coming<br>from<br>Fayette in<br>2015        | % of total workers commuting outside town |  |  |  |
|---|---|---|--|--|--|
| Augusta   | 95  | 20.8%                                     |  |  |  |
| Lewiston  | 33  | 7.2%                                      |  |  |  |
| Auburn  | 25  | 5.4%                                      |  |  |  |
| Monmouth  | 18  | 3.9%                                      |  |  |  |
| Readfield   | 16  | 3.5%                                      |  |  |  |
| Employing 13+: Winthrop, Bangor,<br>Farmington, Wayne |   |   |  |  |  |
| SOURCE: 2015 U.                                       | SOURCE: 2015 U.S. Census Bureau, Center for |   |  |  |  |

The average work-related commute for Fayette residents is 28.4 minutes according to US Census Bureau data. This has remained relatively stable since 2010, when the average commute was 27.8 minutes. This would suggest that Fayette residents are largely working in the same geographical areas as they did in 2010 and that, despite advancements in technology, few are transitioning to remote working. Surprisingly, Fayette is part of the Farmington Labor Market Area (LMA) and not the Augusta Micropolitan Area or the Lewiston-Auburn Metropolitan area. As demonstrated above, most Fayette residents work in those two locations. The Farmington LMA currently encompasses the following 31 towns and territories:

Economic Studies,

| Avon                 | Carrabassett<br>Valley      | Central<br>Sorset UT      | Chesterville                | Coplin<br>Plantation |
|----------------------|-----------------------------|---------------------------|-----------------------------|----------------------|
| Dallas<br>Plantation | East Central<br>Franklin UT | Eustis                    | Farmington                  | Fayette              |
| Industry             | Jay                         | Kingfield                 | Livermore                   | Livermore<br>Falls   |
| New<br>Portland      | New Sharon                  | New<br>Vineyard           | North<br>Franklin UT        | Phillips             |
| Rangeley             | Rangeley<br>Plantation      | Sandy River<br>Plantation | South<br>Franklin UT        | Strong               |
| Temple               | Vienna                      | Weld                      | West Central<br>Franklin UT | Wilton               |
| Wyman<br>UT          |                             |                           |                             |                      |

The total labor force in the Farmington LMA, as of 2018, was 17,908, with Fayette comprising only about 3.1% of the workers and the same percent of the employment. At roughly 3% of total LMA labor force supply and employment, it is safe to say that Fayette is a small player on the region's economy.

# **Local Labor Force and Employment:**

According to the 2017 American Community Survey (ACS), Fayette had a civilian labor force of 521. These numbers are based on a statistical estimate performed by the US Census Bureau; Department of Labor numbers are considered more accurate and its civilian labor force estimate for 2017 was 558. The total population of working age (16 years and older) individuals in Fayette is 892 which means that the labor force participation rate for Fayette's working age population is 58.4%. (The Census defines "working-age" as everyone over 16 years of age, regardless of whether they are retired.) That is an average of 1.22 workers for every occupied housing unit in Town.

The recent history of the unemployment rate in Fayette, Maine and the United States is illustrated in the graph below. Fayette's unemployment follows both the statewide and national trends in the economy. The recession, beginning in 2008, exacerbated what was a relatively negative trend in Fayette's unemployment rate. While Fayette was an outlier at just over 2.2% unemployment in 2000, it has recently remained close to the unemployment rate of the United States.

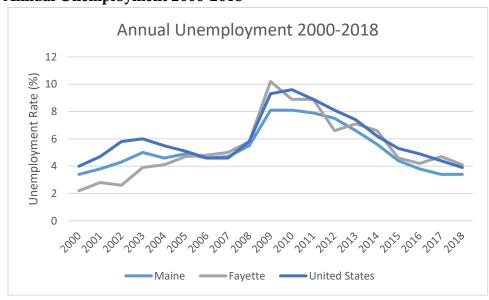


Figure 4: Annual Unemployment 2000-2018

The census categorizes workers by the type of industry they work in (table below) and their occupation (table overleaf). "Industry" refers to the type of business they are employed in and is a good measure of the strength of various industrial sectors. "Occupation" refers to the type of job a worker does, and may indicate trends in education, salary levels, and opportunities for future growth.

Table 17: Industrial Classification of Fayette Workers, 2017

| Industrial Sector                             | Number of<br>Workers | Percent of<br>Workforce |  |
|---|----------------------|-------------------------|--|
| Agriculture, forestry and fisheries           | 8                    | 1.6%                    |  |
| Construction                                  | 46                   | 9.0%                    |  |
| Manufacturing                                 | 52                   | 10.2%                   |  |
| Transportation, Warehousing & Utilities       | 15                   | 2.9%                    |  |
| Wholesale trade                               | 36                   | 7.0%                    |  |
| Retail trade                                  | 63                   | 12.3%                   |  |
| Information Services                          | 13                   | 2.5%                    |  |
| Insurance, Real Estate, Finance               | 15                   | 2.9%                    |  |
| Professional, Scientific, Management          | 48                   | 9.4%                    |  |
| Education and Health care                     | 116                  | 22.7%                   |  |
| Entertainment and recreation services         | 18                   | 3.5%                    |  |
| Other services                                | 23                   | 4.5%                    |  |
| Public Administration                         | 59                   | 11.5%                   |  |
| Source: American Community Survey (2013-2017) |                      |                         |  |

Table 18: Occupation of Fayette Workers, 2017

| OCCUPATION                        | No. of<br>Workers | Percent of<br>Workforce |
|-----------------------------------|-------------------|-------------------------|
| Managerial and Professional       | 172               | 33.6%                   |
| Sales and Administrative          | 140               | 27.3%                   |
| Service Occupations               | 41                | 8.0%                    |
| Natural Resources or Construction | 78                | 15.2%                   |
| Production, Transportation        | 81                | 15.8%                   |

A diversity of employment opportunities available to area residents is reasonable for the community. In 2017, employment in the education and health care industries led the way by a large margin; three other sectors – manufacturing, retail, and public administration – were the next largest groups. This is quite consistent with national trends, where any form of service-based economy is on the rise. With local schools and hospitals in the greater area, an increasing number of jobs in education and health-related occupations are likely to remain available.

Roughly one-quarter of Fayette's workers are in an education or healthcare occupation assuming they work in the local school system or nearby hospitals and health systems. There is a significant amount employed in management and professional positions which are usually the higher salaried jobs. It would be useful to determine which of these occupational categories is changing over time, but the Census Bureau reclassifies the categories every few years to account for new and developing occupations. However, it is important to draw attention to the change in manufacturing jobs over time. According to the 2000 Census, 128 of Fayette's 552-person civilian labor force were employed in the manufacturing industry. This represented 24.2% of Fayette's work force and had the greatest industrial share. In 2017, only 10.2% of Fayette's workers are in manufacturing.

Among Fayette workers, 71.7% are employed in the private sector as wage or salary workers, and another 6.4% are self-employed. A substantial 21.9% are government workers, likely due to the Town's proximity to Augusta.

#### **Local Business:**

The major employers in Fayette are found in the summer camp and summer cabin businesses. There are also a wide range of small home-based businesses which typically employ the owners and possibly one or two additional employees, as demonstrated in the table below.

| Employer Name           | Employer Size   |
|-------------------------|-----------------|
| Archer Electric         |                 |
| Baseline Sustainability |                 |
| Berry Oil Company       |                 |
| Bill Pepper Trucking    |                 |
| Camp Vega               | 200+ (seasonal) |
| Camp Winnebago          | 90 (seasonal)   |
| DR Pepper Timber        |                 |
| Echo Lake Lodge         |                 |
| Fayette Country Store   | 10-19           |
| Flick-a-Tick            |                 |
| Fontaine Real Estate    |                 |

| Foliage Web Design                |     |
|-----------------------------------|-----|
| Gene's Repair                     |     |
| Gigageek                          | 5-9 |
| GP Associates                     |     |
| Home Nest Farm                    |     |
| Jackman Excavation and Trucking   |     |
| J & A Multi-Service               |     |
| JTH Masonry                       |     |
| K & L Builders                    | 3   |
| King's Arrow Company              |     |
| Maggie's Farm                     |     |
| Maine Market Refrigeration        |     |
| Moose Hill Herb & Spice Company   |     |
| Newfangled Solutions              |     |
| Pine Cove Antiques                |     |
| PML Project Managment             |     |
| Steep Hill Farm                   |     |
| Sunrise Sealcoating               |     |
| Tim Pepper & Sons Forest Products |     |
| Velocity Outdoors                 |     |
| Wes Bowen                         |     |
| The Whole Almond                  |     |

The service industries growing up around Fayette's rural and scenic natural resources include Echo Lake Lodge, Camp Vega, Camp Winnebago, Twin Springs, and Home Nest Farm Bed & Breakfast. These businesses are welcome in the Town and there are no known conflicts of compatibility issues which have arisen from their presence. Auto repair shops also operate in Fayette.

Most workers living in Fayette work in other towns in a wide range of occupations and industries. This diversity indicates that the economy of Fayette is not tied to any one industry or business.

Respondents to prior surveys expressed a desire to see additional commercial growth in town and even favored the development of a light industrial park. Fayette lacks a true village center and as such lacks a concentration of commercial activity, whether retail or professional. Most businesses are scattered throughout town, with a noticeable tie to the lakes. Increased growth along Route 17 or the development of an industrial park could aid in Town growth. The rural character of Fayette has always been a major reason behind many residents' decision to live

in Town. Although encouraging large businesses to locate in Town could increase job opportunities, it could also seriously detract from this important characteristic.

Other Significant Employers: Camp Winnebago (90 seasonal), Fayette Central School (~24 employees), the Fayette Country Store, and Maine Market Refrigeration.

Tourism specifically to Fayette is not seen as a huge part of the local economy but the regional and State tourist draw is what Fayette may benefit tangentially from. Additionally some smaller business enterprises, such as home occupations and single-person businesses, can also be found along rural roads.

## **Local Opportunities:**

Opportunities for significant growth may include agriculture, wood products, precision machining, tourism based around the lakes, and other similar industries. It can also be expected that more people will continue to work from home, taking advantage of high-speed internet connections and new technology. As demographic trends suggest, the number of jobs in the education sector may subside or remain stable, but those in the healthcare sector are expected to increase significantly as the baby boomer generation ages.

## **Regional Economic Trends:**

## Traditional Manufacturing

The Augusta and Farmington Labor Market Areas have both experienced the closing of traditional manufacturing facilities over the past twenty years. The Wasau Paper Company mill in Jay/Livermore Falls and the American Tissue Plant in Augusta are examples of the decline of this sector. The demands of a global economy will continue to place pressure upon existing manufacturing operations.

#### The Big Box Retail Trend

The construction of Wal-Marts, Home Depots, and other large retail stores in the region and the state has signaled a major shift in our retail economy. The big box stores, so named for their size and exterior design, are often called category killers because they put similar retail operations out of business, so much so that even businesses in Fayette are affected by Augusta stores. Typically, only small convenience stores or specialty shops seem able to maintain a presence in the face of this level of competition.

## The Lure of the Service Center

Over the past thirty years, the majority of new regional commercial opportunities have located in Augusta or Lewiston/Auburn. This is not limited to the big box sector or traditional

manufacturing. Local services, such as medical, financial, and legal services are centralizing. This service centralization coincided with a shift in the preferences of the general population as more and more peopled moved from the urban core into suburban and rural towns.

## Full Employment

Overall, the state and the Augusta region are experiencing a low unemployment rate. Even lower unemployment rates occur along the coast and the southern portions of the state. Despite manufacturing plant closings and slow job growth, unemployment rates have varied from a low of 2.2% to a high of 10.2% in past years. Some analysts claim that low unemployment can act as a barrier to new company location and creation. Low labor available labor supply scares potential companies away. However, some analysts argue that the reverse is true. Companies may choose to move to an area with low unemployment because they know that they can outcompete existing employers on wages and lure new workers with relatively cheap housing.

## **Service Sector Analysis:**

A number of Fayette businesses provide critical services to people in the region.

Education, accounting, auto repair, engineering, legal services, computer support and repair, construction, banking, insurance, surveying, hair and beauty salons, and health and fitness services

## **Economic Development Strategy:**

The town has general goals and priorities to improve the community and as a result, provide new employment opportunities, improve and broaden its tax base and improve the general economy of the town and the region. Some specific initiatives include:

-Broadband initiative, Events at Kents Hill, Health/Wellness center, weddings, co-working space, municipal solar development.

As a general rule Fayette certainly supports the efforts of regional economic development plans, in particular the Comprehensive Economic Development Strategy (CEDS) that is updated every five years by KVCOG. This document has seven general economic goals that can be measured against data metrics.

## **Prospects for New Businesses and Services:**

Important questions that must be addressed are what commercial and/or services are needed or desired to serve the community and what needs are not currently being served by local and regional commercial enterprises?

These questions need to be examined with awareness of existing market realities. Fayette will almost certainly remain a residential community whose character is defined by the surrounding lakes. The community can, however, develop economically with a mix of local

and regional services in a way that respects and enhances its character, especially in terms of the environment and water quality.

## Economic strengths of the community:

- The Town is close to both the Augusta and Lewiston-Auburn economic centers. Stable employment from these two regions is a great strength.
- The Town has easy access to Augusta, Farmington, and Lewiston-Auburn, which provide regional services not found in Fayette.
- We have a well-educated and trained workforce.
- The town has a reasonable tax rate (Mil Rate: 18.75).
- Echo Lake, Parker Pond, and the rural countryside offer an attractive economic potential.
- Cultural opportunities are available nearby. Portland, the mountains, and the coast are all around an hour from Fayette.
- The school system is highly regarded and attracts many families into the community.
- Strong Community Involvement

#### Economic weaknesses of the community:

- The Town lacks a significant supply of workers.
- Neighboring communities are both closer to regional centers and provide many of the same amenities as Fayette.
- The town lacks designated village but has designated growth districts.
- Internet, Transportation

## **Projections and Land Use Implications:**

It is difficult to do commercial and industrial projections with any degree of accuracy, but it is critical for the community to be clear about the type of growth it desires and have appropriate locations available to accommodate such growth.

## 8. HOUSING

## Fayette's Housing: Supply and Demand

The purpose of housing is to provide a safe, secure, and protected place for its residents. A place that allows its inhabitants to survive in a world of ever-changing weather and climate. While this true purpose of housing is universally common, the way in which housing is consumed is universally unique.

In the United States, for instance, homes are, when compared to most of the world, large and space consuming. They are also likely to house fewer people than many other countries. In the United States this number, known as the average household size, has dropped considerably since the 1960's. Average household size is the number linking the population with the demand for housing. In other words, if all other factors are held constant, it will take more homes to house a community with a lower average household size than another similarly populated community with a greater average household size. Thus, if all other factors remain constant, as the average household size decreases, the demand for housing increases. Almost all social and economic factors favor smaller households – more independent living among youth and elderly, smaller families, and more single-parent families. As the chart below shows, the average number of persons in a Fayette household has been shrinking steadily and has perhaps bottomed out for the time being.

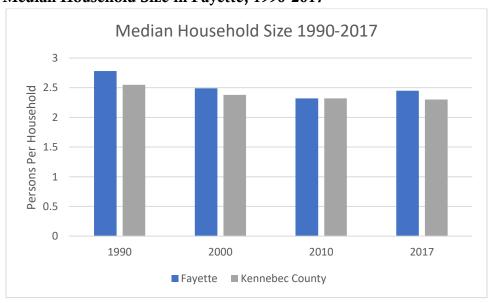


Figure 5: Median Household Size in Fayette, 1990-2017

Source: 1990, 2000 US Census & 2010, 2017 ACS

What does this mean for Fayette's housing demand? In short, fewer persons per household means more housing is needed for the same population. In 1990, the average household in Fayette contained 2.78 persons and the Town had just 284 occupied housing units. From 1990 to 2017, the Town's population grew by 189 people and now contains 426 occupied households. This means that over that nearly 30-year period, about 5 new homes were built every year. Using the 2017 average household size of 2.45 persons in Fayette, just 77 new housing units would have covered the population increase. Instead, the total increase in occupied housing units was 142. Overall, this indicates a notable decline in household size and possible increase in housing vacancies.

Table 19: Fayette Household Distribution

|                   |     | Fayette Household Size Distribution |      |       |      |       |     |       |  |  |
|-------------------|-----|-------------------------------------|------|-------|------|-------|-----|-------|--|--|
|                   | 19  | 90                                  | 2000 |       | 2010 |       | 20  | 17    |  |  |
| One Person        | 42  | 14.8%                               | 88   | 21.1% | 123  | 25.1% | 61  | 14.3% |  |  |
| Two Persons       | 139 | 48.9%                               | 167  | 40.0% | 209  | 42.6% | 221 | 51.9% |  |  |
| Three Persons     | 55  | 19.4%                               | 68   | 16.3% | 84   | 17.1% | 77  | 18.1% |  |  |
| Four Persons      | 50  | 17.6%                               | 66   | 15.8% | 43   | 8.8%  | 48  | 11.3% |  |  |
| Five Persons      | 16  | 5.6%                                | 21   | 5.0%  | 20   | 4.1%  | 17  | 4.0%  |  |  |
| 6 or More Persons | 10  | 3.5%                                | 7    | 1.7%  | 12   | 2.4%  | 2   | 0.5%  |  |  |
| Totals            | 284 |                                     | 417  |       | 491  |       | 426 |       |  |  |

Source: 1990, 2000 US Census & 2010, 2017 ACS

Of the 426 households in 2017, 345 of them (81%) were families. The average family size was 2.59 and 302 of Fayette's families (88%%) were traditional husband and wife families. Just 34 (8%) households are single-mother families. Another 61 households (14%%) were single-person households. In 23 of these single-person households, the single occupant was over 65 years old. The table below illustrates changes in Fayette's housing supply since 2000. Overall, the supply of housing has grown by just 13%. Kennebec County's housing stock grew by 10% during this same timeframe. The form of dwellings has remained relatively unchanged. Traditional, site-built homes still account for more than 80% of all Fayette housing stock.

Table 20: Fayette Housing Stock, 2010-2017

|              | Fayette |       |     |       | Kennebec County |       |        |       |        |       |        |       |
|--------------|---------|-------|-----|-------|-----------------|-------|--------|-------|--------|-------|--------|-------|
|              | 20      | 00    | 201 | .0    | 20              | 17    | 20     | 00    | 20     | 10    | 20:    | 17    |
| 1 Unit       | 590     | 85.5% | 747 | 87.5% | 691             | 88.5% | 37,036 | 65.7% | 41,068 | 68.0% | 43,620 | 70.1% |
| 2 Units      | 4       | 0.6%  | 29  | 3.4%  | 7               | 0.9%  | 4,126  | 7.3%  | 3,992  | 6.6%  | 3,423  | 5.5%  |
| 3 or 4 Units | 2       | 0.3%  | 0   | 0.0%  | 0               | 0.0%  | 3,450  | 6.1%  | 3,356  | 5.6%  | 3,639  | 5.8%  |
| 5+ Units     | 2       | 0.3%  | 0   | 0.0%  | 0               | 0.0%  | 5,431  | 9.6%  | 6,110  | 10.1% | 6,234  | 10.0% |
| Mobile Home  | 90      | 13.0% | 78  | 9.1%  | 83              | 10.6% | 6,250  | 11.1% | 5,871  | 9.7%  | 5,939  | 9.5%  |
| Total Units  | 690     |       | 854 |       | 781             |       | 56,364 |       | 60,403 |       | 62,225 |       |

Source: 2000 US Census & 2010, 2017 ACS

Multi-family buildings are not a large part of Fayette's housing stock, especially when compared to more urbanized towns. According to the ACS, Fayette has zero developments that contain 3 or more units. Accessory dwelling units are uncommon in Fayette, but with the number of large homes on large lots and the need for affordable housing, there is potential for accessory dwelling unit development, especially in the form of conversions.

## **Seasonality:**

Due to the Town's many lakes and ponds and its well-established summer camps, seasonal population swings in Fayette are very common. Compared to the rest of Kennebec County, Fayette experiences a greater seasonal population fluctuation. The 2017 seasonal unit rate of 36.1% is 257% greater than Kennebec County's seasonal unit rate of 10.1%. This may make the seasonal population fluctuation an issue in Fayette. However, very few seasonal units were added since 1980 and the seasonal nature of Fayette's residents has surely become an anticipated way of life.

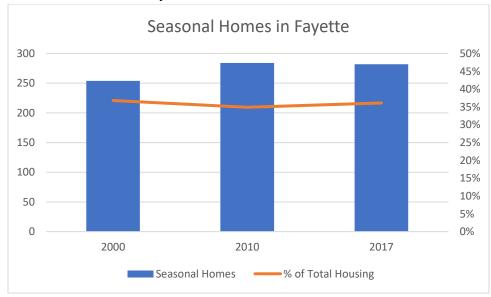


Figure 6: Seasonal Homes in Fayette

Source: 2000 US Census & 2010, 2017 ACS

Seasonal homes have long been part of the housing stock in Fayette. There was a great period of summer camp development from 1970 through 1990. There are currently 282 camps in town, located mostly on the shores of the lakes and ponds. Very few new seasonal camps are being built, or at least being identified as such. According to the Census, Fayette had 254 seasonal units in 2000 and 284 seasonal units in 2010. It appears as though seasonal development has leveled off. In much of Maine existing camps are being converted to year-round living quarters. Camp conversions, besides increasing impacts on the lakes, can increase public service demands without new tax base to support it.

## **Housing Location Trends:**

Fayette's character and identity are largely defined by its rural, agricultural countryside and waterbodies that dot the landscape. This character does not currently appear threatened by large-scale development as Fayette has retained much of its undeveloped land. However, national and regional development over the past 40 years has been marked by sprawl. Large stores with large parking lots have been built on even larger lots, consuming valuable land and resources. What were once small towns on the urban periphery have blossomed into large centers of commerce. Fayette has avoided commercial sprawl, but housing sprawl could become a concern.

## **Housing Conditions:**

The 2017 ACS indicates that 100% of Fayette's occupied housing units met the standard criteria for complete kitchen and plumbing facilities. In 2000, 97.6% of the Town's occupied housing units had both complete kitchen and plumbing facilities. The age of housing structures can often be used as an indicator of housing condition as well. While some old homes are structurally very sound, they may have inadequate wiring, inefficient insulation, or contain hazardous materials like lead paint. Homes built in the 1960's and 1970's tend to have inadequate insulation, whereas homes built more recently have mostly conformed to modern building code requirements. In Fayette, 290 houses were built prior to the start of World War II (15.8% of all occupied housing stock). In Kennebec County, 23.9% of all homes were built before WWII. 41.3% of Fayette's occupied housing units (285 homes) were built after 1980; in Kennebec County, that figure is 41.1%.

Table 21: Age of Housing Units in Fayette

| Year Structure<br>Was Built | #   | Percent of total |
|-----------------------------|-----|------------------|
| 1939 or earlier             | 109 | 15.8%            |
| 1940-1949                   | 24  | 3.5%             |
| 1950-1959                   | 35  | 5.1%             |
| 1960-1969                   | 70  | 10.1%            |
| 1970-1979                   | 167 | 24.2%            |
| 1980-1989                   | 129 | 18.7%            |
| 1990-1999                   | 143 | 20.7%            |
| 2000                        | 13  | 1.9%             |

## Price and Affordability:

The State's growth management goal for affordable housing states that ten percent of new housing should be affordable to households making less than 80% of the median household income. The towns are left to decide whether that ten percent is composed of stick-built homes, mobile homes, rentals, housing for the elderly, or some combination of type.

The determination of whether housing is affordable naturally begins with a discussion of cost. The census provides very good data regarding price of housing (see table below). This price is determined by owners' estimates of value. It does not necessarily reflect actual recorded sales prices. According to the Census, the median value of owner-occupied housing in 2000 was \$95,300. In 2017, that value increased to \$157,200. The rise in property values since 2000 was 65%, a substantial increase considering the 42% inflation rate and the dip in home prices due to the recession. What is especially noticeable over the past 17 years is the increase in higher priced properties. In 2000, just 13 properties were valued at, or above, \$200,000 with 0 homes valued at or above \$300,000. In 2017, 125 properties in Fayette are valued at, or above, \$200,000 with 40 of those at or above \$300,000. This is presumably attributable to more growth and higher valuations of the waterfront properties.

Table 22: Value of Owner-Occupied Housing Units, 2000-2017

|  | 2000  | 2000 %   | 2017      | 2017 %   |  |  |  |
|--|---|----------|-----------|----------|--|--|--|
|  |   | of Total |           | of Total |  |  |  |
| Median Value of Specified <sup>2</sup> | \$95,300  |          | \$157,200 |          |  |  |  |
| Housing Units                          |   |          |           |          |  |  |  |
| Number of Units Valued                 |   |          |           |          |  |  |  |
| at:                                    | 12  | 5.3%     | 37        | 9.2%     |  |  |  |
| Less Than \$50,000                     | 109   | 48.4%    | 60        | 14.9%    |  |  |  |
| \$50,000 - \$99,999                    | 63  | 28.0%    | 91        | 22.6%    |  |  |  |
| \$100,000 - \$149,999                  | 28  | 12.4%    | 90        | 22.3%    |  |  |  |
| \$150,000 - \$199,999                  | 13  | 5.8%     | 85        | 21.1%    |  |  |  |
| \$200,000 - \$299,999                  | 0   | 0.0%     | 33        | 8.2%     |  |  |  |
| \$300,000 - \$499,999                  | 0   | 0.0%     | 7         | 1.7%     |  |  |  |
| \$500,000 or more                      |   |          |           |          |  |  |  |
| SOURCE: 2000 U                         | SOURCE: 2000 U.S. Census & 2017ACS 5-Year Estimates |          |           |          |  |  |  |

The Maine State Housing Authority (MSHA) tracks actual annual sales data and publishes the records for common use. According to MSHA, the median price from actual home sales in Fayette in 2017 was \$206,500 as shown below.

Table 23: Median Price Actual Home Sales in Fayette, 2017

|                 | Median Income | Median Home Price | Percent Unable to Afford<br>Median Home |
|-----------------|---------------|-------------------|---|
| Fayette         | \$64,773      | \$206,500         | 46.7%                                   |
| Readfield       | \$72,358      | \$205,000         | 42.3%                                   |
| Wayne           | \$68,592      | \$210,000         | 45.0%                                   |
| Livermore Falls | \$45,218      | \$67,000          | 22.6%                                   |
| Mt. Vernon      | \$58,862      | \$207,500         | 53.5%                                   |
| Manchester      | \$73,125      | \$193,000         | 39.2%                                   |
| Winthrop        | \$64,493      | \$189,450         | 45.1%                                   |
| Augusta         | \$46,621      | \$140,000         | 48.4%                                   |
| Kennebec County | \$53,901      | \$160,000         | 45.7%                                   |

Source: Maine State Housing Authority

Furthermore, the median household income reported by the MSHA in 2017 was \$64,773, setting the 80% of median income affordability threshold at \$51,818. MSHA produces home affordability figures at various income levels and factors in interest rates, municipal tax rates, and other associated costs like insurance. They use the general rule of thumb that a household should spend no more than 28 percent of its gross monthly income on housing costs. According to MSHA, in order to afford a median priced home in Fayette, the homeowner would need to earn \$62,372 per year (see below). The required income is less than the median income, which was not the case in 1988. Housing, in theory, has become more affordable in Fayette in the past 30 years.

Table 24: Housing Prices Compared, 1998 and 2018

|   | 1988     | 2018      |
|---|----------|-----------|
| Median Family Income                          | \$29,200 | \$64,773  |
| Income Necessary to Afford Median Priced Home | \$31,825 | \$62,372  |
| Median Purchase Price                         | \$68,000 | \$206,500 |

Source: USM Institute for Real Estate Research and Education, Maine State Housing Authority 2018

Any household earning the median income should be able to afford a home in Town. However, the US Census estimates that more than 100 Fayette households earned less than \$50,000 in 2017. In other words, those 102 Fayette households, if buying a home today, would be unable to afford one. MSHA also estimates the ability of local households to afford median priced homes. They estimate that 46.7% of Fayette households are unable to afford the median priced home in Town.

#### Rentals:

Fayette lacks a sizable renter population and the below table details the limited changes between 2000 and 2017 in both the cost and affordability of rentals in Fayette. The median rent charged increased by a staggering 95.6%, a rate far greater than both inflation and home value appreciation. Units with a cash rent of less than \$500 per month effectively left

the market. Rentals in this range were commonplace in 2010. Most notably, however, is the rental vacancy rate. In 2000, there was a 10.3% rental vacancy rate. By 2010, that number decreased significantly to 1.2%. Fayette has a current rental vacancy rate of 0.0%, indicating that Fayette is underserved in the rental market.

Table 24: Cost of Renter-Occupied Housing Units, 2000-2017

|                                   | 2000        | 2010  | 2017    |
|-----------------------------------|-------------|-------|---------|
| Median Monthly Rent               |             |       |         |
| Specified Renter-Occupied Units   | \$575       | \$563 | \$1,125 |
| # of Units With Cash Rent of:     |             |       |         |
| Less than \$500                   | 4           | 23    | 0       |
| \$500 to \$999                    | 10          | 51    | 3       |
| \$1,000 to \$1,499                | 0           | 6     | 7       |
| \$1,500 or more                   | 0           | 3     | 0       |
| Rent as a Percentage of Household |             |       |         |
| income:                           | 2           | 10    | 0       |
| Less than 20 percent              | 10          | 46    | 7       |
| 20 – 30 percent                   | 2           | 4     | 3       |
| 30 percent or more                |             |       |         |
| Rental Vacancy Rate               | 10.3%       | 1.2%  | 0.0%    |
| Source: US Census, American Com   | munity Surv | ey    |         |

## Fayette's Place in the Region:

According to the Census, between 2000 and 2017, Fayette's 65% increase in median home value is substantial. According to MSHA, the increase in home value is even greater. MSHA estimates that the median home price in Fayette increased 116.7% between 2000 and 2018. Of the towns in the chart below, only neighbor Mt. Vernon, at a 129.3% increase in median home value (from \$90,500 in 2000 to \$207,500 in 2018), saw a greater appreciation in value. Furthermore, Manchester, which had the greatest median home value in 2000 (\$124,300), experienced the second lowest appreciation (55.3%). Livermore Falls is a true outlier in the group, experiencing negative growth in home values during the same time frame.

**Table 25: Median Home Price Fayette** 

| Median Home Price |           |           |          |  |  |  |  |  |
|-------------------|-----------|-----------|----------|--|--|--|--|--|
|                   | 2000      | 2018      | % Change |  |  |  |  |  |
| Fayette           | \$95,300  | \$206,500 | 116.7%   |  |  |  |  |  |
| Readfield         | \$104,900 | \$205,000 | 95.4%    |  |  |  |  |  |
| Wayne             | \$130,900 | \$210,000 | 60.4%    |  |  |  |  |  |
| Livermore Falls   | \$69,600  | \$67,000  | -3.7%    |  |  |  |  |  |
| Mt. Vernon        | \$90,500  | \$207,500 | 129.3%   |  |  |  |  |  |
| Manchester        | \$124,300 | \$193,000 | 55.3%    |  |  |  |  |  |
| Winthrop          | \$97,300  | \$189,450 | 94.7%    |  |  |  |  |  |
| Augusta           | \$80,500  | \$140,000 | 73.9%    |  |  |  |  |  |
| Kennebec County   | \$87,200  | \$160,000 | 83.5%    |  |  |  |  |  |

Source: 2000 Census, Maine State Housing Authority

Continuing with MSHA numbers, Fayette's median home price is greater than Kennebec County overall. It shares similar values with its other neighboring communities. In 2018, median home values were \$205,000 in Readfield and \$210,000 in Wayne. The median value of homes in Kennebec County was \$160,000.

After looking at Fayette's median home values and median income level, one may assume that, when compared to its neighbors, it is just as affordable. However, just 12.5% of Fayette households spend more than 30% of their income on housing, as illustrated below.

Table 26: Households with Mortgage Spending 30% or More Monthly Income on Housing

| Households with Mortgage Spending 30% or More of Income Per Month on Housing |       |       |          |  |  |  |  |  |
|--|-------|-------|----------|--|--|--|--|--|
|  | 2000  | 2017  | % Change |  |  |  |  |  |
| Fayette  | 23.1% | 12.5% | -45.9%   |  |  |  |  |  |
| Readfield  | 14.4% | 18.1% | 25.7%    |  |  |  |  |  |
| Wayne  | 23.7% | 26.5% | 11.8%    |  |  |  |  |  |
| Livermore Falls  | 21.9% | 52.4% | 139.3%   |  |  |  |  |  |
| Mt. Vernon   | 21.1% | 36.6% | 73.5%    |  |  |  |  |  |
| Manchester   | 20.0% | 24.6% | 23.0%    |  |  |  |  |  |
| Winthrop   | 19.2% | 17.7% | -7.8%    |  |  |  |  |  |
| Augusta  | 17.5% | 27.2% | 55.4%    |  |  |  |  |  |
| Kennebec County  | 18.3% | 23.6% | 29.0%    |  |  |  |  |  |

Source: 2000 US Census & 2017 ACS

In fact, the 12.5% of Fayette residents that spend 30% or more of their income on housing is the lowest rate in the region and represents a 45.9% reduction since 2000. Fayette and Winthrop were the only towns that saw a reduction in this rate. Readfield is the only neighboring town with a similar rate (18.1%). It should be noted, however, that the lack of a rental market may skew the appearance of housing affordability in town.

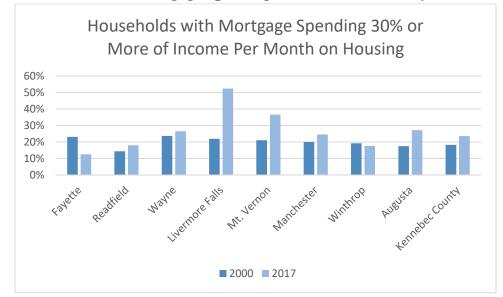


Figure 7: Households with Mortgage Spending 30% or more Monthly Income on Housing

Source: 2000 US Census & 2017 ACS

Provision of affordable housing options are assisted by MSHA programs. MSHA provides some state and federal options for buyers and renters. There is no known subsidized rental housing complexes in Fayette but this has also become a much bigger issue in the region and statewide with efforts occurring via KVCOG and State agencies to strategize for creating more affordable housing opportunities. Fayette should continue to support these efforts where possible.

## **Projections:**

Referring to the population projections in the Community Profile, it is difficult to anticipate much demand, if any, for housing. The US Census Bureau believes that Fayette has experienced negative growth since 2010. KVCOG, however, anticipates Fayette's 2030 population growing to around 1,300 residents. The 256 new residents would, using 2017's average household size, require around 100 new homes. However, that does account for the trending decline in household size. Any significant reduction in household size will add to the demand for new housing.

Fayette's average household size will not shrink indefinitely, and it has recently slowed and even ticked back up. Housing projections, therefore, need to take this factor into account. If we safely assume that the average household size will shrink another five percent over the next fifteen years, the average will drop to 2.33 persons per household. To house the roughly 1,300 residents, the Town would need to contain 558 occupied households. Barring

any unforeseen incident that greatly reduces the Fayette housing stock, this number is easily attainable.

Contrastingly, the Office of the State Economist project's Fayette's population in 2036 to be 1,148. This flat growth would require 44 new housing units, assuming a median household size of 2.33 persons. This would require just 2.5 new homes per year.

Any existing and future Land use Standards for the town should be tailored as to not prevent the development of affordable type housing including the dimensional lot requirements for smaller and multi-units as well as the allowance of accessory apartments and where appropriate, mobile homes.

## 9. TRANSPORTATION

As a rural town, Fayette depends heavily on its transportation system, both for local travel and to access jobs and services throughout the region. This chapter of the plan describes Fayette's transportation assets and deficiencies and provides general recommendations for meeting the existing and future needs of our community.

## The Highway System:

## Classification and Condition:

The public highway system is the primary – almost exclusive – carrier of transportation in Fayette. At over \$1 million per mile for a paved road, the highway system represents a major asset. It is essential that we plan to preserve this asset. The asset can be wasted not just from lack of maintenance, but by management that permits too much traffic and safety hazards. Good planning will prolong the life of our existing system. There are approximately 45 miles of public roadway in Fayette. This excludes private roads which are owned and maintained by non-government entities. The Maine Department of Transportation classifies roads by the role they play in the overall transportation network. The 3 principal classifications are:

**Arterials:** These are the most important travel routes in the State. Arterial Roads are designated for their capacity to carry large volumes of traffic efficiently between commercial or service centers. The DOT has restrictive access rules for arterial roads, to preserve this mobility function. Route 17 was once an arterial but has since been downgraded. There are no arterial roads in Fayette.

**Collectors:** These are the roads that collect and distribute traffic from areas of lower population density onto arterials and service centers. Collectors are further divided into "major" and "minor," depending on the proportions of federal and state money available for maintenance and improvements. Many collectors are sometimes known as "state aid" roads because the state helps pay for maintenance on these roads. In Fayette, Route 17 is a Major Collector and the Chesterville Ridge Road is a Minor Collector.

**Local Roads:** These are the roads that serve primarily for access to adjacent land areas and usually carry low volumes of traffic. In Maine, these roads are the municipalities' responsibility, and are generally referred to as "townways."

Table 27 has a breakdown of Fayette roads and conditions.

| ROAD NAME              | LENGTH | MAINTENANCE | CLASS     | STATUS  |
|------------------------|--------|-------------|-----------|---|
| Asa Hutchinson Rd.     | .90    | Local       | Local     | Alligator cracking, Poor shoulders, Ditching            |
| Baldwin Hill Rd.       | 2.15   | Local       | Local     | Pvmt. Bad; depressions; drainage issues                 |
| Bamford Hill Rd.       | 1.70   | Local       | Local     | State-Aid Rd.   |
| Bamford Pond Rd.       | .80    | Local       | Local     | Shoulders: pvmt.; drainage; paved ditch?                |
| Bog Rd.                | 1.40   | Local       | Local     | Shoulders too wide, Cracking, Ditching                  |
| Campground Rd.         | 1.55   | Local       | Local     | Pvmt. Bad; losing pvmt to erosion on lake side          |
| Charles Ham Rd.        | .15    | Local       | Local     | NTB; some ditching; gabions failing; bad @ cemetery     |
| Chesterville Ridge RD. | 2.05   | State       | Collector | Ditching, Poor Shoulders, SW issue                      |
| Clyde Wells Rd.        | .08    | Local       | Local     | Poor Shoulders, Ditching,                               |
| East Rd.               | 1.35   | Local       | Local     | Pvmt. Ditching  |
| Echo Lake Rd.          | 2.50   | Local       | Local     | Pvmt. Lifting; no crown; no shoulders; needs ditching   |
| Fayette Corner Rd.     | .20    | Local       | Local     | Poor Shoulders, Ditching, Crack Seal                    |
| Fayette Ridge Rd.      | 1.30   | Local       | Local     | Cracking, Ditching, Settling, No Shoulders              |
| Fulsom Rd.             | .05    | Local       | Local     | Alligator cracking, Poor shoulders, Ditching            |
| Gail Rd.               | .15    | Local       | Local     | Pvmt. Bad; depressions; drainage issues                 |
| Gile Rd.               | 1.00   | Local       | Local     | State-Aid Rd.   |
| Jackman 's Mill Rd.    | .90    | Local       | Local     | Shoulders: pvmt.; drainage; paved ditch?                |
| Limberlost Rd.         | .10    | Local       | Local     | Shoulders too wide, Cracking, Ditching                  |
| Lovejoy Pond Road      | 1.35   | Local       | Local     | Wide shoulder; needs ditching; alligator cracks         |
| Lovejoy Shores Drive   | 1.70   | Local       | Local     | Needs ditching @ beginning; lateral cracks; depressions |
| Maple Lane             | .10    | Local       | Local     | Pvmt. to gravel   |
| Moose Hill Rd.         | .85    | Local       | Local     | Poor shoulders above pvmt.                              |
| Morris Springer Rd.    | .10    | Local       | Local     | Pvmt. Shoulders failing                                 |
| North Rd.              | 1.70   | Local       | Local     | Grading, Ditching, Poor Shoulders                       |
| Norton Rd.             | .80    | Local       | Local     | Shoulder mounded; pvmt. & shoulder dips                 |
| Oak Hill Rd.           | .60    | Local       | Local     | No ditch or mounded; shoulders poor;                    |
| Palmer Rd.             | .30    | Local       | Local     | D/W ; one residence                                     |
| Philip Davis Rd.       | .15    | Local       | Local     | D/W Gravel  |
| Richmond Mill Rd.      | 1.60   | Local       | Local     | NTB   |
| Route 17               | 8.04   | State       | Collector | State Road  |
| Russell Rd.            | .20    | Local       | Local     | Not surveyed  |
| Sandy River Rd.        | 2.70   | Local       | Local     | Shoulders; pvmt. Failing                                |
| South Rd.              | 1.75   | Local       | Local     |   |
| South Rd Ext.          | .45    | Local       | Local     |   |
| Tobin Rd.              | .70    | Local       | Local     |   |
| Tom Surrey Rd.         | .35    | Local       | Local     |   |
| Watson Heights Rd.     | 2.50   | Local       | Local     | No shoulders or ditching; alligator cracks              |
| West Rd.               | .80    | Local       | Local     | No shoulders or ditching; lateral cracks                |
| Total Road Mileage     | 45.12  | 9.74        | Gravel    |   |

**Table 27: Fayette Road Conditions** 

The Major Collector Route 17 is 8.04 miles long in Fayette. The State is responsible for plowing, but the DOT must maintain and improve the road, subject to funding. Only minor pavement improvements have been made over the past several years- the last treatment occurring in 2011.

The Chesterville Ridge Road is 2.05 miles long in Fayette. As Minor Collectors, they are plowed by the Town. Improvements may be made with state funds, but Towns must contribute matching funds. The last pavement on the Chesterville Ridge Road was completed in 2014.

The DOT rates state roads regarding condition, service quality and safety on a scale of A-F. Route 17 and the Chesterville Ridge Road are rated A for pavement condition, although the condition of some bridges and culverts is an issue. As far as service, Route 17 also receives an A while the Chesterville Ridge Road receives a C, mainly because it is posted. Most of Route 17 receives a grade of C for safety, while the portion in proximity of Fayette Central School receives a D. These scores are attributable to the road's crash history. The Chesterville Ridge Road has a safety score of A/B.

DOT road improvements are scheduled as part of the biennial budget adopted by the legislature and are listed in a document known as the Work Plan. The work plan lists projects coming up in the budget cycle, including three years out. Listings for Fayette in the most recent work plan:

- Route 17 shimming between Lovejoy Shores Drive and Pomeroy Hill (2019),
- Chesterville Ridge Road Light capital paving for the entire length (2020).

The town allows the creation of new private roads, usually as part of subdivisions. The current *Subdivision Ordinance* sets out minimum construction standards for private roads proposed to access subdivision lots and requires a maintenance agreement for shared costs at the time of approval. Any road proposed for Town acceptance, including existing roads, must meet the standards in the *Ordinance for Acceptance of New town Roads*.

In a general sense these regulations look at layout of connecting roads etc but might want to be more specific when it comes to subdivision roads (residential or commercial) simply deadending and to allow for expansion to adjacent land and encourage the creation of a network of local streets. A mechanism would be useful to encourage shorter dead-ends resulting in compact and efficient subdivision designs

## **Bridges and Culverts:**

An essential part of the highway system is its bridges. To take the burden of costly bridge repairs of towns, several years ago the legislature changed bridge maintenance responsibility to the DOT. In general, now, all bridges over 10 feet long are inspected and maintained by DOT. If major work is necessary, towns would contribute matching funds.

There is just one bridge in Fayette that falls under the Maintenance schedule of MDOT. The bridge, number 3053, is located at the Echo Lake outlet in Fayette Mills. In accordance with the National Bridge Inspection Standards and MDOT's Bridge Management Coding Guides, the DOT inspects bridges two years and rates them on several criteria, such as the condition of the decking, superstructure, approaches, and channels. A federal scale of 1-100 is called the "sufficiency rating" and is a general measure of the state of the bridge.

The Fayette Mills Bridge has a Federal Sufficiency Rating of 59.1. Built in 1947, and inspected in 2018, the bridge is 45 feet long and has minor section loss in its deck, superstructure, and substructure. According to the DOT, action is required to protect exposed foundations and the bank protection needs minor repairs. Approximately 2,000 vehicles cross the bridge every day.

According to the Maine Stream Habitat Viewer, there are three culverts in town that pose a potential risk to motorists. Two culverts are located along Route 17, between Jackmans Mill Road and Fayette Ridge Road. A third culvert is located on the Chesterville Ridge Road by Mosher Pond. While the culverts are not an immediate threat to road users, significant flooding could cause the culverts to fail, resulting in the delay of emergency services or considerable detours for commuters. Since all three culverts are located on State maintained roads, the DOT is responsible for their repair.

Ecologically speaking, poorly installed, maintained and undersized culverts also pose a threat to aquatic organisms.

#### **Traffic Counts and Considerations:**

Historic traffic count data is recorded and provided by MDOT for several locations throughout Fayette. Traffic counts are expressed in Average Annual Daily Traffic (AADT), which is the average number of vehicles to pass over a counting point in a day. It does not differentiate between cars and trucks. AADT can tell us not only volumes, but which locations people are travelling to, and how that is changing over time.

The most heavily used public road is Route 17, which bisects Town from the northwest to the southeast. The highest traffic volume on Route 17 in 2017 (most recent count) was 1,990

vehicles per day near the intersection with Lovejoy Pond Road. West of the intersection with Lovejoy Pond Road, the traffic volume drops. Near its intersection with Jackmans Mill Road, the AADT on Route 17 was 1,260 in 2017. Surprisingly, the AADT for Route 17 near the intersection with Lovejoy Pond Road was also 1,990 in 1996. The 1996 AADT on Route 17 near the intersection of Jackmans Mill Road was 1,420. These numbers indicate minimal traffic growth over the last 20 years and would indicate little need for any major improvements.

The Chesterville Ridge Road, the other collector road, carries about one-quarter the traffic of 17. Just north of its intersection with 17, the average daily traffic in 2014 was 510. This is increase from 1996, when it was 410. Traffic counts on the Lovejoy Pond Road and the Jackmans Mill Road have both seen slight drops. In 1996, Lovejoy Pond Road had an AADT of 460 just south of Route 17. In 2017 that number dipped to 400. Similarly, Jackmans Mill Road saw its traffic drop from 500 in 1996 to 360 in 2017.

Due to no large scale commercial development there are no particular uses in town that generate noticeable traffic that are points of concern.

The overall use, and consequently stress, on the transportation network has remained steady, if not decreased recently. This would indicate little need for major transportation network improvements.

#### Safety:

The Maine DOT tracks accident data on the highway system. It uses the data to identify high crash locations (HCL). DOT defines an HCL as a roadway intersection or segment which experiences 8 or more accidents in a 3-year period and a Critical Rate Factor (CRF) in excess of 1.00. (The CRF is a comparison of the actual number of accidents compared to the average accident experience for the volume of traffic.)

From 2000 to 2019, the DOT identified three sections of road in Fayette that are high crash locations. The section of Route 17 that runs from the 12 Corners to the Livermore Falls town line had 8 total crashes resulting in 5 injuries. The second highest crash location segment runs along Route 17 from the Twelve Corners intersection to the intersection with Fayette Ridge Road and West Road. This segment had 16 total crashes resulting in 8 injuries. The worst high crash segment, according to overall crash counts, is the portion of Route 17 that runs from the intersection with Oak Hill Road to the intersection with Echo Lake Road. This segment reports 17 total crashes and 7 injuries. The DOT did not identify any intersections as high crash locations since 2010.

## Other Public Ways:

There are other public ways in Fayette, which are not maintained by the Town. The most common of these are camp roads. Camp roads provide access to shorefront property on the town's lakes. The Town is prohibited by law from expending public funds on private roads.

Fayette may have several roads whose status is unclear. Formerly town roads, they have either been abandoned through non-use or formally discontinued by the Town.

From time to time, roads are proposed to be accepted as town ways. This happens most often in the context of subdivisions, but sometimes owners of existing camp roads request that the Town accepts them for maintenance. Fayette has an *Acceptance of New Town Roads Ordinance*, which provides procedures and design standards for roads proposed to be accepted by the Town.

## **Transportation Options:**

## **Public Transportation:**

There are no local public transportation services. The Kennebec Valley Community Action Program has a demand-response service and volunteer drivers to pick up and deliver people with special needs. There are no regularly scheduled routes or pick-ups. Neighbors Driving Neighbors is a volunteer based, non-profit organization operating in the Belgrade Lakes region that provides free transportation for adults to run errands, shop, and receive medical attention.

## **Public Parking:**

From an engineering perspective, all transportation is comprised of "trips," which contain an origin and destination. While the travel part of the trip has traditionally been the responsibility of the public sector, an essential part of the system is storage for vehicles when they are not being used, i.e. parking. In general, parking capacity is supplied by the private sector. The exceptions to this rule are where there is a public facility or where development came into being before the demand for large areas of ground devoted to parking. At times, parking during events at the Fayette Central School creates an issue with overflow onto Route 17. Expansion of parking capabilities at the School are limited, due to the location of the School's leach field. Fayette lacks a downtown area or village center. As a result, the demand for public parking is quite limited. The majority of the Town's events are held at the Fayette Central School, so demand is intermittent but at times intense. The Town also has limiting parking restrictions within the Traffic Ordinance.

## **Environmental Impacts of the Transportation System:**

It must be recognized that the infrastructure that supports the road system has effects on other components of the community. In certain situations, the roads could impact water quality or wildlife, or generate noise or air pollution harmful to the townspeople. The town has not identified any significant wildlife impacts on its road system.

There are several stream crossings, which have to potential to bring wildlife up onto the road, and eleven stream crossings have been formally identified as barriers that pose an issue for passage which cause significant environmental impacts. It is especially important to be aware of these given increased storm projections with a changing climate. Addressing these sites not only conserves local aquatic diversity, but also increases local climate change preparedness. Because of the extent of lake watershed coverage in town and the susceptibility of the entire regional lake system, surface runoff from roads can be a significant issue.

Regarding construction of new roads, Fayette's Land Use Ordinance requires new-road development adhere to guidelines to prevent runoff and drainage into the Town's waterbodies.

## **Issues for the Transportation System:**

Periodically issues arise pertaining to discontinued roads. The Young Road (discontinued) is often a topic of discussion.

## Sidewalks and Footpaths

According to members of the Comprehensive Plan Advisory Committee, there are no formal sidewalks or public walking paths located in the Town of Fayette. The possibility of constructing sidewalks between the Fayette Central School and the Underwood Memorial Library on Route 17 to increase the safety here has been discussed, but no official action has yet been taken.

Sidewalks are not an important concern of Fayette at this time with the exception of between the school and library. However it cannot be denied that pedestrian and bicycle safety in town is poor.

#### **Bicycle Lanes:**

There are currently no sections of designated bike lane within Rome, however there are sections with paved shoulder along some of the roads in town which provide a wider and safer bicycle travel way. Other local roads are used for bike traffic but are not especially safe due to unpaved shoulders and narrow roadways.

There are currently no off-road routes especially identified for bike travel in Rome.

## 10. PUBLIC SERVICES

#### **General Government:**

Fayette's local government is a Town Manager Form of government, where the town manager is the chief executive official, with five selectmen and a legislative town meeting. The Town Manager is assisted by town office staff who engages in the everyday administration of the town and its services. The offices of the town are in the Fayette Town Office, 2589 Main Street. The Town Office building was built in 1982 and houses all functions of municipal government. Though the town office has no meeting room, large meetings often take place at Fayette Central School.

The range of public services offered by the Town is such that no small group of officials could manage them all. In addition to the Board of Selectmen, Budget Committee, School Committee, Planning Board, Election Officials, and Board of Appeals, Fayette citizens are encouraged to: participate on the Comprehensive Plan Committee, serve with the Friends of Starling Hall, volunteer with the snowmobile association, and participate in other local associations.

#### **Public Safety Services:**

Fayette provides comprehensive public safety and health services, including local police, fire protection, and emergency services.

#### **Police Protection:**

Fayette does not have its own police force, but rather, relies on both State and County Police for police protection. The Town does provide additional funding through a rural patrols account to pay the Kennebec County Sheriff's Office for additional patrols with a focus on Fayette.

#### **Fire Protection:**

The Fayette Fire Department operates on a budget of approximately \$50,000 per year. The department consists of roughly 10 members, all volunteers, most of whom work out of town. The department responds to an average of over 100 calls per year, a large percentage of which are medical assistance calls. The number of calls has been increasing gradually over the years. The Department operates out of a three-bay station on Route 17. The Department's vehicle and equipment needs are met through the Town's Fire Capital Fund. The department currently operates: an engine, a 2,200 gallon tanker, a Dodge pickup with a skid package, an ATV with additional tracks for use in the winter, and a new acquired boat. There is a concern

that the engine is over 20 years old and is quickly approaching the end of its useful life. With dwindling staff numbers, future Fire Protection Services should be discussed in case Fayette can no longer provide the service itself.

#### **Emergency Response:**

The Town contract's emergency response service through Winthrop Ambulance Service. Along with Fayette, Winthrop Ambulance serves the towns of Winthrop, Readfield, Wayne, Mt. Vernon, Monmouth, and Manchester. Winthrop Ambulance responds to calls 24 hours a day, 7 days a week, and has a full-time staff of six. The service also has a part-time staff of approximately 40. It currently operates out of the old Winthrop Health Center on Old Western Avenue in Winthrop, approximately 9 miles from Fayette's village. The service station is state of the art and has enough room for 3 crews to live and work in the station simultaneously.

Fayette pays roughly \$20,000 per year for Winthrop Ambulance's service. The Town is required to develop a hazard mitigation plan, consistent with federal, state, and county guidelines.

#### **Public Works:**

The Public Works Department is responsible for maintenance of local roads and other town facilities. The Department shares a location with the Town Office but retains its own facilities. The maintenance building is a 38 foot by 50 foot peer built structure from 1977. It is sits on a concrete slab with a steel frame and corrugated metal roof. The building has three vehicle bays, an office for the Public Works Foreman and limited overhead storage. The building is in generally good condition, though an addition may be needed in the future for the storage of additional equipment.

#### **Road Maintenance:**

The Public Works Department is responsible for maintaining the town ways, including plowing, summer maintenance and road improvement projects. Each year, the Department takes on several miles of hot top overlay, reconstruction, and culvert replacements. The total annual budget for both summer and winter operations of the public works department is approximately \$450,000. Yearly expenditures on road resurfacing are about \$100,000. Additional information on the local road system may be found in the Transportation chapter.

#### **Solid Waste:**

Fayette does not operate its own landfill or transfer station, but instead, has an agreement with Readfield for use of their transfer station. The Readfield Transfer station is well staffed, open four days a week, and has annual household hazardous waste collection, composting facilities, and a single-sort recycling agreement with EcoMaine.

The cost of this service has more than doubled since 2015, due in large part to the fluctuations in the global recycling market. The current cost of this service is approximately \$74,000.

#### **Utilities:**

Fayette does not have a public water or sewage system. Furthermore, the future implementation of a system for either utility is unlikely as Fayette remains rural and sparsely populated.

There is no formal way to dispose of hazardous septic waste apart from private contractors which may lead to an increased chance of pollution and water quality issues in town in the same manner that failing septic systems would.

#### Three-Phase Power:

Fayette has no direct access to three phase power around the major arterials through town as it stops on Route 17 in Readfield. This is a detriment to any possible future development in town as it is essential for certain types of activity.

#### **Communication Infrastructure:**

Broadband internet is provided by Spectrum and Consolidated Communications. According to preliminary data gathering by Connect ME these services cover most of the town (linked to addresses on roads) with the option to achieve more than 25 down / 3 up (Mbps). There are some private road areas that do not achieve this threshold.

A higher level of broadband service will always be a good thing to work for and in 2020 the town was part of a regional study by the consultant of Casco Bay Advisors LLC. It concluded the following:

The Broadband Planning Report (Report) to the West Kennebec Lakes Community Broadband Association (WKLCBA), comprised of the Towns of **Fayette**, Leeds, Mount Vernon, Readfield, Vienna and Wayne (Towns), examining existing high-speed broadband assets within the Town limits, where gaps in coverage may exist, potential solutions and costs to fill those gaps and recommendations for next steps.

The foundation of our research efforts included contacts with each of the land-line based service providers currently serving the Towns and reviewing and incorporating any mapping data provided by the service providers. We then conducted a field audit of every public and private roadway, including long driveways to verify the accuracy of the data provided and to acquire data where sufficiently detailed mapping was not provided. This information was then incorporated into GIS, along with 911 addressing data, parcel data where available and aerial imagery, to facilitate analysis and presentation of the data collected.

| Percentage of Potential<br>Subscribers with access to<br>Charter (Spectrum) cable<br>modem service |     |  |  |  |
|--|-----|--|--|--|
| Fayette  | 9%  |  |  |  |
| Leeds  | 71% |  |  |  |
| Mount Vernon   | 64% |  |  |  |
| Readfield  | 68% |  |  |  |
| Vienna   | 0%  |  |  |  |
| Wayne  | 75% |  |  |  |
| WKLCBA   | 55% |  |  |  |

Our research has determined that 55% of potential subscribers across the WKLCBA study area have access to cable modem service provided by Charter (Spectrum) with minimum advertised download speeds of 100Mbps and minimum advertised upload speeds of 10Mbps, from a high of 75% in the Town of Wayne to the entire community of Vienna with no cable modem service.

| Cons   | olidated ( | Commu | nications       | s - DSL Cove | erage  |       |   |
|--|------------|-------|-----------------|--------------|--------|-------|---|
|  | Fayette    | Leeds | Mount<br>Vernon | Readfield    | Vienna | Wayne | WKLCBA<br>Total<br>without<br>Readfield |
| Total Potential Subscribers per 911 & Imagery Analysis | 825        | 1,121 | 1,141           | 1,320        | 428    | 881   | 4,396                                   |
| No service   | 40         | 0     | 179             | data         | 0      | 271   | 490                                     |
| Percent  | 5%         | 0%    | 16%             | unavailable  | 0%     | 31%   | 11%                                     |
| Less than 10Mbps/1Mbps                                 | 179        | 224   | 133             | data         | 36     | 370   | 942                                     |
| Percent  | 22%        | 20%   | 12%             | unavailable  | 8%     | 42%   | 21%                                     |
| Less than 25Mbps/3Mbps                                 | 685        | 836   | 964             | data         | 383    | 556   | 3,424                                   |
| Percent  | 83%        | 75%   | 84%             | unavailable  | 89%    | 63%   | 78%                                     |

All of the Towns are widely served by lower speed DSL Internet from Consolidated Communications.

Overall, there is no DSL service available to 11% of the study area and 78% of potential DSL subscribers cannot be served by a minimum 25Mbps/3Mbps DSL service.

The Report includes an estimation of the overall cost to extend the Charter (Spectrum) cable modem service to the remaining areas of all six Towns not currently served. The costs range from a low of \$647,550 in Wayne to a **high of \$2,336,400 in Fayette**, although we anticipate the final costs will be lower by negotiation of a cost sharing arrangement with Charter (Spectrum). These figures do not include the cost of extending service from the street to subscribers at the end of driveways longer than approximately 250 feet from the roadway, which is typically borne by the subscriber.

| Total Cost to Extend Charter<br>(Spectrum) cable modem<br>service |             |  |  |  |  |  |
|---|-------------|--|--|--|--|--|
| Fayette   | \$2,336,400 |  |  |  |  |  |
| Leeds   | \$1,039,500 |  |  |  |  |  |
| Mount Vernon  | \$1,560,600 |  |  |  |  |  |
| Readfield   | \$771,300   |  |  |  |  |  |
| Vienna  | \$1,417,050 |  |  |  |  |  |
| Wayne \$647,550   |             |  |  |  |  |  |
| WKLCBA  |             |  |  |  |  |  |

| Total Cost Fiber-to-the-Home Overbuild |              |  |  |  |  |  |  |
|--|--------------|--|--|--|--|--|--|
| Fayette                                | \$3,632,321  |  |  |  |  |  |  |
| Leeds                                  | \$4,308,401  |  |  |  |  |  |  |
| Mount Vernon                           | \$5,116,265  |  |  |  |  |  |  |
| Readfield                              | \$4,654,466  |  |  |  |  |  |  |
| Vienna                                 | \$2,107,102  |  |  |  |  |  |  |
| Wayne                                  | \$3,473,530  |  |  |  |  |  |  |
| WKLCBA                                 | \$23,292,084 |  |  |  |  |  |  |

As an alternative to the existing providers, we have estimated the costs for various options to overbuild both Towns with a new Fiber- to-the-Home (FTTH) network under municipal ownership or in partnership with a service provider. At the high end, the estimated capital costs range from a high of \$5,116,265 for Mount Vernon to a low of \$2,107,102 for Vienna. We believe these costs could potentially be reduced by up to 50% in a partnership arrangement with a willing service provider.

For those currently without access to the Internet at home or who cannot afford to subscribe to the Internet or have their own computer, availability of public computers is critical. The Underwood Library has three publicly available terminals for residents use.

Cellular service is anecdotally problematic with some areas having poor, unreliable or no signal. The town would have to lobby the cellular companies to extend current towns etc. to try and remedy this.

#### **Education:**

## Pre-Kindergarten- 5th Grade

Local students in kindergarten through grade 5 attend the Fayette Central School on Route 17. The school was built in 1996 on the site of the former school which operated from 1960 until 1996. The Fayette Central School is a one story, seven classroom school, with a library and a shared-use cafeteria, gymnasium, and stage. Enrollment for the 2019/2020 school year is 76 students.

## 6th Grade- 12th Grade

Fayette does not operate a middle school or high school. Instead, local students have the option to attend schools in RSU 38, RSU 73, or Winthrop schools. Additionally, students may attend Kents Hill School at the state tuition rate.

There are no current school construction or expansion activities anticipated but if there ever was to be then the opportunity should be examined to promote new residential development around existing and proposed schools.

## **Health Care:**

Ambulance service is provided by Delta Ambulance in Augusta.

While not typically a municipal function, basic medical services are an essential regional service. Fayette is fortunate to have a good level of quality medical services available close by. In Augusta is the Maine General Medical Center with its many services and local offices.

## Convalescent Care and Assisted Living:

Fayette does not have any nursing homes or assisted living facilities located within town, with these services being more available in nearby Waterville and Augusta Areas.

## 11. FISCAL CAPACITY

#### Overview:

Like many towns throughout Maine, Fayette has only a handful of revenue sources with most of the town revenue coming through property taxes. In **2019** (this year is used as a comparison point throughout as records were fully available at the time), property taxes accounted for nearly 80% of the total revenue source. The Town is conscious about growing other revenue sources receiving more grants and contributions over the last five years. As expenses steadily increase, revenue sources are following a steady growth pattern.

Table 28: Fayette Government Expenses, 2018 - 2022

| Municipal Expenditure<br>Budget |             |             |             |             |             |
|---------------------------------|-------------|-------------|-------------|-------------|-------------|
|                                 | 2018        | 2019        | 2020        | 2021        | 2022        |
| General Government              | \$289,628   | \$293,510   | \$303,455   | \$303,455   | \$409,693   |
| Public Safety                   | \$92,220    | \$86,676    | \$88,012    | \$88,012    | \$136,584   |
| Debt Service                    | \$222,908   | \$222,908   | \$215,300   | \$215,300   | \$153,230   |
| Public Works                    | \$437,432   | \$456,990   | \$467,184   | \$467,184   | \$508,961   |
| Capital Reserves                | \$0         | \$20,357    | \$40,000    | \$40,000    | \$100,000   |
| Health Reserve                  | \$15,000    | \$20,000    | \$10,000    | \$10,000    | \$25,000    |
| Solid Waste                     | \$68,500    | \$73,578    | \$73,578    | \$73,578    | \$75,929    |
| Library R&C                     | \$11,428    | \$12,428    | \$12,428    | \$12,428    | \$12,628    |
| Broadband                       | -           | -           | \$5,000     | \$5,000     |             |
| Truck Lease Purchase            |             |             |             |             | \$38,000    |
| TOTALS                          | \$1,137,116 | \$1,186,447 | \$1,214,957 | \$1,214,957 | \$1,460,025 |
|                                 |             |             |             |             |             |
| COUNTY                          | \$163,323   | \$167,037   | \$172,465   | \$197,227   | \$197,373   |
| MUNICIPAL                       | \$737,296   | \$807,049   | \$794,256   | \$794,256   | \$777,600   |
| SCHOOL                          | \$1,733,870 | \$1,993,516 | \$2,051,238 | \$2,074,455 | \$2,084,856 |
| TOTALS                          | \$2,634,489 | \$2,967,602 | \$3,017,959 | \$3,065,938 | \$3,059,829 |
|                                 |             |             |             |             |             |
| Tax Rate Per<br>\$1000          | \$16.50     | \$18.05     | \$18.75     | \$18.85     | \$18.85 EST |

Source: Fayette Annual Audits

Table 29: Fayette Government Revenues, 2017 - 2021

| Governmental Activities Revenues:  Program revenues: | <u>2017</u> | <u>2018</u> | <u>2019</u> | <u>2020</u> | <u>2021</u> |  |
|--|-------------|-------------|-------------|-------------|-------------|--|
| Charges for services                                 | \$11,264    | \$9,834     | \$11,155    | \$12,352    | \$10,765    |  |
| Operating grants and contributions                   | \$119,357   | \$110,234   | ¢142 227    | ¢24F 9F0    | ¢224.960    |  |
| Capital grants and contributions                     | \$102,866   | \$12,584    | \$143,327   | \$215,859   | \$324,869   |  |
| General revenues                                     |             |             |             |             |             |  |
| Property taxes                                       | \$2,489,302 | \$2,644,012 | 2,912,232   | \$3,046,070 | \$3,180,137 |  |
| Excise taxes   | \$219,383   | \$241,570   | \$244,775   | \$242,467   | \$287,990   |  |
| Intergovernmental                                    | \$195,337   | \$179,443   | \$287,318   | \$275,895   | \$160,497   |  |
| Other  | \$28,530    | \$53,058    | \$172,662   | \$111,379   | \$20,958    |  |
| Total Revenues                                       | \$3,166,039 | \$3,250,735 | 3,771,469   | \$3,904,022 | \$3,985,216 |  |

Fayette continues to invest in future generations with significant expenditures on education (58.2% as of 2019 compared with the second expenditure Public Works at 14.3% in 2019). The taxpayers demonstrate a willingness to contribute to growing municipal needs which bolster the community's quality of life. Compared to other municipalities in the region, Fayette's 2019 adjusted tax rate of \$18.75 per thousand dollars of valuation is closer to the medium tax rate.

The Town has a clear accounting and budgeting system in place which makes it very easy to track expenditures by program and line item. This enables town officials and members of the public to readily understand how municipal funds are spent. A summary of expenses and revenues by account for 2018-2019 are shown adjacent. In general, revenues had remained stable through the last few years, but property taxes increased by \$268,220 in FY 2019. The increase in revenues reflects a smaller increase in expenditures.

State Revenue Sharing, which is based on state sales and income tax revenues, decreased significantly as the recession took hold and the Legislature began raiding those program funds. State Revenue Sharing would likely recover if the program was fully funded by the Legislature. There has been a move to increase this amount by a few percent per year to reach a 3% level just recently (2019). Additionally, Fayette uses payments in lieu of taxes (PILOTS) to charge for municipal services. Although Fayette's revenue sources are limited, the town's fund balance continues to grow. The tables overleaf display information about Fayette's tax base. Table 29 displays the reasonable proportion (3 percent) of the Town's tax base that is exempt from taxation. The Town could explore fees in lieu of taxes to recover some support

for especially relevant municipal services (e.g. roads and public safety), there by expanding the towns income.

Table 30: Exempt Real Estate Property, 2019

| State of Maine   | \$51,200      |  |  |
|--|---------------|--|--|
| Public Municipal Corporation   | \$3,869,000   |  |  |
| Literary & Scientific  | \$31,300      |  |  |
| Churches & Parsonages  | \$621,300     |  |  |
| Benevolent and Charitable  | \$29,500      |  |  |
| Fraternal Organizations  | \$0           |  |  |
| Veterans   | \$0           |  |  |
| Other  | \$4,000       |  |  |
| TOTAL EXEMPT PROPERTY  | \$4,984,800   |  |  |
| STATE VALUATION  | \$166,150,000 |  |  |
| PERCENT EXEMPT   | 3%            |  |  |
| SOURCE: Municipal Valuation Return Statistical Summaries, Maine Bureau of Taxation |               |  |  |

Table 31: Fayette 2016-2020 Valuations

| Year | Land         | Buildings    | Total Land &<br>Building | Tax<br>Rate | Total Municipal<br>Valuation | Commitment  |
|------|--------------|--------------|--------------------------|-------------|------------------------------|-------------|
| 2016 | \$88,360,800 | \$71,397,300 | \$159,758,100            | 15.5        | \$160,008,100                | \$2,480,125 |
| 2017 | \$88,756,400 | \$70,652,900 | \$159,409,300            | 16.5        | \$159,666,000                | \$2,634,489 |
| 2018 | \$89,177,000 | \$71,839,600 | \$161,016,600            | 18.05       | \$161,265,100                | \$2,910,837 |
| 2019 | \$89,356,400 | \$72,876,100 | \$162,232,500            | 18.75       | \$162,456,900                | \$3,046,067 |
| 2020 | \$89,393,200 | \$71,677,400 | \$161,070,600            | 18.85       | \$161,297,300                | \$3,040,434 |

SOURCE: Municipal Valuation Return Statistical Summaries, Maine Bureau of Taxation

## **Regional Comparison:**

Compare with surrounding communities and county averages in 2019 (the latest year for which comparative population, valuation, and tax rates are available), Fayette's full value tax rate in 2019 was in the middle at \$18.75 per \$1,000, being above the county average. Fayette's tax rate is lower than Winthrop (\$20.25) and Readfield (\$19.55) but higher than Monmouth (\$17.65) and Wayne (\$17.96). With one of the smaller populations in the region, Fayette's

valuations are certainly lower but has higher per capita valuations and assessments. Maine Bureau of Taxation puts out the Municipal Valuation Return Statistical Summaries annually.

Table 32: Regional Comparisons, 2019

| Jurisdiction   | 2019<br>Population | 2019 State<br>Valuation | Per Capita<br>Valuation | 2019<br>Commitment | Full Value<br>Tax Rate | Per Capita<br>Assessment |  |
|--|--------------------|-------------------------|-------------------------|--------------------|------------------------|--------------------------|--|
| Fayette  | 1,167              | \$166,150,000           | \$142,373.61            | \$3,046,067        | \$18.75                | \$2,610.17               |  |
| Readfield  | 2,548              | \$274,950,000           | \$107,908.16            | \$4,707,538        | \$19.55                | \$1,847.54               |  |
| Winthrop   | 6,043              | \$620,750,000           | \$102,722.16            | \$12,210,354       | \$20.25                | \$2,020.58               |  |
| Monmouth   | 4,223              | \$418,450,000           | \$99,088.33             | \$7,186,389        | \$17.65                | \$1,701.73               |  |
| Wayne  | 1,200              | \$198,800,000           | \$165,666.67            | \$3,268,416        | \$17.96                | \$2,723.68               |  |
| Mount Vernon   | 1,692              | \$251,700,000           | \$148,758.87            | \$4,219,772        | \$17.55                | \$2,493.96               |  |
| Augusta  | 18,640             | \$1,551,300,000         | \$83,224.25             | \$37,995,522       | \$20.97                | \$2,038.39               |  |
| Kennebec<br>County   | 122,181            | \$10,636,100,000        | \$87,052.00             | \$192,211,223      |                        | \$1,573.17               |  |
| SOURCE: Municipal Valuation Return Statistical Summaries, Maine Bureau of Taxation |                    |                         |                         |                    |                        |                          |  |

## **Accounting Practices:**

The Town has its financial records audited annually. The 2019 audit was performed by the firm of Purdy Powers and Co. and includes a detailed description of all Town funds and accounting practices. The report was favorable in its characterization of the Town's approach to financial management. In 2019, the General Fund balance at year-end was calculated at \$1,176,540. This amount satisfies the 3-month expenditure cushion that accountants recommend be kept on-hand, but the Town has done well to maintain a balance to that level.

Table 33: Fayette 2019 Governmental Activities

| Governmental Activities                              | 7.5 | eceivables<br>Due from | I  | Payables<br>Due to | et Internal<br>Balances |
|--|-----|------------------------|----|--------------------|-------------------------|
| General Fund:  |     |                        |    |                    |                         |
| Special Revenue Fund:                                |     |                        |    |                    |                         |
| School Categorical Programs - non-major              | S   | 33,754                 | \$ | -                  |                         |
| School Categorical Programs - Local Entitlement Fund |     | 76,670                 |    | 4                  |                         |
| Keep Me Warm   |     |                        |    | (9,924)            |                         |
|  |     | 110,424                |    | (9,924)            |                         |
| Permanent Funds - Trust Funds:                       |     |                        |    |                    |                         |
| Cemetery   |     | 5,850                  |    | -                  |                         |
|  |     | 116,274                |    | (9,924)            | \$<br>106,350           |
| Special Revenue Fund:                                |     |                        |    | 10,77,210          |                         |
| General Fund:  |     |                        |    |                    |                         |
| School Categorical Programs - non-major              |     |                        |    | (33,754)           |                         |
| School Categorical Programs - Local Entitlement Fund |     |                        |    | (76,670)           |                         |
| Keep Me Warm   | _   | 9,924                  |    |                    |                         |
| Permanent Funds - Trust Funds:                       |     | 9,924                  |    | (110,424)          | (100,500)               |
| General Fund:  |     |                        |    |                    |                         |
| Cemetery   |     | -                      |    | (5,850)            |                         |
|  |     | - 17                   |    | (5,850)            | (5,850)                 |
|  | S   | 126,198                | \$ | (126,198)          | \$<br>-                 |

## **Special Revenue Funds:**

There is identified (in the about table) special revenue funds have been established to hold and account for specially designated resources that are restricted by law or administrative action. Special Revenue Funds are used to account for the proceeds of specific sources (other than major capital projects or expendable trusts) that are legally restricted to expenditures for specific purposes.

## **Capital Project Funds:**

The Town also maintains separate capital project funds which often receive transfers and intergovernmental revenue. The Town maintains a capital equipment replacement plan and funds that plan each year. The Town has a general capital improvement account. More of this is detailed in the Capital Investment Planning Section of this plan.

## **Municipal Debt:**

At year-end of 2019, the Town had \$773,600 in general obligation debt and \$4,853 in capital lease obligations compared to \$1,002,900 and \$9,135, respectively, last year. At year-end, the Town had a net pension liability of \$24,465 compared to \$30,140 in 2018.

The continual reduction in long-term liabilities is related to debt payments in another year in which the Town did not incur new indebtedness.

Long-term liability activity for the year ended June 30, 2019 was as follows:

|                          | Beginning      | Additions    | Reductions | Ending Balance | Amounts ce Due within |
|--------------------------|----------------|--------------|------------|----------------|-----------------------|
|                          | <u>Balance</u> |              |            | <u> </u>       | One Year              |
| General obligation debt  | \$ 1,002,900   | \$ -         | \$ 229,300 | \$ 773,600     | \$ 229,300            |
| Net pension liability    | 30,140         | -            | 5,675      | 24,465         | -                     |
| Capital lease obligation | 9,135          | <del>_</del> | 4,282      | 4,853          | 4,312                 |
| Total                    | \$ 1,042,175   | <u>\$ -</u>  | \$ 239,257 | \$ 802,918     | \$ 233,612            |

At June 30, 2019 long term debt consisted of the following:

2012 Qualified School Construction Bond for a wood pellet boiler for the school with Kennebec Savings Bank, due in annual principal installments of \$12,500, and annual interest installments at varying amounts through July 2030. Interest is stated at 4.75%. The IRS will credit the Town approximately 93% of the interest each year. \$150,000

2016 General Obligation Bond for road construction and the refinancing of the 2010 General Obligation Bond for road construction, with Maine Municipal Bond Bank, due in annual principal installments of \$206,800, and semi-annual interest installments at varying amounts ranging between 0.65% and 2.17% through November 2021. \$543,600

2016 School General Obligation Bond for heating improvements with Maine Municipal Bond Bank, due in annual principal installments of \$10,000 and semi-annual interest installments at varying amounts ranging between 0.91% and 2.25% through November 2027. **\$80,000** 

\$ 773,600

The annual requirements to amortize bonds payable are as follows:

| Year Ended June 30, | <u>Principal</u>  | <u>Interest</u> | <u>Total</u> |
|---------------------|-------------------|-----------------|--------------|
| 2020                | \$ 229,300        | \$ 16,949       | \$ 246,249   |
| 2021                | 229,300           | 12,554          | 241,854      |
| 2022                | 152,500           | 8,404           | 160,904      |
| 2023                | 22,500            | 6,240           | 28,740       |
| 2024                | 22,500            | 5,472           | 27,972       |
| Thereafter          | 117,500           | <u>17,615</u>   | 135,115      |
|                     | <u>\$ 773,600</u> | \$ 67,234       | \$ 840,834   |

## Capital Lease Obligations:

The present value of capital lease obligations and future years' minimum lease payments are as follows:

| Year ending June 30,                              |          |     |
|---|----------|-----|
| 2020  | \$ 4,499 |     |
| 2021  |          | 546 |
|   | 5,045    |     |
| Less amount representing interest (various rates) |          | 192 |
| Obligation under capital leases                   | \$ 4,853 |     |

As of June 30, 2019 the gross amount of fixed assets associated with capital lease obligations was \$286,630 with accumulated depreciation of \$264,906.

All this debt information means that the town is well within the statutory State (105 of total valuation) and Maine Bond Bank recommended limits.

## **Summary and Findings:**

The Comprehensive Plan finds that the Select Board and administration have been doing a good job in managing the budget with the usual uncertainties in state, education, and national conditions. The Town and Select Board is committed to the efficient and cost-effective delivery of public services. The Board continues to review the current mix of public services and develop budget recommendations that protect the provision of essential services, set priorities, and emphasize the need for keeping taxes reasonable. The Town is striving to maintain competitive taxation with respect to the municipal budget and is always seeking innovative and sustainable solutions to that end. They are also committed to limiting the need to incur new public debt by reviewing and updating a multi-year capital plan that addresses the town's need.

# **PART III: GENERAL RECOMMENDATIONS**

This part of the Comprehensive Plan lists general recommendations, in the form of policies and strategies, for each of the elements of the plan. These recommendations are intended to address the issues raised in the review and analysis of the elements in Part II, Community Assessment. The matrix also shows a suggested implementation timing and responsible party.

For this chapter, the implementation priority is divided into near-term, mid-term, long-term, and ongoing:

- "Near-term" is presumed to be activities which can be completed within two years. These are primarily changes to Zoning and other ordinances, and easily-achievable actions.
- "Mid-term" activities will be commenced and/or completed between two and five years after adoption. These consist of lower-priority activities or those which require additional planning or preparation
- "Long-term" activities are those which are more nebulous, and for which the path to implementation has not yet come into focus.
- "Ongoing" is used to identify strategies which are currently in place and should continue.

There are many strategies in the Fayette Comprehensive Plan, ranging from the broad and ongoing to the specific and finite. A list of each strategy, an estimated timeframe for implementation, and the group or person who is primarily responsible appears in the following section.

This Plan is intended to serve as a guide for the Selectboard and Town Manager as they develop annual work plans, for other Town departments as they plan and prioritize their respective work, and for the Planning Board as it considers land use and development requests. Ultimately, the success of the Fayette Comprehensive Plan will be measured by its use during everyday decision-making. Monitoring the Plan's implementation should be an open and ongoing process.

At the least, the Selectboard will conduct an annual review of progress toward meeting the goals in this plan, identify strategies that have been implemented according to the time-line, and establish a work plan that identifies implementation priorities for the coming year.

As this Comprehensive Plan is implemented, the Select Board and Town Manager will evolve monitor progress and identify areas in need of further clarification or modification. Additionally, they will assist the Code Enforcement Officer in drafting amendments to the Town's Land Use Ordinance to assure its compatibility with the Plan. (A joint committee of Planning Board members and Comprehensive Plan Committee members is recommended for this purpose.)

The Committee should also review all future recommended Ordinance changes for compatibility with the Comprehensive Plan.

**Implementation:** The Board of Selectmen for the town will appoint an Implementation Committee. The committee will assist with implementation of the Strategies identified in the Comprehensive Plan. Annually, the plan will be reviewed for implementation progress in the following categories:

- 1. The degree to which the Future Land Use Plan strategies have been implemented.
- 2. Percent of municipal growth-related capital investments that have been directed to growth areas.
- 3. The location and amount of new development in relation to designated growth areas, rural areas, and transition areas.
- 4. The amount of critical natural resource, critical rural, and critical waterfront areas protected through acquisition, easements, or other measures.

If Fayette's evaluation concludes that portions of the current plan and/or its implementation are not effective, the implementation committee will propose changes.

## **HISTORIC RESOURCES:**

Fayette has a wide range of preserved historical resources, not necessarily common in rural Maine. Many Fayette residents feel a strong connection to our valued heritage. There are a number of historic cemeteries, National Register of Historic Places, and pre-historic sites in town.

Goal: To preserve the town's historic and archeological resources for the enjoyment and education of future generations.

1. The Town recognizes the importance of buildings and sites of historic significance and will aid in the development of further historic preservation.

- **1.1** Support the Underwood Library, Starling Hall, and the historical society in efforts to integrate and catalog historical documents etc.
- **1.2** Conduct a comprehensive inventory of historical buildings and resources in Fayette for potential identification and inclusion on local, state, and federal historic listings.
- **1.3-** Support the preservation and maintenance of historical buildings and resources.
- **1.4** Establish a historical marker program for locally identified historical sites and buildings in Fayette.
- **1.5** Support the collection and display of historic papers and other artifacts.
- **1.6** Encourage local residents with potentially historic homes to work with the town to develop suitable recognition of these assets.

Underwood Library, FOSH, Historical Society, short term.

Underwood Library, FOSH, Historical Society, medium term.

Town Manager/ Planning Board/ FOSH/ Historic Society, ongoing

Underwood Library, FOSH, Historical Society, medium term.

Underwood Library, FOSH, Historical Society, ongoing.

Town Manager/ Planning Board/ Historic Society,

|   | 1.7 – Develop and promote general education opportunities for the Town's history.   | ongoing Historical Society, medium term              |
|---|---|--|
| 2. The Town will prevent disturbance of archeological resources by regulating development in areas likely to contain those resources. | <b>2.1</b> – Look into possible ordinance revisions, amendments, and building standards that require applicants to identify and protect archeological resources in sensitive areas. | Planning Board, ongoing                              |
|   | <b>2.2</b> – Make MHPC information and map of areas with high archeological potential widely available.   | Code Enforcement Officer/<br>Town Office, short term |

### **NATURAL RESOURCES:**

Fayette's land and water assets provide a necessary buffer against environmental degradation and support for resource-based economic activity such as forestry and local agriculture. Water-based assets provide a foundation for recreation and tourism, as well as sustaining life. Protection of these assets from over-development is an important function of this Plan.

Goals: To protect Fayette's natural resources, including wetlands, wildlife and fisheries habitat, shoreland, scenic vistas, and unique natural areas and water bodies.

3. Provide strong regulatory protection for critical natural resources, including surface and groundwater, wildlife habitat, and wetlands.

3.1 – Look into the possibility of standards of Land Use Regulation, subdivision, and shoreland zoning ordinances, regarding pollution, erosion control, and preservation of critical natural resources. Update to current practices as necessary and consult with BwH for tools.

|  | 3.2 – Consider protective provisions within any current and future land use ordinances and incorporate maps and information from this plan's relevant section into analysis of protected areas.   | Planning Board, near term         |
|--|---|-----------------------------------|
|  | 3.3 – Consider wellhead protection zone standards.  | Planning Board, near term         |
|  | 3.4 – Educate the public on septic system upkeep.   | CEO, ongoing                      |
|  | 3.5– Provide training for Best Management Practices for Public Works employees and municipal contractors (erosion control, culvert design, etc.).   | Town Manager, near term           |
|  | 3.6 – Make enforcement of all existing and future regulations a high priority.  | CEO, ongoing                      |
|  | 3.7 - Continue to monitor invasive species (both plants and fish) on the lake / pond and provide educational materials at appropriate locations. Utilize volunteer inspection programs.   | All town representatives, ongoing |
| 4. Engage in community-wide and regional management efforts for the Town's principal environmental assets. | 4.1 – Maintain commitment to, and support of, the many local, regional, and state associations and programs that promote lake health (30Mile, Echo Lake, Maine Lakes Society/Lake Smart, etc.).   | Town Manager, Selectmen, ongoing  |
|  | 4.2 – Review and revise the Phosphorous Control standards in town ordinances to enable greater compliance and better results for water quality protection and look to bolster enforcement options. Consider protection provisions within any current and future land use ordinances and incorporate | Planning Board, near term         |

| maps and information from this plans relevant section into analysis of protected areas.  |  |
|--|--|
| 4.3 - Discuss the possibility of greater standards within all current and future Land Use Regulations regarding pollution, erosion control, and preservation of critical natural resources. Update to current practices as necessary. Consider upgrading shoreland zoning to include first order streams and creating conservation easements for sensitive areas, such as riparian zones, wetlands, and shorelines. Incorporate Low Impact Design standards where appropriate. | Planning Board, mid term                 |
| 4.4 – Maintain commitment to, and support of,<br>Kennebec Land Trust and its efforts in town.  | Town Manager, Selectmen, ongoing         |
| 4.5 – Encourage local schools to use the local waterbodies as an educational resource. Encourage public and private educational activities which enhance the understanding of and the aesthetic appreciation of the Town's water resources.  | Town Manager, School<br>Board, near term |
| 4.6 – Provide landowner education for protection of critical natural resources.  | Town Staff, near term                    |
| 4.7 – Cooperate with surrounding towns and regional organizations to protect the water quality of area lakes and ponds.  | Selectmen, Planning Board, CEO, ongoing  |
| 4.8 – Form a natural resources protection committee.   | Town Manager, Selectmen, medium term     |

| AGRICULTURE AND FORESTRY RES  | SOURCES:  | <u> </u>                             |  |
|---|---|--------------------------------------|--|
| Like much of Maine, natural resource-based industry was Fayette's first form of economic development, and combined with farming, provides jobs and income for many Fayette households. In addition, forest and agriculture land provides many other benefits, whether environmental or municipal. |   |                                      |  |
| <b>Goal:</b> To protect its rural character, the Toand productive forest land.  | <b>Goal:</b> To protect its rural character, the Town of Fayette should actively encourage the conservation of significant farmland and productive forest land.   |                                      |  |
| 5. The Town will consider farming and its infrastructure a valuable part of its economic base. Agriculture will be encouraged and supported to the same extent as other businesses.   | 5.1 – Incorporate commercial agriculture into the Town's commercial and industrial development efforts through planning for incentives such as tax credits, business promotion, and financial assistance. | Town Manager, near term              |  |
|   | 5.2 – The Town should promote local foods and value-added industry through support of local farmers, farmers markets and incentives for related businesses.   | Town Manager, ongoing                |  |
|   | 5.3 – The Town will review the LUO and subdivision ordinance to ensure they are farm friendly and propose changes/amendments where applicable.  | Planning Board, Selectmen, near term |  |
| 6. The Town recognizes the importance of land as a prospective agricultural base. Identification of prime farm soils will help to preserve this base.   | 6.1 – Work with Maine Farmland Trust, local land trusts and other programs which offer conservation / agricultural easements and similar programs to preserve valuable farmland.                          | Town Manager, Selectmen, ongoing     |  |

|  | 6.2 – Require identification of prime farmland soils on any subdivision plans.   | Planning Board, near term          |
|--|--|------------------------------------|
| 7. The Town will encourage the management of forest land for sustainable yields and multiple uses. | 7.1 – The Town will review the LUO and subdivision ordinance to ensure they meet the current best practices of forestry. | Planning Board, Selectmen, ongoing |
|  | 7.2 – The Town will adopt statewide standards for timber harvesting in the shoreland zone.                               | CEO, Town Manager, ongoing         |

#### **RECREATION:**

Fayette has limited recreation facilities that provide some indoor and outdoor recreation opportunities for area residents. Access to recreation and cultural facilities is available to meet the basic interests and needs of the community. There is potential to expand upon these offerings.

Goal: Promote, protect, and improve upon the availability of indoor and outdoor recreation opportunities for Fayette citizens.

|  | 8.1 – Form a permanent recreation committee.  | Town Manager, Selectmen, |
|--|---|--------------------------|
| 8. Ensure that the recreation offerings of |   | near term                |
| the town are compatible with community     |   |                          |
| needs and values, both present and future. | 8.2 – Identify and develop, where reasonable, areas                                 | Selectmen, Recreation    |
|  | for increased public access to town waterbodies.                                    | Committee, near term     |
|  | 8.3 – Investigate the feasibility of more public boat launches on town waterbodies. | Selectmen, long term     |
|  | 8.4 – Maintain commitment to, and support of, 30                                    | Recreation Committee,    |
|  | Mile RWA and other similar organizations and their                                  | Selectmen, Town Manager, |

|   | efforts in town.  | ongoing  |
|---|---|--|
| 9. Continue improvements to town open spaces and facilities, including local recreation programs. | 9.1 – Continue to maintain, and promote access to, existing town recreation facilities.   | Selectmen, Town Manager,<br>Recreation Committee,<br>near-term |
|   | 9.2 – Support and promote recreational opportunities for local youths with the regional schools and local organizations.  | Recreation Committee, near term                                |
|   | 9.3 – Expand and promote opportunities for adults and seniors in town open spaces, possibly through passive activities, community gardens, and more community events. | Recreation Committee, near term                                |
|   | 9.4 - Seek new ways to increase recreation opportunities for adults and seniors and work in cooperation with neighboring communities and regional groups.             | Recreation Committee, near term                                |
| 10. Improve local recreational trail opportunities.   | 10.1 –Support Fayette Ridge Riders and other groups with promotion, outreach, and in other areas when appropriate.  | Recreation Committee,<br>Selectmen, Town Office,<br>ongoing    |
|   | 10.2 – Maintain commitment to, and support of,<br>Kennebec Land Trust and other similar<br>organizations and their efforts in town.                                   | Recreation Committee,<br>Selectmen, Town Manager,<br>ongoing   |
|   | 10.3 – Identify and develop trail and walking path  | Recreation Committee,  |

| opportunities through town and region for all season use.                                     | Town Manager, medium term                             |
|---|---|
| 10.4 – Identify and develop, where appropriate, increased opportunity for bicycle recreation. | Recreation Committee,<br>Town Manager, medium<br>term |

#### LOCAL ECONOMIC DEVELOPMENT:

The local economy of Fayette is a crucial factor in the Town's overall appeal and quality of life. As such, many areas of town policy are linked to local economic drivers. Like many other Maine communities, the Town is fighting unfavorable trends: rural location, limited municipal budget, and a shrinking workforce. However, Fayette does have several assets: its waterbodies, prime agricultural lands, recreational opportunities, strong school system and good quality of life. Fayette must continue to work on building upon these assets by cooperating with private businesses and regional economic players, maintaining a focus on approachable goals, and remaining proactive in its economic future.

Goal: To promote an economic climate that increases job opportunities and overall economic well-being. Encourage development of local business in appropriate areas of town

| 11. Continue to work with regional      | 11.1 – Participate in regional economic development     |                          |
|---|---|--------------------------|
| development partners and public-private | planning efforts of Kennebec Valley Council of          | Town Manager, Selectmen, |
| initiatives to identify and develop new | Governments, SBDC and any other regional                | near term                |
| business and employment opportunities.  | entities.   |                          |
|   | 44.0 70   |                          |
|   | 11.2 – Promote involvement with Winthrop Lakes          | Town Manager, Selectmen, |
|   | Region Chamber of Commerce and the Kennebec             | near term                |
|   | Valley Chamber of Commerce.                             |                          |
|   | 11.2 Utiliza Stata / Endoral grants to anable greater   | Town Manager engoing     |
|   | 11.3 – Utilize State / Federal grants to enable greater | Town Manager, ongoing    |
|   | economic growth if applicable.                          |                          |

108

| 12. Improve access to funding, business, and training opportunities for prospective entrepreneurs and job seekers.                         | 12.1 – Promote access to the Small Business<br>Development Center for business advice and<br>counseling.   | Town Staff, ongoing                  |
|--|--|--------------------------------------|
|  | 12.2 – Seek out and develop opportunities for more skill training through adult education, vocational programs, KVCC/CMCC, or employer-based programs.               | Town Staff, near term                |
|  | 12.3- Continue efforts to strengthen Fayette's infrastructural offerings including broadband access development.   | Town Manager,<br>WKLBCA, ongoing     |
|  | 12.4- Promote new opportunities (State/Federal programs) as they become available and if applicable.   | Town Manager, Town<br>Staff, ongoing |
| 13. Target development efforts to specific, identified commercial clusters within the town.  | 13.1 - Market the Growth Area as a commercial hub and explore possible use of Tax Increment Financing.   | Town Manager, Selectmen, near term   |
| within the town.   | 13.2 – Explore and modify standards to guide the design and development of commercial activities.  | Planning Board, mid term             |
| 14. Ensure that local economic development remains a priority, with local support and resources dedicated to economic development efforts. | 14.1 – Explore the possible creation of an Economic Development Committee and ensure that adequate staff resources are dedicated to economic development activities. | Town Manager, Selectmen, mid term    |
|  | 14.2 – Identify appropriate grant programs to further the Town's economic development strategies in the most cost-effective manner possible.                         | Town Manager, ongoing                |

| 14.3 – Continue to recognize the value of Conservation and Recreation as an increasing economic driver and work to support and foster these activities. | Town Manager, Selectmen,<br>Planning Board, ongoing |
|---|---|
| 14.4 – Work to improve broadband access throughout Fayette.   | Town Manager, Selectmen,<br>Planning Board, ongoing |

#### **HOUSING:**

Fayette's housing stock, mostly of rural, single-family nature, continues to grow despite the Town's slow population growth. Typical of rural Maine, there is older classic architecture with some contemporary and mobile homes spread throughout the Town. The Town's rental and senior housing needs are underserved, and it can anticipate need for more rental housing and senior housing in the future. Affordability is becoming a greater issue in Town. Fayette saw a 117% increase in median home price since 2000, second only to Mt. Vernon.

Goal: To encourage and promote a range of affordable, decent housing opportunities and options for Fayette residents.

| 15. Continue to ensure that housing in Fayette is available and affordable for the existing and projected workforce. At least 10 percent of new housing units should be affordable. | 15.1 – Review and as needed amend growth area land use regulations to increase density, decrease lot sizes, setbacks and road width, or provide incentives such as density bonuses, to make housing less expensive to develop. | Planning Board, mid term                                       |
|---|--|--|
|   | 15.2 - Locally promote the availability of MSHA programs, especially owner-occupied multi-family housing.  15.3 – Promote and encourage regional and statewide initiatives that are looking at ways to                         | Town Manager /CEO/ Town Office, ongoing  Town Manager, Ongoing |

|   | develop affordable / workforce housing development.  15.4 - Designate location(s) in growth areas where mobile home parks are allowed pursuant to 30-A MRSA 4358(3)(M).   | Planning Board, mid term  |
|---|---|---|
| 16. Plan for shifting demographic demands for housing.  | 16.1 – Work with area hospitals/senior organizations to develop a plan for senior/assisted housing within the community or region.  | Town Manager, mid term  |
|   | 16.2 – Review and, as needed, amend multi-family and ADU housing standards and requirements.  16.3 – The town shall consider the retention of certain tax-acquired properties and purchase appropriate sites throughout town which are best suited to provide housing opportunities for low income and elderly. | Planning Board / CEO,<br>short term  Town Manager, Selectboard, near term |
| 17. Maintain the quality of the existing housing stock and ensure safe and efficient new development. | 17.1 – Seek grant funding for local homeowners to upgrade / maintain homes and make them more energy efficient.   | Town Manager, ongoing   |

#### TRANSPORTATION:

In today's society, transportation is a critical element to the local economy and community, providing access to jobs, services, and products. Fayette's transportation system is structured to provide access both within the town and to a larger market area. The road network serves primarily motor vehicles and is in generally good condition. The town has no pedestrian network and no direct access to public transportation.

Goal: To maintain and improve an efficient transportation system that aids economic growth and serves all users.

| 18. Develop and maintain a safe and convenient multi-modal transportation system within budgetary constraints of the | 18.1 – Maintain adequate funding in the local road budget for continued maintenance of local roads.  | Town Manager, Selectmen, ongoing                                      |
|--|--|---|
| town.  | 18.2 – Participate in DOT funding solicitations and planning opportunities for future road improvements in Fayette and the region.   | Town Manager, ongoing   |
|  | 18.3 – Review access and parking requirements in the Land Use Ordinance to ensure consistency with DOT requirements and up-to-date standards.  | Planning Board, near term   |
|  | 18.4- Develop and maintain a local road classification system to be used for maintenance scheduling, emergency preparedness, development planning, etc.  | Town Manager, Public<br>Works, Transportation<br>Committee, near term |
|  | 18.5 - Review and update the Subdivision Ordinance / Acceptance New Town Roads to provide comprehensive and modern design and maintenance standards for new roads. This should include engineering standards for road construction and erosion control and storm runoff standards to minimize phosphorous export. Also include | Planning Board, Public<br>Works, near term                            |

|   | "Streamsmart" approaches to culvert design.   |   |
|---|---|---|
| 19. Create and maintain a safe and attractive pedestrian and bicycle network in portions of the town. | 19.1 –Explore the development/feasibility of sidewalks  | Town Manager, Selectmen, ongoing                        |
|   | 19.2 – Request DOT explore the possibility of bicycle infrastructure expansion/implementation in Town.  | Town Manager, long term                                 |
|   | 19.3 – Request Safe Routes to School funding to improve access to FCS.  | Town Manager, long term                                 |
|   | 19.4– Prepare a bike/ped report to identify gaps, infrastructure needs, and possibilities in the system.  | Town Manager, Transportation Committee, near term.      |
| 20. Ensure that the transportation system is compatible with community needs and values.              | 20.1 – Train Public Works crews and other Town Staff in best management practices for erosion control, habitat protection and shifting environmental conditions such as Maine Stream Smart training to increase climate change readiness and decrease threats to aquatic organisms. | Town Manager, Public<br>Works Director, near term       |
|   | 20.2- Create a transportation committee to address transportation issues in Town.   | Town Manager, Selectmen, near term                      |
|   | 20.2 – Support and promote public/alternative transportation initiatives and programs as they arise to meet the needs of the Town's entire demographic.   | Town Manager,<br>Transportation Committee,<br>near term |
|   | 20.3- Inventory unsafe, troublesome areas in Town as they pertain to transportation.  | Transportation Committee,<br>Public Works, mid term     |

# **PUBLIC SERVICES:**

Fayette provides comprehensive public safety and health services and contracts those services that aren't directly provided by the Town. The Town directly oversees fire services and public works and cooperates with the school district on education and the State, County, and Winthrop Ambulance Service for emergency services. The town further has an arrangement in place to utilize the Readfield transfer station. As such, cost-effective service delivery is a top priority.

Goal: Meet the public service demands of the Fayette community, both at present and in the future, in the most cost-effective manner possible.

| Carooni, c and and b operation  |  |                                   |
|---|--|-----------------------------------|
| 21. Utilize fiscal responsibility and public involvement to provide needed general services in the most cost-effective manner possible. | 21.1 – Actively pursue cooperative purchasing opportunities with neighboring towns, regional organizations, and the school district.   | Town Manager, ongoing             |
| possible.   | 21.2 – Continue to utilize a team approach to town government operations, sharing labor on joint projects, and meeting regularly among all town workers.   | Town Manager, ongoing             |
|   |  | Town Manager, Town Staff          |
|   | 21.3 – Welcome community involvement through expanded information sharing and a more user friendly/efficient online presence (Town website, town social media accounts, school district website, | near term                         |
|   | etc.)  | Town Manager, Selectmen, ongoing  |
|   | 21.4 – Continue to monitor and evaluate the agreement with Readfield for the use of their transfer station.  | - 0- 0                            |
| 22. Provide efficient emergency services while monitoring.  | 22.1 – Continue the police protection arrangement with both the county and the state.  | Town Manager / Selectmen, ongoing |

|  | 22.2 - Actively seek regionalized opportunities for fire protection services, including shared equipment purchases and training sites and other opportunities.            | Town Manager, Selectmen,<br>Fire Chief, ongoing              |
|--|---|--|
|  | 22.3 – Continue to monitor the adequacy of fire call response time and hydrant availability.  | Town Manager, Fire Chief, ongoing                            |
|  | 22.4 – Monitor and evaluate emergency response services on a regular/annual basis.  | Town Manager, Selectmen,<br>Fire Chief, WAS, ongoing         |
| 23. Make strategic investments in public facilities and services to accommodate and encourage growth in appropriate locations (identified growth areas). | 23.1 – Establish a Fayette Building Committee to review and recommend options for the Board of Selectmen to consider regarding the future planning for a new Town Office. | Town Manager,<br>Selectmen, near term                        |
|  | 23.2 – Continue to support and encourage improvements to the Starling Grange Hall.  | Town Manager,<br>Selectmen, ongoing                          |
|  | 23.3 – Consider an expansion of the Underwood Memorial Library.   | Town Manager,<br>Selectmen, ongoing                          |
|  | 23.4 – Evaluate and plan for improvements to the Fayette Central School.  | Town Manager, Selectmen,<br>School Board, near term          |
|  | 23.5 – Support efforts to develop broadband internet access in town.  | Town Manager, Selectmen,<br>WKLCBA, School Board,<br>ongoing |

# **FUTURE LAND USE PLAN**

# Fayette Comprehensive Plan Vision Statement:

"Looking to the future, we the citizens of Fayette, Maine shall continue to protect its scenic, recreational and natural resources in keeping with the unique character of our town. We hope to preserve and improve upon the rural qualities we value while building for opportunities enabling our community to live and work across the lifespan. Our focus would lend direction for plans that are environmentally sound and growth that is sustainable, ensuring good stewardship of our history and culture."

#### **Future Land Use Vision:**

Fayette's rural qualities consistently remained at the top of the public's input throughout the creation of this Plan. "We hope to preserve and improve upon the rural qualities we value..." is an essential component to the vision. As the vision relates to Future Land Use, this section will seek to highlight the steady growth seen over the last decade in Fayette while charting a path forward to preserve, support, and improve these rural qualities. Furthermore, sustainable growth and environmental conservation can be achieved through proper Land Use strategies. As a town that possesses a variety of critical resources, incredible water sources, and important historical landmarks, Fayette's land use requires continued focus to preserve and secure these crucial elements.

#### **Current Land Use Patterns:**

Fayette has continued to maintain and preserve the rural character of the town while protecting the natural resources that are found throughout. Although development in Fayette has been relatively low, most land use management strategies are focused on residential developments and protecting those resources which are sensitive to development. This pattern of development has contributed to a steady level of low growth which is common for rural towns in the region.

The existing land use controls have built a strong foundation to bolster the rural character of the town. Yet, many of these ordinances have become burdensome to the Town, Planning Boards, and citizens. For example, the intended functionality of the Land Use Ordinance is to preserve the rural character while also maintaining the general welfare for Fayette residents and the Town's natural environment. However, this ordinance has many outdated and illogical parts making any type of development or property improvement difficult and tedious. The Land Use Ordinance needs to be reviewed and updated to make sure that the requirements are logical and not overbearing.

Although the Land Use Ordinance has been a primary challenge for the Town, Planning Board, and citizens, the other Land Use controls, including the Subdivision Ordinance, have been utilized infrequently and appear to be functional. Existing ordinances should still be reviewed to make sure they are updated according to state statute and the needs of Fayette.

### Land Use Plan Strategies:

#### Land Use Plan:

There is no real threat of unmanaged growth and sprawl in Fayette so regulations that might manage this would be generally unnecessary. Managing land use is also about more than controlling growth but protecting resources, of which Fayette has many. The policies and strategies of managing the future land use of the town are detailed in this Land Use Chapter but are presented in summary here:

| 24. Encourage development      |
|--------------------------------|
| (large scale housing or non-   |
| natural resource commercial    |
| development) to occur with the |
| towns designated growth area.  |
|                                |
|                                |
|                                |
|                                |
|                                |

24.1 – Review current access management and site impacts of commercial development along Route 17.

24.2 - Explore the revision of existing Subdivision, Shoreland Zoning, Floodplain Management and Land Use Ordinances to ensure that they encourage appropriate development within the designated growth area.

24.3 – Identify infrastructure and parking improvements, façade improvements, and amenities for the designated growth area.

24.3 – If the town ever was to consider municipal sewer and water provision and plans for its needed capital investment. The town should coordinate development with private developers to be more efficient and cost-effective for the overall area. The Town should not authorize sewer development outside of the growth area.

Planning Board, CEO, near term

Planning Board, CEO, mid term

Planning Board, Selectboard, Mid term

Town Manager, Selectmen, Long Term

|   | 24.4 – Consider expansion of the existing Rural Growth District to accommodate additional growth near the school and assignment of a more attractive name such as Village District.  24.5 - If the Rural Growth District is expanded sufficiently, limit mobile home parks to this District.  Consider requiring access via public roads only.                                 | Planning Board, CEO, mid term  Planning Board, CEO, mid term |
|---|--|--|
|   | 24.6 - To increase opportunities for small-scale planned development in appropriate locations outside the existing Rural Growth District without pre-determining the best location, explore establishment of a floating district or contract zone to encourage the creation of age- friendly housing developments, especially serving the identified needs of older residents. | Planning Board,<br>CEO, mid term                             |
| 25. Support the locations, types, scales, and intensities of land uses the community desires as stated in its vision. | 25.1 - Via Ordinance changes/strengthening, discourage any forms of large, high-density development in the rural areas.  | Planning Board,<br>CEO, Mid Term                             |
|   | 25.2 - Continue to promote enrollments in current-use agricultural and tree growth tax programs.   | CEO, Assessor<br>Town Manager,<br>mid term                   |
|   | 25.3 - Incorporate future potential for agriculture and forestry into the Town's economic development planning and strategies.   | Selectmen, Town<br>Manager, Near<br>term                     |
|   | 25.4 - Coordinate efforts to implement conservation projects and seek out land conservation opportunities.   | Planning Board,<br>Selectmen, mid<br>term                    |

|   | 25.5 - Look to develop the start of a village area incorporating public spaces and places to hold community events.  | Selectmen, Town<br>Manager, Long<br>term  |
|---|--|---|
|   | 25.6 - Continue to market any available land and buildings for commercial development and expand access to land by improving access to the area.   | Selectmen, Town<br>Manager,<br>ongoing    |
|   | 25.7 - Develop areas as a gateway to the community, with improved entry signs  | Town Manager,<br>Selectboard,<br>Mid Term |
|   | 25.8 - Meet with neighboring communities to coordinate land use designations and regulatory and non-regulatory strategies.   | Town Manager,<br>Selectboard,<br>Ongoing  |
| 26. Support the level of financial commitment necessary to provide needed infrastructure in growth areas. | 26.1 - Direct a minimum of 75% of new municipal growth-related capital investments into designated growth areas identified in the Future Land Use Plan.  | Town Manager,<br>Selectboard,<br>Ongoing  |
| 27. Establish efficient permitting procedures, especially in growth areas.                                | 27.1 - Provide the code enforcement officer and Planning Board with the tools, training, and support necessary to administer and enforce land use regulations, and ensure that the Code Enforcement Officer is certified in accordance with 30-A M.R.S.A. §4451. | Town Manager,<br>Selectboard,<br>Ongoing  |

Public input sessions indicated that the citizens of Fayette wanted to maintain the low level of growth in the town while also limiting commercial development. Without a prominent village area, growth areas can be a valuable tool to encourage residential growth. Future municipal capital investments and new residential developments will be encouraged to located into designated growth areas. Without a strong desire to increase commercial and industrial, growth areas in rural areas can be focused on residential developments and safeguarding the important natural resources in those areas.

#### **Critical Resource Areas:**

The existing Shoreland Zoning Resource Protection Zone in Fayette is designated a Critical Resource Area and is protected by mandatory regulatory mechanisms. Other high-value areas identified by the Natural Resources Chapter of this plan should also be designated as Critical Resource Areas and should be protected primarily by both local ordinance and non-regulatory mechanisms. Cutting on steep slopes of over 20% should be limited to prevent erosion and protect public viewscapes. This might be accomplished via a Steep Slope Overlay District.

For non-shoreland related areas, Significant Wildlife Habitat the Maine Endangered Species Act, Natural Resource Protection Act should be referenced and adhered to. The town could also look to the cooperation with land trusts to conserve critical resources, etc.

### **Regulatory Changes:**

The Land Use Ordinance in Fayette needs to be reviewed and brought into modern form. The existing structure of this ordinance includes many unnecessary elements and impacts all forms of development. The Town and Planning Board need to review the Land Use Ordinance and remove many of the outdated and difficult requirements.

Other regulatory tools, including the Subdivision Ordinance, continue to function and preserve the rural character of the town. There may be future interest in developing land use regulations focused on affordable housing and further preservation of Fayette's natural resources.

# **Designated Growth Areas:**

Designated Growth Areas indicate locations in Fayette where development should be encouraged. With a primary focus on maintaining the rural-residential nature of the town, these Growth Areas can support this desire while simultaneously allowing a continued level of steady growth.

In 2009, Fayette identified two Designated Growth areas along the Route 17 corridor. The first began in on the eastern border of Fayette along Route 17 until the road bends towards the North. This area is primarily residential and includes the Fayette Central School as well as the Fayette General Store. The second Designated Growth area in the 2009 Plan covered mostly the eastern side of Route 17 between Sanderson Corners up towards Tilton Pond. Over the last decade, these designated growth areas lacked the appropriate support through regulatory measures and residential developments occurred throughout the town – most outside of these areas. In 2023, the Town decided to remove the Sanderson Corners to Tilton Pond Rural Growth District to focus efforts to encourage growth in the eastern edge of town near the school.

Throughout the creation of this plan, committee members and public feedback indicated that the northern growth area between Tilton Pond and Sanderson Corners should not remain a

designated growth area moving forward. A significant portion of this area ran through the Shoreland District as well as through critical resources. Increased development in this area could potentially harm the surrounding ecosystems. Furthermore, significant slopes made part of the designated growth area undevelopable without major landscaping.

In 2024, following a review of existing ordinances and strategies by the Joint Land Use Committee, it was determined that the eastern growth area needed to be expanded to include more developable land accessed by public roads. The area is constrained by ponds, wetlands, private roads and land held for conservation but expanding the district along public roads within a mile or so of the school will allow more opportunities for growth. Future mobile home parks will be limited to this district.

This Plan looks to balance the desire for a rural-residential community while also identifying better measures to support the designated growth area along the eastern portion of Route 17. This location is more desirable for increased development as it already exists as one of Fayette's hubs. With only one growth area, Fayette needs to support regulatory measures and development that can encourage growth within the growth area while discouraging developments outside of the growth area.

# Strategies to Encourage Growth in Growth Area:

- Develop areas as a gateway to the community, with improved entry signs
- Allow higher density development in an expanded growth area, and only allow mobile home parks there
- Allow an affordable housing density bonus for qualifying developments as provided in state law only in the growth areas
- Explore the revision / creation of land use regulations that encourage and promote village-scale development densities and styles within designated growth area
- Explore how publicly owned Fayette land can be utilized in the Growth Area and identify potential for public land usage

# Strategies to Discourage Growth Outside of Growth Area:

- Coordinate efforts to implement conservation projects and seek out land conservation opportunities
- Incorporate future potential for agriculture and forestry into the Town's economic development planning and strategies
- Do not offer affordable housing density bonus outside of growth area or future age-friendly district
- Continue to promote enrollments in current-use agricultural and tree growth tax programs
- Discourage mobile home parks and other forms of large, high-density development

- Work with Planning Board, Select Board, and developers to avoid infrastructure improvements and other types of development that promote growth in rural areas
- Continue to avoid sprawl development while identifying locations for small-scale commercial development

The effectiveness of land use planning is greatly improved if it not vastly different across town lines. Therefore this plan recommends that the town make efforts (at least once per year) to meet with neighboring communities to coordinate land use designations and regulatory and non-regulatory strategies.

# Monitoring and Evaluation:

The Town should put into place a formal system to track growth and development. This will become more important when growth picks up again in the future. The Town should be able to monitor growth on at least an annual basis and respond if it becomes apparent that growth is beyond the expected levels and against the rural-residential character of Fayette.

# **CAPITAL INVESTMENT PLAN**

The purpose of Fayette's capital investment plan (CIP) is to maintain our buildings and replace Town equipment in the most fiscally responsible manner. Fayette's CIP is intended to prevent deferred maintenance resulting in expensive failures and emergency spending that spike property tax rate increases. Town Meeting setting aside reserve funds with the guidance of a thoughtful proactive CIP is the single most powerful financial tool available to Fayette taxpayers. If the community plans to borrow to pay for any aspect of capital investment, it should ensure sufficient borrowing capacity to obtain the necessary funds such as capital reserve accounts etc.

#### TOWN OFFICE

A report was prepared in 2014 by Ames Engineering to evaluate the needs for space in the Town Office which was built in 1983 by the Army Corps of Engineers as short-term solution. That report shows a need for twice the amount of office space than is currently available. The Town Managers office is in the basement without a ceiling, has unfinished walls and lacks a conference room to meet with visitors, constituents and other people having business with the town privately. A recent meeting with a vendor was conducted outside on the deck because of the lack of meeting space.

The need for an expanded or new Town Office has been known for over a decade yet very little effort has been made done to address the issue. The building does not meet Fayette's or the State's current building and ADA codes. It is not energy efficient, built with two by four studding, lacks a finished siding, has a dated inefficient heating and cooling systems. Safe and fireproof storage for important historical documents is inadequate to house the towns critical files.

The estimated cost is: \$762,133.00

#### PUBLIC WORKS

The public works garage was constructed over fifty years ago and is in reasonably good condition. It does need energy conservation upgrades, and a new energy efficient heating system as identified in a recent energy audit of town buildings paid for through a grant managed by the Kennebec Valley Council of Governments was completed by Siemens. A pole barn includes two bays for storage of equipment and supplies. A space analysis identified the need for a third bay to be built between the two existing buildings. The salt shed is adequate for storage of ice treatment materials for application on winter roads. The sand storage facility constructed approximately 20

years ago is in good condition and houses the towns winter sand/salt treatment material. Future needs to be investigated include additional storage for vehicles and equipment.

#### UNDERWOOD LIBRARY

The library is housed in the Fayette Mills one room schoolhouse constructed and is over 150 years old. It does not have a well or septic system and has limited space for activities, research computer support and reading. A porta-potty for use by staff and visitors has been a year-round fixture for the last several years.

An analysis of space needs for the library was conducted by the Sewall company. The report developed a conceptual replacement structure to be built on school grounds.

The Town is fortunate to currently have an energetic group of Library Trustees that have pursued making structural, service oriented and aesthetic improvements to this building. However, the lot size and adjacent wetlands limits any potential improvements outside of the existing envelope.

#### SCHOOL

The school was constructed in 1996 and is in good condition. Over the last decade many energy efficient upgrades have been installed, as well as a new pellet boiler and back up oil boiler. The price of oil and pellets determine which system is used. The building is in good condition but requires constant maintenance to keep it from deteriorating. Parking has become a problem. The existing parking area overflows daily and is completely inadequate for functions where the public is invited in.

#### STARLING HALL

Starling Hall began construction was constructed in 1875 and is the oldest building in Maine known to be built specifically as a Grange Hall. As a result of several inspections by the State Fire Marshal the second floor was closed to public use but, the first floor could be used on a limited basis. The kitchen stove was removed leaving just a refrigerator and sink for equipment. A Town Meeting vote in 2014 supported the retaining of this Hall by the Town. Later in 2014 the Friends of Starling Hall organization was formed and in 2015 a report on the building was completed by Ames Engineering documenting the need for repairs to bring the building into compliance with building and ADA codes.

Again, Fayette is fortunate to have a dedicated group of volunteers in the Friends of Starling Hall that over the last three years have made substantial progress in revitalizing this building to once again serve as a functional Community Center. As a

town owned building, these renovations cannot be supported solely through donations and needs Town Capital Investment.

### The estimated cost is \$646,235.00

#### • FIRE DEPARTMENT

The Fire Station was constructed in 2006 And is in good condition. However, the paved parking and driveway is deteriorating and needs to be resurfaced. The roof shingles are approaching the end of their expected life span and will need to be replaced within five years.

The Town is fortunate once again to have a dedicated group of Volunteer Firemen that have maintained the interior of the building and arranged for improvements as necessary and funded by Town Meeting.

|                        | Estimated Cost of | Projected Purchase Year |
|------------------------|-------------------|-------------------------|
| Expense                | Repairs           |                         |
| Roof                   | \$80,000          | 2026                    |
| Crack Seal DW          | \$3,000           | 2019                    |
| Repair & repave        | \$50,000          | 2023                    |
| Front door roof & door | \$5,000           | 2019                    |
| Side door roof & stoop | \$4,000           | 2019                    |
| Maintenance            |                   |                         |
| TOTAL                  | \$142,000         |                         |
| Fire Station Reserve   |                   |                         |
| Fund                   | \$16,662          |                         |

#### • **CEMETERIES**

The cemeteries in Fayette date back to the towns founding before Maine attained its statehood. Many of the gravestones are broken, toppled over, need cleaning and repair. The fences and gates need to be replaced or repaired. An estimate of costs for completing some of this work was completed in 2019.

| Cemetery              | Estimated Cost of Repairs | Projected Purchase Year       |
|-----------------------|---------------------------|-------------------------------|
| Fellows               |                           |                               |
| North Fayette         |                           |                               |
| Old North Fayette     |                           |                               |
| Fayette Corner        |                           |                               |
| Kent                  |                           |                               |
| Fayette Mills         |                           |                               |
| Berry Family          |                           |                               |
| Old Fayette Mills     |                           |                               |
|                       |                           |                               |
| Cemetery Reserve Fund | \$19,904                  |                               |
|                       |                           | Gross value need to reconcile |
| CEMETERY TRUST        |                           | with available cash vs trust  |
| FUNDS                 |                           | principals                    |

# **VEHICLES AND EQUIPMENT**

#### PURPOSE

Three departments in the Town of Fayette require rolling stock replacement plans. It is the intent of each Capital Investment Program to maintain an independent reserve fund value that supports the replacement of these vehicles and equipment with a 50% payment from the reserve fund and a 50% financing or budget year allocation. To accomplish that goal, these CIP accounts need to be funded perpetually with an amount as follows:

- 1. Fire Department-\$14,000;
- 2. School Committee-\$20,000;
- 3. DPW & Town- \$19,000\*

This translates to a total Rolling Stock CIP budget of \$53,000 in equivalent 2018 dollars.

#### PUBLIC WORKS/TOWN OFFICE

Public Works and Town -The Fayette Public Works Department has sixteen pieces of equipment. Refer to Table 3 for descriptions, replacement costs and year of projected purchase. This equipment is scheduled for replacement at various times over the next 30 years with an approximate replacement cost in 2018 dollars of \$1,300,000. Town Meeting added \$21,306 to the Department's CIP budget in the FY2019 budget

<sup>\*</sup>This only reflects equipment scheduled for replacement.

including a \$6,036 transfer from the Salt Shed CIP fund. This addition brings the DPW rolling stock CIP reserve fund to approximately \$64,000. With a goal of funding 50% of the purchase price of a new equipment from the reserve fund and financing the remainder, in a fiscally responsible annual budget the DPW's CIP Fund should be funded at no-less than \$19,000 per year.

|                                 | Danla com ant Cost | Projected     |
|---------------------------------|--------------------|---------------|
| PUBLIC WORKS -TOWN OFFICE       | Replacement Cost   | Purchase Year |
| 1999 STERLING DUMP TRUCK (#19)  | \$130,000          | 2023          |
| 2001 FREIGHTLINER DUMP TRUCK    |                    |               |
| (#20)                           | \$130,000          | 2025          |
| 2006 CHEV. P/U WITH PLOW (#13)  | \$30,000           | 2029          |
| 2010 INTERNATIONAL DUMP TRUCK   |                    |               |
| (#8)                            | \$130,000          | 2030          |
| 2015 WESTERN STAR WHEELER (#14) | \$170,000          | 2040          |
| 2010 TOYOTA RAV 4               | \$35,000           | 2028          |
| 1952 FARM TRACTOR               | \$5,000            | TBD           |
| 1975 CATERPILLAR GRADER         | \$125,000          | TBD           |
| 1987 GMC FLATBED (#32)          | TBD                | TBD           |
| 1992 JOHN DEERE BACKHOE # 300D  | \$80,000           | 2040          |
| 2002 JOHN DEERE LOADER # 544H   | \$100,000          | TBD           |
| 2011 JOHN DEERE EXCAVATOR       | \$102,000          | 2052          |
| 12" Chipper                     | \$45,000           | TBD           |
| Asphalt Paver                   | \$150,000          | TBD           |
| Hay Chopper                     | \$7,000            | TBD           |

| Replacement Value Total           | \$1,239,000.00 |  |
|-----------------------------------|----------------|--|
| Public Works Reserve Fund Balance | \$42,351.00    |  |

### • FIRE DEPARTMENT

The Fayette Volunteer Fired Department has three fire trucks plus various fire-fighting specialized equipment to include a boat and all-season ATV with a trailer. Refer to Table 4 for descriptions, replacement costs and projected year of purchase. These trucks are scheduled for replacement at various times over the next 20 years with a total replacement cost in 2018 dollars of \$680,000. Town Meeting added \$10,000 to the Department's CIP budget in the FY2019 budget bringing the total CIP reserve fund to approximately \$50,000. With a goal of funding 50% of the purchase price of a new truck from the reserve fund and financing the remainder, in a fiscally responsible annual budget the Fire Department's CIP Fund should be funded at no-less than \$14,000 per year.

| FIRE DEPARTMENT                         | Replacement Cost | Projected<br>Purchase Year |
|---|------------------|----------------------------|
| 1993 GMC Top Kick Class A Pumper (#31)  | \$275,000        | 2031                       |
| 1999 Dodge Pick Up Truck Forestry (#34) | \$70,000         | 2025                       |
| 2013 International tanker/pumper        | \$350k           | TBD                        |
| 16 ft. Boat, motor & trailer (#35)      | \$14,000         | TBD                        |
| ATV & Trailer                           | \$20,000         | TBD                        |
| Replacement Value Total                 | \$729,000        |                            |
| Reserve Fund Balance                    | \$50,000 +/-     |                            |

#### • SCHOOL DEPARTMENT

The Fayette School Department has three school buses that are rotated daily depending on availability with two being required to be on the road every school day. Refer to Table 5 for descriptions, replacement costs and projected year of purchase. These buses are scheduled for replacement at various times over the next seven years with a total replacement cost in 2018 dollars of \$270,000. With a goal of funding 50% of the purchase price of a new bus from the reserve fund and financing the remainder, in a fiscally responsible annual budget the Fire Department's CIP Fund should be perpetually funded at no-less than \$20,000 per year in 2018's equivalent dollars.

Projected Purchase Vear

Table 1 School Department

| SCHOOL DEI ARTMENT | 1 Tojecteu I urchase Tear |
|--------------------|---------------------------|
| FRHT B2 (#8)       | 2010                      |
| Bluebird TK (#6)   | 2012                      |
| Bluebird TK        | 2020                      |

SCHOOL DEPARTMENT

# **REGIONAL COORDINATION PLAN**

As a rural neighborhood in Kennebec County, Fayette continuously works with surrounding communities for the purpose of enhancing economic development, managing government resources, and protecting natural resources. In addition, Fayette participates in larger regional organizations where it is evident that regional effort is more effective.

### Current regional activities include (this is not an exhaustive list):

- Mutual aid agreements with neighboring municipalities for recreation and fire / rescue services
- Joined Readfield Transfer Station between Readfield & Wayne
- Member of West Kennebec Lakes Community Broadband Association with Leeds, Readfield, Mount Vernon, Vienna, and Wayne

For the purpose of this comprehensive plan, several of the recommendations contain a regional component. The following is a list of those strategies:

- 4.1 Maintain commitment to, and support of, the many local, regional, and state associations and programs that promote lake health (30Mile, Echo Lake, Maine Lakes Society/Lake Smart, etc.).
- 4.3 Maintain commitment to, and support of, Kennebec Land Trust and its efforts in town.
- 6.1 Work with Maine Farmland Trust, local land trusts and other programs which offer conservation / agricultural easements and similar programs to preserve valuable farmland.
- 9.2 Support and promote recreational opportunities for local youths with the regional schools and local organizations.
- 9.4 Seek new ways to increase recreation opportunities for adults and seniors and work in cooperation with neighboring communities and regional groups.
- 11.1 Participate in regional economic development planning efforts of Kennebec Valley Council of Governments, SBDC and any other regional entities.
- 11.2 Promote involvement with Winthrop Lakes Region Chamber of Commerce and the Kennebec Valley Chamber of Commerce.
- 12.2 Seek out and develop opportunities for more skill training through adult education, vocational programs, KVCC/CMCC, or employer-based programs.
- 12.3- Continue efforts to strengthen Fayette's infrastructural offerings including broadband access development.
- 16.1 Work with area hospitals/senior organizations to develop a plan for senior/assisted housing within the community or region.
- 21.1 Actively pursue cooperative purchasing opportunities with neighboring towns, regional organizations, and the school district.

- 21.4 Continue to monitor and evaluate the agreement with Readfield for the use of their transfer station.
- 22.2 Actively seek regionalized opportunities for fire protection services, including shared equipment purchases and training sites and other opportunities.
- 25.8 Meet with neighboring communities to coordinate land use designations and regulatory and non-regulatory strategies.

# APPENDIX

114: Basic Planning Map

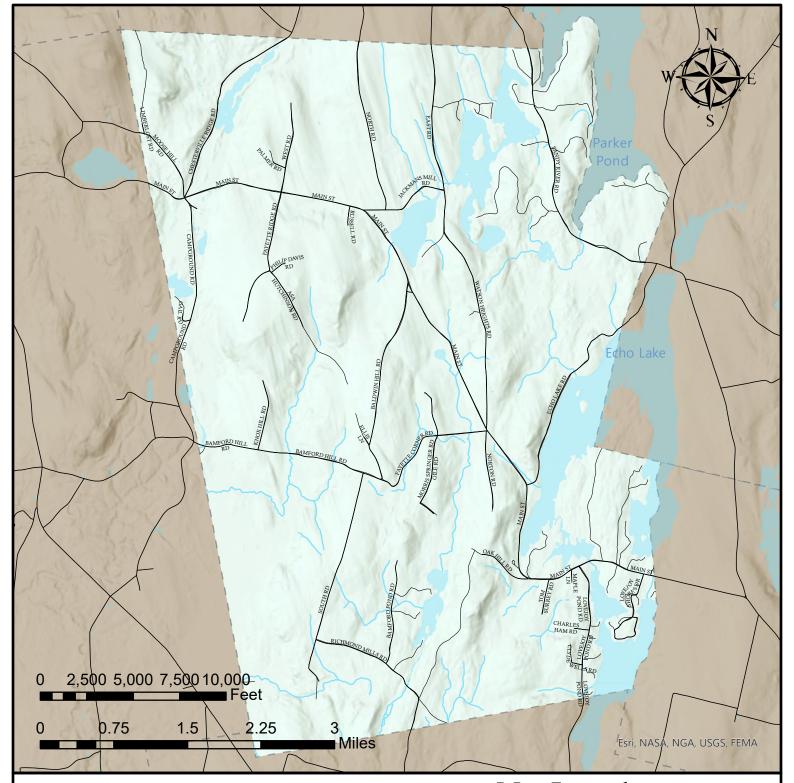
115: Relief Map

116: Soils Map

117: Water Resources Map

118: Land Coverage Map

119: Future Land Use Map



# **Town of Fayette**

Kennebec County, Maine Basic Planning Map 2020 Comprehensive Plan

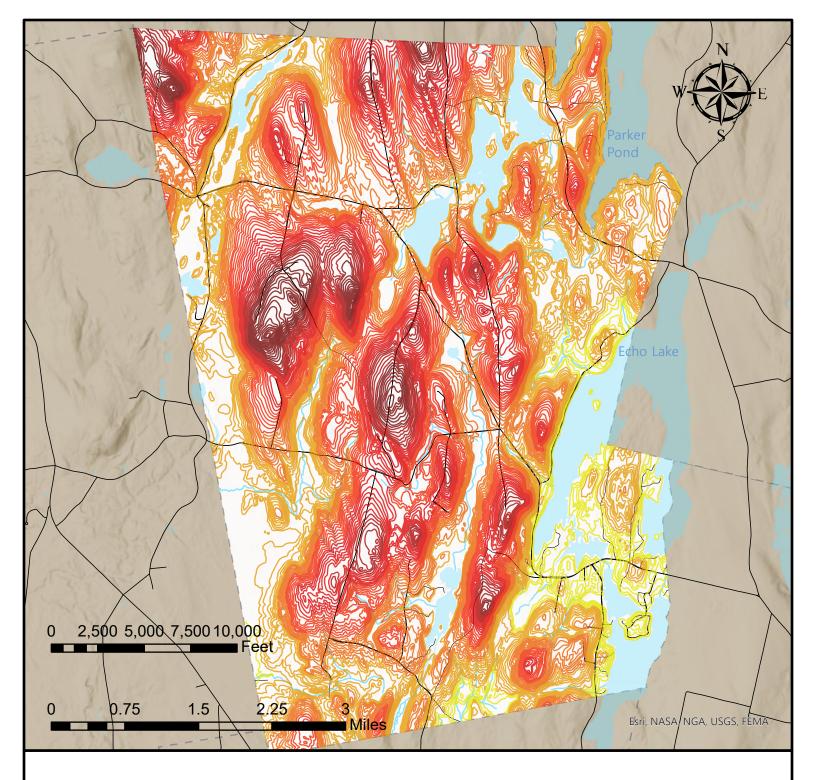
# KENNEBEC VALLEY COUNCIL OF GOVERNMENTS Regional service, local results

# Map Legend

- State Highway
- State Aid
- Lakes, Ponds, & Rivers
- --- Streams

Neither KVCOG nor the Town of Fayette assume any liability for the data delineated herein. All information depicted on this map is for planning purposes only and non-regulatory. Boundary data is based on digital sources and may differ from ground-based observations.

Data Sources: Maine Office of GIS, Maine DOT Created 01-2021 CT



# Town of Fayette

Kennebec County, Maine Relief Map 2020 Comprehensive Plan

# Map Legend

— State Highway — 0ft - 350ft — 561ft - 630ft — 351ft - 420ft — 631ft - 700ft

— State Aid — 351ft - 420ft — 631ft - 7 Lakes, Ponds, & Rivers — 421ft - 490ft — 701ft+

Lakes, Ponds, & Rivers — 421ft - 490ft — 701ft+
— Streams — 491ft - 560ft

Streams — 491ft - 560

State Highway

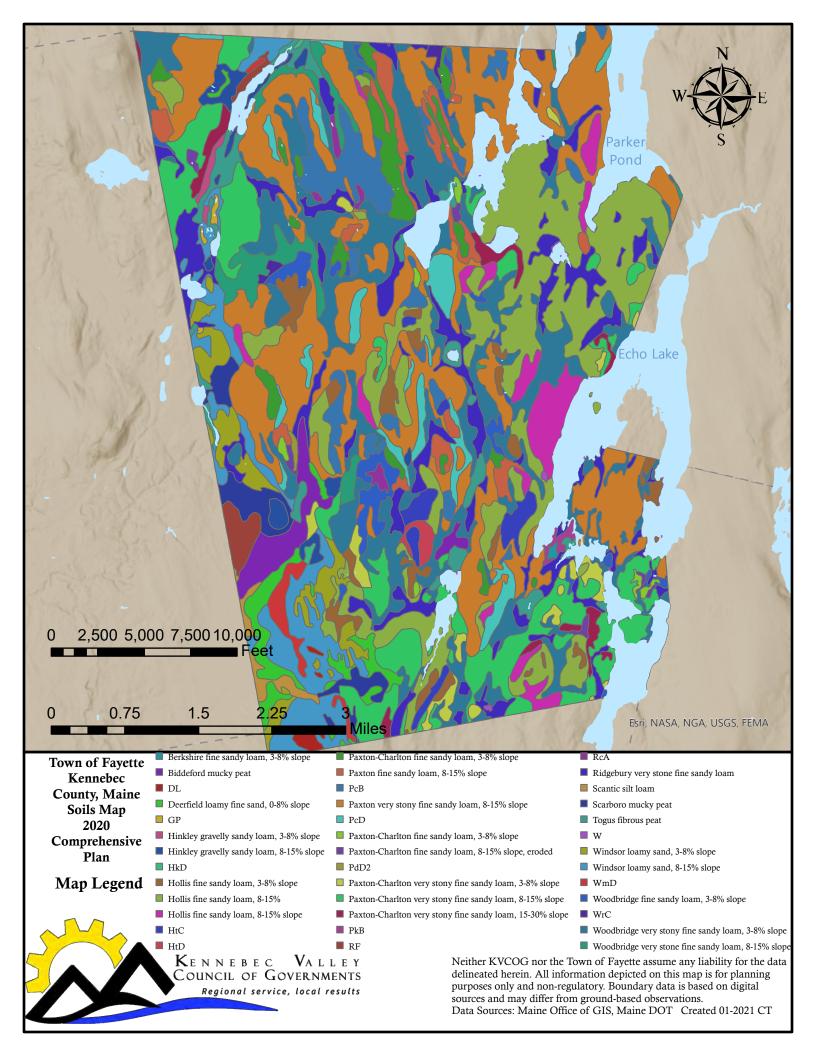
KENNEBEC VALLEY

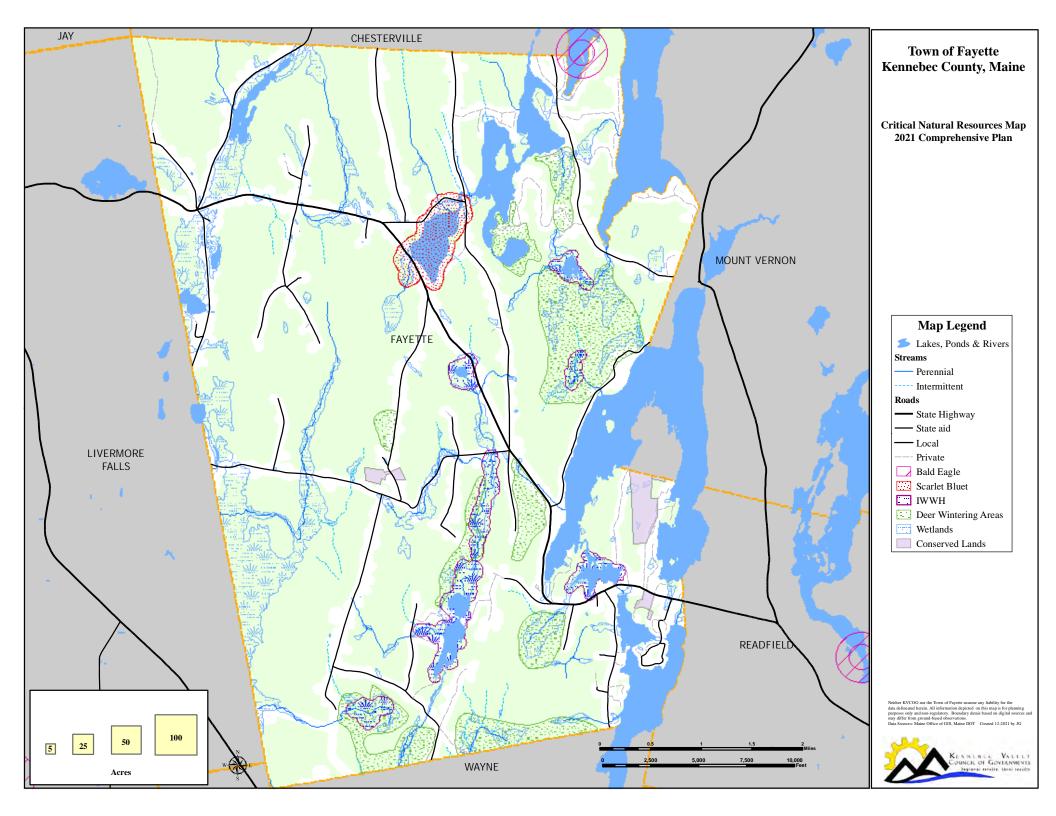
COUNCIL OF GOVERNMENTS

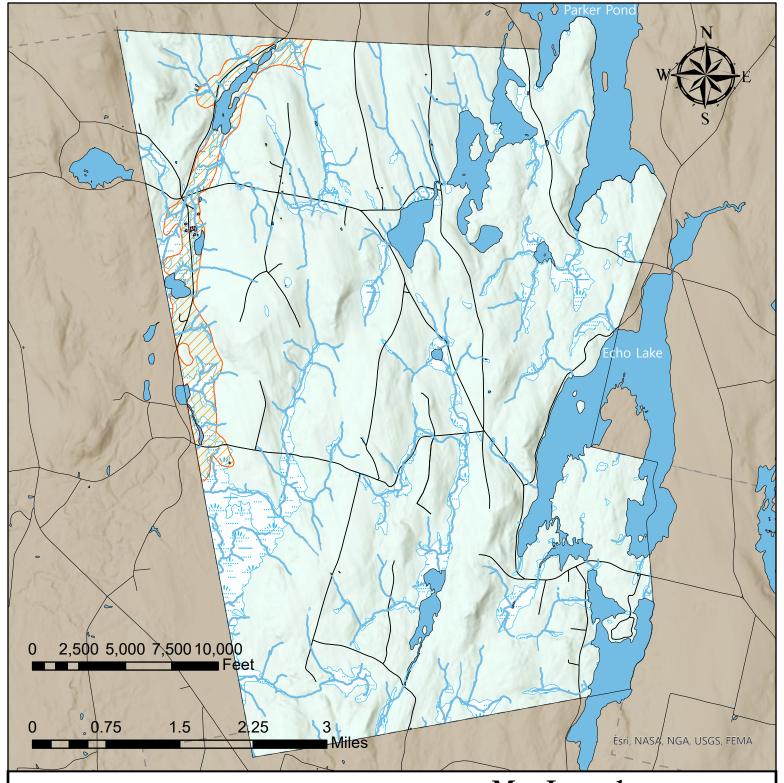
Regional service, local results

Neither KVCOG nor the Town of Fayette assume any liability for the data delineated herein. All information depicted on this map is for planning purposes only and non-regulatory. Boundary data is based on digital sources and may differ from ground-based observations.

Data Sources: Maine Office of GIS, Maine DOT Created 01-2021 CT







# Town of Fayette

Kennebec County, Maine Water Resources Map 2020 Comprehensive Plan



KENNEBEC VALLEY
COUNCIL OF GOVERNMENTS
Regional service, local results

# Map Legend

Lakes, Ponds, & Rivers Aquifers

— Class B Stream 20-50 GPM

Wetlands FayetteTown

— FayetteStreamStats

Neither KVCOG nor the Town of Fayette assume any liability for the data delineated herein. All information depicted on this map is for planning purposes only and non-regulatory. Boundary data is based on digital sources and may differ from ground-based observations.

Data Sources: Maine Office of GIS, Maine DOT Created 01-2021 CT

