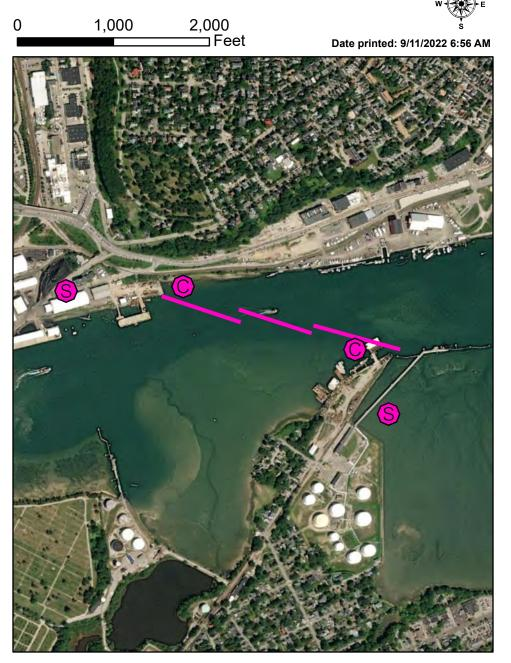
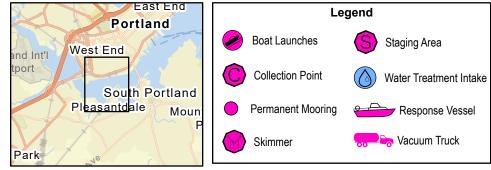
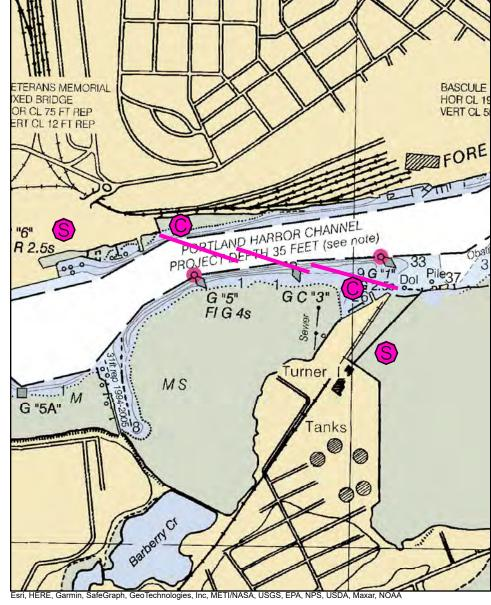
## **B-03-2**

## Fore River at Turners Island Portland / South Portland, ME







## Fore River at Turners Island

Portland / South Portland

Latitude 43° 38.501 N Longitude 70° 16.203 W

9

Approx. Tidal Range (feet)

Max Current (knots) Flood 0.3

**Ebb** 0.7 kts EVI Map # 12, 11 Measured Source

**DeLorme Map # (2019)** 3 A4

NOAA Chart # 13292 1

Casco Bay

50B

Port Region

ESI Map #

Resources At Risk

**ESI Primary Shoreline Type** Sheltered, solid man-made structures (8B)

**ESI Secondary Shoreline Type** Vegetated low banks (9B)

**Environmental Concerns** Mudflats, shorebird areas and diadromous fish runs. Saltmarsh in upper portion of river, Thompson Point and

Long Creek.

**Archaeological Conflicts** None noted. Contact MHPC at (207) 287-2132 if archaeological items are discovered.

Strategy Information

To exclude oil from upper Fore and Stroudwater rivers. **Strategy Purpose** 

**Staging Areas** Sprague Energy facility, Turners Island LLC or Clean Harbors yard

**Site Access** Same as staging areas

**Nearest Boat Ramp** City of South Portland boat ramp at Bug Light, Madison Street. DEP & Clean Harbors boats docked at Sprague

**Collection Points** Turners Island LLC facility or Cianbro facility

**Special Instructions** 

Use three 700 foot lengths of boom to span channel between Turners Island in South Portland and Cianbro facility **Work Assignment** 

at Cassidy Point Road in Portland. Strategy should work for ebb or flood.

## Recommended Equipment / Resources

Length of Boom (feet) 2100 Type of Boom 12" - 18" containment boom

Recommended **Equipment** (Minimum)

4 - anchor systems: 35 lb. Danforth or equivalent and line for 3:1 scope plus tag line with buoy.

2 - shoreside connections

1 - vacuum truck or skimmer and storage 2 - workboats with minimum 90 hp

2 - boat operators

4 - laborers

Unless otherwise indicated, the boom length given is the distance measured on the chart. Actual length required may vary with conditions.

**Last Desktop Validation:** 11/15/2018 **Last Field Visit** 6/8/2011 **Last Field Test:** 6/8/2011