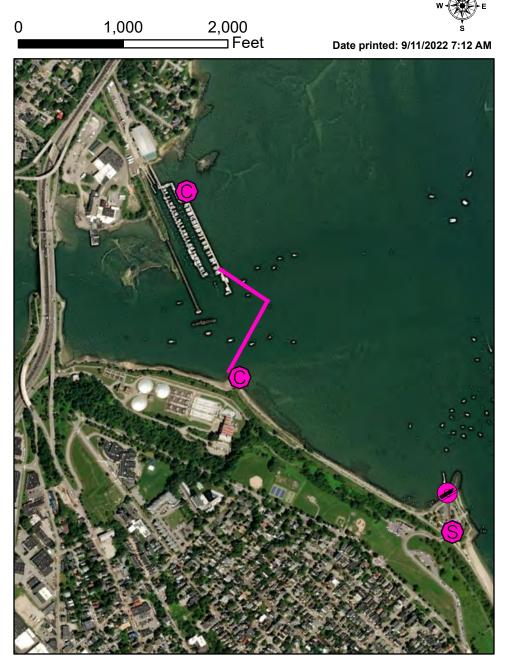
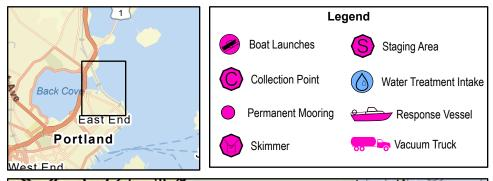
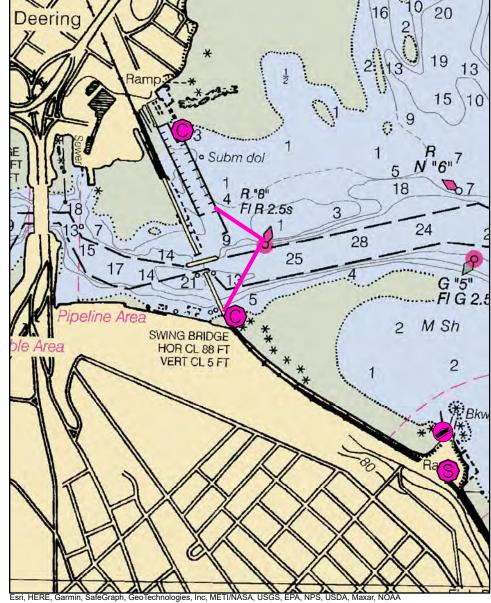
B-04-1

Back Cove Portland, ME







Back Cove

Portland

Latitude

Source

43° 40.537' N Longitude 70° 14.918' W

Approx. Tidal Range (feet) 9

Measured

Max Current (knots) Flood 0.7 **Ebb**

Port Region Casco Bay NOAA Chart # 13292 1 ESI Map # 50B, 50A

EVI Map #

DeLorme Map # (2019) 5 E4

Type of Boom 12" - 18" containment boom

Resources At Risk

ESI Primary Shoreline Type Sheltered, solid man-made structures (8B)

ESI Secondary Shoreline Type Vegetated low banks (9B)

Highly vulnerable shorebird habitat and mudflats in Back Cove **Environmental Concerns**

None noted. Contact MHPC at (207) 287-2132 if archaeological items are discovered. **Archaeological Conflicts**

Strategy Information

Strategy Purpose To divert oil from Back Cove

Staging Areas East End Beach, 145 Cutter Street

Site Access Launch boats and boom from East End Beach boat ramp. Collection from Maine Yacht Center (100 Kensington

St.) and/or trail adjacent to railroad bridge (vehicle access possible when bollards at trail parking lot at East End

Beach are removed)

Nearest Boat Ramp .25 miles - East End Beach

Collection Points Maine Yacht Center and/or trail from East End Beach parking lot. Vehicle can access trail once bollards are

removed at East End.

Special Instructions Contact the City of Portland Parks & Recreation Dept. for permission to use East End Beach and ramp area. 756-

1400

Use two 500' lengths of boom to close off Back Cove entrance. First piece from vicinity of Red Nun #8 **Work Assignment**

southwesterly to shore adjacent to railroad bridge. Second piece from vicinity of Red Nun #8 northwesterly to

Maine Yacht Center dock. Dock has a 14" cement skirt underneath that will act as boom.

Recommended Equipment / Resources

2 - shoreside connections

1 - anchor system: 35 lb. Danforth or equivalent and

Recommended **Equipment** (Minimum)

Length of Boom (feet)

line for 3:1 scope plus tag line with buov.

1 - vacuum truck or skimmer and storage

1 - workboats with minimum 90 hp

1 - boat operators

2 - laborers

Unless otherwise indicated, the boom length given is the distance measured on the chart. Actual length required may vary with conditions.

Last Desktop Validation: 11/15/2018 **Last Field Visit** 9/29/2011 **Last Field Test:** 9/29/2011