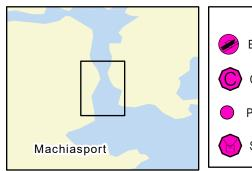
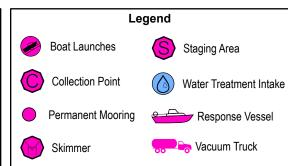
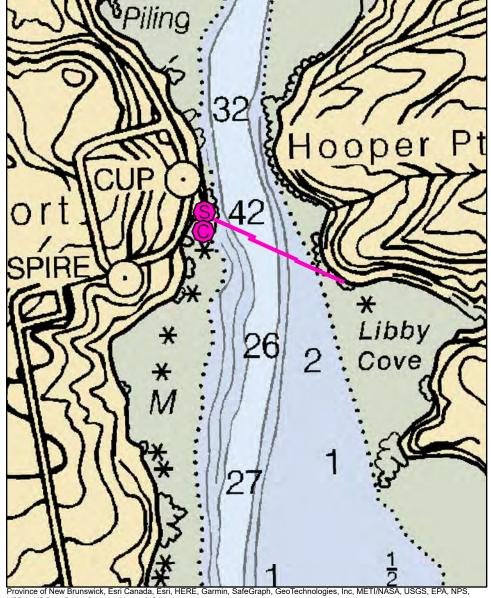
D-16-1

Machias River Machiasport, ME









USDA, NRCan, Parks Canada, Maxar, NOAA

D-16-1 Machias River

Town Machiasport

Latitude

44° 41.814' N **Longitude** 67° 26.348' W

Approx. Tidal Range (feet) 12

Max Current (knots) Flood

ood Ebb

Source DeLorme Map # (2019) 26 C4

Resources At Risk

ESI Primary Shoreline Type Exposed tidal flats (7)

ESI Secondary Shoreline Type Mixed sand and gravel beaches (5)

Environmental Concerns Federally endangered Atlantic Salmon may be present April - November. Other diadromous fish runs,

extensive shorebird habitat and shellfish beds and marshes upstream. Consider additional secondary

Port Region

ESI Map #

EVI Map #

NOAA Chart # 13326 1

Downeast

11A

strategies upstream if this one does not prove effective.

Archaeological Conflicts None noted. Contact MHPC at (207) 287-2132 if archaeological items are discovered.

Strategy Information

Strategy Purpose To divert oil from upper Machias River

Staging Areas Port Road, Machiasport
Site Access Port Road, Machiasport

Collection Points Along Port Road in Machiasport

Special Instructions Will likely need to close Port Road

Work Assignment Deploy three 400 foot sections of boom across the Machias River from Port Road in Machiasport

Recommended Equipment / Resources

Length of Boom (feet) 1200

Type of Boom 12" to 18" containment boom

Recommended Equipment (Minimum) 4 - anchor systems: 35 lb. Danforth or equivalent and line for 3:1 scope plus tag lines and buoys.

2 - shoreside connections

1 - vacuum truck or skimmer and storage

2 - workboats with minimum 90 hp

2 - boat operators

4 - laborers

Unless otherwise indicated, the boom length given is the distance measured on the chart. Actual length required may vary with conditions.

Last Desktop Validation: 5/3/2019 Last Field Visit 6/25/2007 Last Field Test: