

MAINE DEPARTMENT OF INLAND FISHERIES AND WILDLIFE

Maine Fishing Guide



www.mefishwildlife.com

Maine truly is the *Nation's* Wild Brook Trout State and has over 32,000 miles of rivers and streams and 6,000 lakes and ponds!

"Maine is the last true stronghold for brook trout in the Eastern United States, with as many intact sub watersheds as all of the other states in the eastyern range combined.

Maine's lake and pond resources are the jewel of the eastern range." - Eastern Brook Trout Joint Venture





Someone is stealing Maine's fish and wildlife! Call OGT and if your anonymous information leads to a conviction, OGT will give you a cash reward! *1-800-ALERT-US or MAINEOGT.ORG*



Maine offers world-class fishing, lifelong memories

Fishing in Maine is always rewarding, whether you are an experienced fly angler working on that perfect presentation for a trophy trout or a five-year-old youngster skidding across the ice toward the waving flag of a trap.

Maine is home to 6,000 lakes and ponds and more than 32,000 miles of rivers and streams. With so many waterways, you are sure to find at least a couple of special fishing holes, as well as numerous hot spots known for producing trophy trout and salmon. Maine is known as the last stronghold for eastern brook trout, with over 90% of the country's wild lake and pond brook trout residing in Maine.

"There's an opportunity to catch one of these beautiful fish no matter where you like to fish—rivers, streams, ponds or lakes," said Governor Paul R. LePage. "Whether you are a Maine resident or a visitor, I am pleased that you chose to fish in our state, and I hope that you will enjoy the experience and the memories for years to come."

Maine is also recognized and praised for our abundant landlocked salmon. Anglers from New England and beyond flock to their favorite waters throughout the state for the thrill of catching one of Maine's leaping landlocks.

Maine is also gaining national recognition for our fantastic bass fishing. Smallmouth bass in Maine are well known as fierce fighters and offer outstanding opportunities throughout the state. Many of our southern lakes give anglers a chance at a trophy largemouth.

Maine also offers exciting fishing opportunities for children, as well. Maine has 47 waters in 13 counties that are open exclusively to children 15 and under. These ponds are stocked with trout and open only to kids to give them an increased chance of catching a fish of which they are sure to be proud.

"There is no doubt that if a child has early success fishing, they can become hooked for a lifetime," said Chandler E. Woodcock, Commissioner of the Department of Inland Fisheries and Wildlife. "It's a wonderful way to share time outdoors; it teaches children important life lessons; and creates memories that will last a lifetime. Take the time this year to pass on a tradition and gain a fishing partner. Take the kids fishing."

The Maine Department of Inland Fisheries and Wildlife appreciates your interest in fishing and your support of our agency and natural resources. Revenue generated by license fees goes directly into enhancing our fisheries, providing a world-class fishery for you, your kids and future generations.

Thank you for fishing in Maine.

Governor Paul R. LePage Commissioner Chandler E. Woodcock

CONTACT US						
Region A	Sebago Lake Region	Gray Headquarters	(207) 657-2345			
Region B	Belgrade Lakes Region	Sidney Headquarters	(207) 547-5300			
Region C	Downeast Region	Jonesboro Headquarters	(207) 434-5925			
Region D	Rangeley Lakes Region	Strong Headquarters	(207) 778-3322			
Region E	Moosehead Region	Greenville Headquarters	(207) 695-3756			
Region F	Penobscot Region	Enfield Headquarters	(207) 732-4131			
Region G	Fish River Lakes Region	Ashland Headquarters	(207) 435-3231			
Main Offic	(207) 287-8000					
Research Office (Bangor headquarters)			(207) 941-4440			
To reach a game warden 24 hours a day, please contact dispatch at the						

To reach a game warden 24 hours a day, please contact dispatch at th regional communication center nearest you:

Gray Regional Communication Center Augusta Regional Communication Center Orono Regional Communication Center Houlton Communication Center 1-800-228-0857 1-800-452-4664 1-800-432-7381 1-800-924-2261

For more information visit our website: www.mefishwildlife.com





For current saltwater recreational fishing opportunities and regulations, please visit the Maine Department of Marine Resources (DMR) website at <u>www.maine.gov/dmr</u> or call the DMR at (207) 633-9500.

It is unlawful to angle for, take, or possess anadromous Atlantic salmon in all Maine waters (including all coastal waters), unless otherwise permitted by DMR. If an Atlantic salmon is incidentally hooked it should not be removed from the water, and it should be released immediately.

How to Use this Freshwater Fishing Guide

This book is a compilation of fishing spots recommended by regional fisheries biologists.

- Decide which management region you will be in. If you are not sure of the region but know the town, refer to the town list for each region on the following pages, then flip to that region in the book.
- Decide which species you would like to catch. Review the waters listed under that species to see which ponds are nearby or accessible according to the method of fishing or gear you plan to use. To see how to access the water, or determine where it is, refer to the listed map and section for the DeLorme Maine Atlas and Gazetteer.
- Consult our Fishing Rules and Regulations book for the water you want to fish in order to comply with all current regulations.

Table of Contents
Identify your Catch
State Region Map & Fish Code Key 5
Region Town List
Region A (Sebago Lake Region)
Region B (Belgrade Lakes Region)12
Region C (Downeast Region)
Region D (Rangeley Lakes Region)
Region E (Moosehead Region)
Region F (Penobscot Region)
Region G (Fish River Lakes Region)
Baitfish Identification



Photo Courtesy: Emily MacCabe

Identify your Catch

For rules and regulations purposes it is vital that you can identify your catch. Here are some simple tips that will help you identify your catch.

Landlocked Salmon (LLS)—Salmon are coldwater fish that rely on the presence of smelts for species success. They are identified by a slightly forked tail and silvery scales with small dark spots on the dorsal and lateral sides. They may sometimes appear to have a bluish coloration on their operculum (gill plate cover).

<u>Lake Trout</u> (LKT)—Lake trout, also known as togue or lakers, are coldwater fish that can grow quite large. Like salmon, they routinely prey upon smelts, but can adapt to eat other available forage including aquatic insects and smaller fish. They have a deeply forked tail, white leading edges on their fins, and can be distinguished from salmon by having creamy white spots on a gold to green background on their sides, whereas salmon have black spots on a silver background.

<u>Brook Trout</u> (BKT)— Brook trout, also known as squaretails or speckled trout, are coldwater fish that are opportunistic feeders. They will eat aquatic insects and smaller fish and thrive in clear, clean, well-oxygenated waters. Brook trout populations are heavily influenced by their environment. Brook trout can be easily identified by their red spots, each of which is surrounded by a blue halo. They have white leading edges on the fins, and a worm-like vermiculation pattern on their backs.

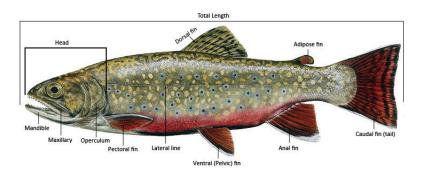
<u>Brown Trout</u> (BNT)— Brown trout are a coldwater fish capable of handling a wider range of water temperatures than most other coldwater fish. They are opportunistic feeders. They are identified by red and black spots, square tails, and a large, spotted adipose fin.

<u>Rainbow Trout</u> (RBT)— Rainbow trout are a coldwater fish capable of handling a wider range of water temperatures than most other coldwater fish. They are opportunistic feeders. They are identified by a light background with tiny dark spots on their sides and a faint to bright pinkish coloration on their operculum (gill plate cover) and down their sides. Their caudal and dorsal fins also have small dark spots.

<u>Splake (SPK)</u>— Splake are a hybrid cross between lake trout and brook trout. As a hybrid, their features may sometimes resemble one or the other parent species more. They will eat aquatic insects and smaller fish but are more resilient to temperature fluctuations than brook trout. Splake can be easily mistaken for Brook Trout or Lake Trout, but can be identified by their red spots (lacking the blue halo for which the brook trout are known), white leading edges on the fins, and a worm-like vermiculation pattern on their backs.

<u>Smallmouth Bass (SMB)</u>—Smallmouth bass are warmwater fish that are opportunistic feeders. They are distinguished from their largemouth cousins by a jaw that doesn't reach past the center of the eye. Both species have a spiny and a soft rayed dorsal fin. They may have red eyes and sometimes may have vertical dark stripes.

Largemouth Bass (LMB)—Largemouth bass are warmwater fish that can be identified by a jaw that extends past the center of their eye and by the black lateral band running down the center of their sides.

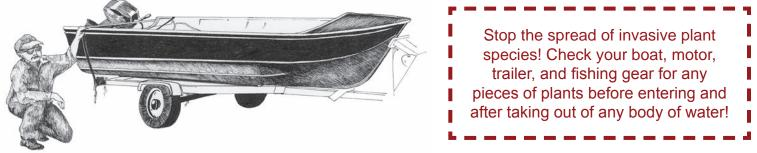




Page 3



Landlocked Salmon Photo Courtesy: Randy Spencer



Please Help Stop the Spread of Invasive Fish and Plants

Maine is lucky to have some of the country's most pristine, healthy waters that are full of aquatic diversity and trophy fish. These waters provide endless outdoor opportunities for anglers and others who recreate on them, but they are also threatened each year by invasive fish and plants.

An invasive species is any type of fish or plant that is put into a body of water where that species does not already exist. Invasive fish compete for food and habitat with native fish, may prey on smaller native fish and can forever change the natural balance of an aquatic ecosystem.

By Maine law, any sport fish must be killed immediately after the decision to keep the fish has been made. This helps stop the introduction of invasive species. It is illegal, harmful and irresponsible to move any live sport fish other than baitfish.

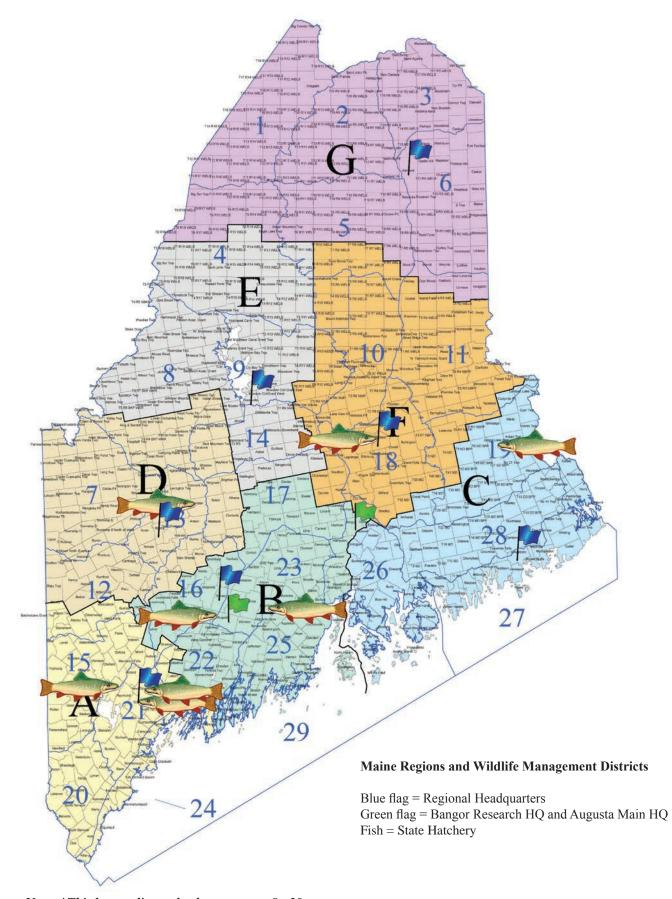
When it comes to invasive plants, some plants are more than able to strangle a body of water. These plants are fast-growing and can multiply, grow and spread into a thick blanket. This can prevent sunlight from penetrating deeper into the water and inhibit the natural growth of algae and plankton which are necessary food for small fish. Once an invasive plant kills plankton, small fish are likely to starve, which in turn can cause detrimental impacts on larger fish and the entire body of water.

Once an invasive fish or plant has established itself in a body of water, it is extremely difficult to eradicate them. Eradication efforts are costly, can carry their own risks and are not always successful. It is the duty of those who enjoy using Maine's waters to protect them against invasive species.

To prevent the spread of invasive fish, don't move any live fish (other than baitfish) and immediately kill the fish you are keeping prior to transporting. If you see or suspect someone is moving live fish, contact the Maine Warden Service immediately at 1-800-Alert-Us.

To prevent the spread of invasive plants, check your boat, motor, trailer and any other gear that touches the water. Remove any bits and pieces of plants on your gear before leaving the launch. Don't assume a dry plant is dead – some invasive plants can dry out while on equipment, re-saturate when exposed again to water and survive to spread in the next body of water it enters.

As anglers, we all take great pride in the diversity and purity of Maine's waters. We must all work together to stop the spread of invasive fish and plants so that they don't kill Maine's aquatic treasures.



Key:*This key applies to the data on pages 8 - 30.BKT = Brook TroutRBT = Rainbow TroutSPK = SplakeSMB = Smallmouth BassLKT = Lake TroutLMB = Largemouth BassLLS = Landlocked SalmonLWF = Lake WhitefishBNT = Brown TroutBBC = Blueback Char

(S) = Stocked (W) = Wild (S&W) = Mixture of Stocked and Wild

REGION A	Brunswick	Frye Island	Kittery	Newfield	Pownal	Topsham
Acton	Buckfield	Fryeburg	Lebanon	North Berwick	Raymond	Wales
Albany	Buxton	Gilead	Lewiston	North Yarmouth	Saco	Waterboro
Alfred	Cape Elizabeth	Gorham	Limerick	Norway	Sanford	Waterford
Arrowsic	Casco	Gray	Limington	Ogunquit	Scarborough	Wells
Arundel	Chebeague Island	Greene	Lisbon	Old Orchard Beach	Sebago	West Bath
Auburn	Cornish	Greenwood	Long Island	Otisfield	Shapleigh	West Paris
Baldwin	Cumberland	Harpswell	Lovell	Oxford	South Berwick	Westbrook
Batchelders Grant	Dayton	Harrison	Lyman	Paris	South Portland	Windham
Bath	Denmark	Hebron	Mason	Parsonsfield	Standish	Woodstock
Berwick	Durham	Hiram	Mechanic Falls	Phippsburg	Stoneham	Yarmouth
Biddeford	Eliot	Hollis	Minot	Poland	Stow	York
Bridgton	Falmouth	Kennebunk	Naples	Porter	Sumner	TOIK
Brownfield	Freeport	Kennebunkport	New Gloucester	Portland	Sweden	
DECIOND	Combridge	E#-	V dualaana	No.44 House	Coint Albana	Managella and
REGION B	Cambridge Camden	Fayette Frankfort	Kenduskeag Knox	North Haven Northport	Saint Albans Saint George	Vassalboro Veazie
Albion	Canaan	Freedom	Leeds	Oakland	Searsmont	Vienna
Alna	Carmel	Friendship	Levant	Orono	Searsport	Vinalhaven
Appleton	Chelsea	Gardiner	Liberty	Owls Head	Sidney	Waldo
Augusta	China	Garland	Lincolnville	Palermo	Smithfield	Waldoboro
Bangor Balfast	Clinton	Georgetown	Litchfield	Palmyra	Somerville	Warren
Belfast	Corinna	Glenburn	Livermore	Perkins	South Bristol	Washington
Belgrade	Cushing	Hallowell	Livermore Falls	Pittsfield	South Thomaston	Waterville
Belmont	Damariscotta	Hampden	Manchester	Pittston	Southport	Wayne
Benton	Detroit	Harmony	Monmouth	Plymouth	Stetson	West Gardiner
Boothbay Boothbay Harbor	Deuton Dexter	Hartford	Monroe	Prospect	Stockton Springs	West Gardiner Westport
Boothbay Harbor	Dixmont	Hartland	Montville	Readfield	Swanville	Whitefield
Bowdoin	Dresden	Hermon	Monrill	Richmond	Thomaston	Windsor
Bowdoinham	Edgecomb	Hibberts Gore	Mount Vernon	Ripley	Thorndike	Winslow
Bremen	Etna	Hope	Newburgh	Rockland	Troy	Winterport
Bristol	Exeter	Islesboro	Newcastle	Rockport	Turner	Winthrop
Brooks	Fairfield	Jackson	Newport	Rome	Union	Wiscasset
Burnham	Farmingdale	Jefferson	Nobleboro	Sabattus	Unity	Woolwich
REGION C	Centerville	Eastbrook	Lamoine	Penobscot	T19 MD BPP	T6 R1 NBPP
Addison	Charlotte	Eastport	Lubec	Perry	T22 MD	T7 SD
Alexander	Cherryfield	Eddington	Machias	Princeton	T24 MD BPP	T8 SD
Amherst	Clifton	Edmunds	Machiasport	Robinnston	T25 MD BPP	T9 SD
Aurora	Codyville	Ellsworth	Mariaville	Roque Bluffs	T26 ED BPP	Talmadge
Baileyville	Columbia	Fowler	Marion	Sedgwick	T27 MD BPP	Tremont
Bar harbor						
		Franklin	Marshfield	Sorrento	T28 MD	
	Columbia Falls	Franklin Gouldsboro	Marshfield Meddybemps	Sorrento Southwest harbor	T28 MD T30 MD BPP	Trenton
Baring	Columbia Falls Cooper	Franklin Gouldsboro Grand Lake Stream	Meddybemps	Sorrento Southwest harbor Steuben	T28 MD T30 MD BPP T31 MD BPP	
Baring Beals Island	Columbia Falls Cooper Crawfod	Gouldsboro Grand Lake Stream	Meddybemps Milbridge	Southwest harbor Steuben	T30 MD BPP T31 MD BPP	Trenton Trescott Vanceboro
Baring Beals Island Beddington	Columbia Falls Cooper	Gouldsboro	Meddybemps Milbridge Mount Desert	Southwest harbor	T30 MD BPP	Trenton Trescott
Baring Beals Island Beddington Blue Hill	Columbia Falls Cooper Crawfod Cutler	Gouldsboro Grand Lake Stream Great Pond	Meddybemps Milbridge	Southwest harbor Steuben Stonington	T30 MD BPP T31 MD BPP T34 MD	Trenton Trescott Vanceboro Verona
Baring Beals Island Beddington Blue Hill Brewer	Columbia Falls Cooper Crawfod Cutler Deblois	Gouldsboro Grand Lake Stream Great Pond Hancock	Meddybemps Milbridge Mount Desert No 21 Twp	Southwest harbor Steuben Stonington Sullivan	T30 MD BPP T31 MD BPP T34 MD T35 MD	Trenton Trescott Vanceboro Verona Waite
Baring Beals Island Beddington Blue Hill	Columbia Falls Cooper Crawfod Cutler Deblois Dedham	Gouldsboro Grand Lake Stream Great Pond Hancock Harrington	Meddybemps Milbridge Mount Desert No 21 Twp Northfield	Southwest harbor Steuben Stonington Sullivan Surry	T30 MD BPP T31 MD BPP T34 MD T35 MD T36 MD BPP	Trenton Trescott Vanceboro Verona Waite Waltham
Baring Beals Island Beddington Blue Hill Brewer Brooklin Brooksville	Columbia Falls Cooper Crawfod Cutler Deblois Dedham Deer Isle	Gouldsboro Grand Lake Stream Great Pond Hancock Harrington Holden	Meddybemps Milbridge Mount Desert No 21 Twp Northfield Orland	Southwest harbor Steuben Stonington Sullivan Surry T10 SD	T30 MD BPP T31 MD BPP T34 MD T35 MD T36 MD BPP T37 MD BPP	Trenton Trescott Vanceboro Verona Waite Waltham Wesley
Baring Beals Island Beddington Blue Hill Brewer Brooklin Brooksville Bucksport	Columbia Falls Cooper Crawfod Cutler Deblois Dedham Deer Isle Dennysville	Gouldsboro Grand Lake Stream Great Pond Hancock Harrington Holden Indian	Meddybemps Milbridge Mount Desert No 21 Twp Northfield Orland Orrington	Southwest harbor Steuben Stonington Sullivan Surry T10 SD T16 MD	T30 MD BPP T31 MD BPP T34 MD T35 MD T36 MD BPP T37 MD BPP T42 MD BPP	Trenton Trescott Vanceboro Verona Waite Waltham Wesley Whiting
Baring Beals Island Beddington Blue Hill Brewer Brooklin Brooksville	Columbia Falls Cooper Crawfod Cutler Deblois Dedham Deer Isle Dennysville Devereaux	Gouldsboro Grand Lake Stream Great Pond Hancock Harrington Holden Indian Jonesboro	Meddybemps Milbridge Mount Desert No 21 Twp Northfield Orland Orrington Osborn	Southwest harbor Steuben Stonington Sullivan Surry T10 SD T16 MD T18 ED BPP	T30 MD BPP T31 MD BPP T34 MD T35 MD T36 MD BPP T37 MD BPP T42 MD BPP T43 MD BPP	Trenton Trescott Vanceboro Verona Waite Waltham Wesley Whiting Whitneyville
Baring Beals Island Beddington Blue Hill Brewer Brooklin Brooksville Bucksport Calais Castine	Columbia Falls Cooper Crawfod Cutler Deblois Dedham Deer Isle Dennysville Devereaux Dyer	Gouldsboro Grand Lake Stream Great Pond Hancock Harrington Holden Indian Jonesboro Jonesport Lambert Lake	Meddybemps Milbridge Mount Desert No 21 Twp Northfield Orland Orrington Osborn Otis Pembroke	Southwest harbor Steuben Stonington Sullivan Surry T10 SD T16 MD T18 ED BPP T18 MD BPP	T30 MD BPP T31 MD BPP T34 MD T35 MD T36 MD BPP T37 MD BPP T42 MD BPP T43 MD BPP T5 ND BPP	Trenton Trescott Vanceboro Verona Waite Waltham Wesley Whiting Whitneyville Winter Harbor
Baring Beals Island Beddington Blue Hill Brewer Brooklin Brooksville Bucksport Calais Castine	Columbia Falls Cooper Crawfod Cutler Deblois Dedham Deer Isle Dennysville Devereaux Dyer East Machias	Gouldsboro Grand Lake Stream Great Pond Hancock Harrington Holden Indian Jonesboro Jonesport	Meddybemps Milbridge Mount Desert No 21 Twp Northfield Orland Orrington Osborn Otis	Southwest harbor Steuben Stonington Sullivan Surry T10 SD T16 MD T18 ED BPP T18 MD BPP T19 ED BPP	T30 MD BPP T31 MD BPP T34 MD T35 MD T36 MD BPP T37 MD BPP T42 MD BPP T43 MD BPP T5 ND BPP T6 ND BPP	Trenton Trescott Vanceboro Verona Waite Waltham Wesley Whiting Whitneyville
Baring Beals Island Beddington Blue Hill Brewer Brooklin Brooksville Bucksport Calais Castine REGION D Adamstown	Columbia Falls Cooper Crawfod Cutler Deblois Dedham Deer Isle Dennysville Devereaux Dyer East Machias Caratunk Carrabasset Valley	Gouldsboro Grand Lake Stream Great Pond Hancock Harrington Holden Indian Jonesboro Jonesport Lambert Lake Embden Eustis	Meddybemps Milbridge Mount Desert No 21 Twp Northfield Orland Orrington Osborn Otis Pembroke Lexington Lincoln	Southwest harbor Steuben Stonington Sullivan Surry T10 SD T16 MD T18 ED BPP T18 MD BPP T19 ED BPP Moxie Gore	T30 MD BPP T31 MD BPP T34 MD T35 MD T36 MD BPP T37 MD BPP T42 MD BPP T43 MD BPP T5 ND BPP T6 ND BPP T6 ND BPP	Trenton Trescott Vanceboro Verona Waite Waltham Wesley Whiting Whitneyville Winter Harbor The Forks Tim Pond
Baring Beals Island Beddington Blue Hill Brewer Brooklin Brooksville Bucksport Calais Castine REGION D Adamstown Alder Stream	Columbia Falls Cooper Crawfod Cutler Deblois Dedham Deer Isle Dennysville Devereaux Dyer East Machias	Gouldsboro Grand Lake Stream Great Pond Hancock Harrington Holden Indian Jonesboro Jonesport Lambert Lake	Meddybemps Milbridge Mount Desert No 21 Twp Northfield Orland Orrington Osborn Otis Pembroke Lexington	Southwest harbor Steuben Stonington Sullivan Surry T10 SD T16 MD T18 ED BPP T18 MD BPP T19 ED BPP Moxie Gore New Portland	T30 MD BPP T31 MD BPP T34 MD T35 MD T36 MD BPP T37 MD BPP T42 MD BPP T43 MD BPP T5 ND BPP T6 ND BPP	Trenton Trescott Vanceboro Verona Waite Waltham Wesley Whiting Whitneyville Winter Harbor The Forks
Baring Beals Island Beddington Blue Hill Brewer Brooklin Brooksville Bucksport Calais Castine REGION D Adamstown Alder Stream Andover	Columbia Falls Cooper Crawfod Cutler Deblois Dedham Deer Isle Dennysville Devereaux Dyer East Machias Caratunk Carrabasset Valley Carrying Place	Gouldsboro Grand Lake Stream Great Pond Hancock Harrington Holden Indian Jonesboro Jonesport Lambert Lake Embden Eustis Farmington	Meddybemps Milbridge Mount Desert No 21 Twp Northfield Orland Orrington Osborn Otis Pembroke Lexington Lincoln Lower Cupsuptic	Southwest harbor Steuben Stonington Sullivan Surry T10 SD T16 MD T18 ED BPP T18 MD BPP T19 ED BPP Moxie Gore New Portland New Sharon	T30 MD BPP T31 MD BPP T34 MD T35 MD T36 MD BPP T37 MD BPP T42 MD BPP T43 MD BPP T5 ND BPP T6 ND BPP T6 ND BPP	Trenton Trescott Vanceboro Verona Waite Waltham Wesley Whiting Whitneyville Winter Harbor The Forks Tim Pond Township 6
Baring Beals Island Beddington Blue Hill Brewer Brooklin Brooksville Bucksport Calais Castine REGION D Adamstown Alder Stream Andover Anson	Columbia Falls Cooper Crawfod Cutler Deblois Dedham Deer Isle Dennysville Devereaux Dyer East Machias Caratunk Carrabasset Valley Carrying Place Carthage	Gouldsboro Grand Lake Stream Great Pond Hancock Harrington Holden Indian Jonesboro Jonesport Lambert Lake Embden Eustis Farmington Flagstaff	Meddybemps Milbridge Mount Desert No 21 Twp Northfield Orland Orrington Osborn Otis Pembroke Lexington Lincoln Lower Cupsuptic Lower Enchanted	Southwest harbor Steuben Stonington Sullivan Surry T10 SD T16 MD T18 ED BPP T18 MD BPP T19 ED BPP Moxie Gore New Portland New Sharon New Vineyard	T30 MD BPP T31 MD BPP T34 MD T35 MD T36 MD BPP T37 MD BPP T42 MD BPP T43 MD BPP T5 ND BPP T6 ND BPP T6 ND BPP Richardstown Riley Roxbury Rumford	Trenton Trescott Vanceboro Verona Waite Waltham Wesley Whiting Whitneyville Winter Harbor The Forks Tim Pond Township 6 Township C
Baring Beals Island Beddington Blue Hill Brewer Brooklin Brooksville Bucksport Calais Castine RECGION D Adamstown Alder Stream Andover Anson Athens	Columbia Falls Cooper Crawfod Cutler Deblois Dedham Deer Isle Dennysville Devereaux Dyer East Machias Caratunk Carrabasset Valley Carrying Place Carthage Chain of Ponds	Gouldsboro Grand Lake Stream Great Pond Hancock Harrington Holden Indian Jonesboro Jonesport Lambert Lake Embden Eustis Farmington Flagstaff Freeman	Meddybemps Milbridge Mount Desert No 21 Twp Northfield Orland Orrington Osborn Otis Pembroke Lexington Lincoln Lower Cupsuptic Lower Enchanted Lynchtown	Southwest harbor Steuben Stonington Sullivan Surry T10 SD T16 MD T18 ED BPP T18 MD BPP T19 ED BPP Moxie Gore New Portland New Sharon New Vineyard Newry	T30 MD BPP T31 MD BPP T34 MD T35 MD T36 MD BPP T37 MD BPP T42 MD BPP T42 MD BPP T43 MD BPP T5 ND BPP T6 ND BPP T6 ND BPP Richardstown Riley Roxbury Rumford Salem	Trenton Trescott Vanceboro Verona Waite Waltham Wesley Whiting Whitneyville Winter Harbor The Forks Tim Pond Township 6 Township C Township D
Baring Beals Island Beddington Blue Hill Brewer Brooklin Brooksville Bucksport Calais Castine REGION D Adamstown Alder Stream Andover Anson Athens Avon	Columbia Falls Cooper Crawfod Cutler Deblois Dedham Deer Isle Dennysville Devereaux Dyer East Machias Caratunk Carrabasset Valley Carrying Place Carthage Chain of Ponds Chase Stream	Gouldsboro Grand Lake Stream Great Pond Hancock Harrington Holden Indian Jonesboro Jonesport Lambert Lake Embden Eustis Farmington Flagstaff Freeman Grafton	Meddybemps Milbridge Mount Desert No 21 Twp Northfield Orland Orrington Osborn Otis Pembroke Lexington Lincoln Lower Cupsuptic Lower Enchanted Lynchtown Madison	Southwest harbor Steuben Stonington Sullivan Surry T10 SD T16 MD T18 ED BPP T18 ED BPP T18 MD BPP T19 ED BPP Moxie Gore New Portland New Sharon New Vineyard Newry Norridgewock	T30 MD BPP T31 MD BPP T34 MD T35 MD T36 MD BPP T37 MD BPP T42 MD BPP T42 MD BPP T43 MD BPP T5 ND BPP T6 ND BPP T6 ND BPP Richardstown Riley Roxbury Rumford Salem Sandy River Plt. Seven Ponds	Trenton Trescott Vanceboro Verona Waite Waltham Wesley Whiting Whitneyville Winter Harbor The Forks Tim Pond Township 6 Township C Township D Township E Upper Cupsuptic
Baring Beals Island Beddington Blue Hill Brewer Brooklin Brooksville Bucksport Calais Castine RECGION D Adamstown Alder Stream Andover Anson Athens Avon Bald Mountain	Columbia Falls Cooper Crawfod Cutler Deblois Dedham Deer Isle Dennysville Devereaux Dyer East Machias Caratunk Carrabasset Valley Carrying Place Carthage Chain of Ponds Chase Stream Chesterville	Gouldsboro Grand Lake Stream Great Pond Hancock Harrington Holden Indian Jonesboro Jonesport Lambert Lake Embden Eustis Farmington Flagstaff Freeman Grafton Hanover	Meddybemps Milbridge Mount Desert No 21 Twp Northfield Orland Orrington Osborn Otis Pembroke Lexington Lincoln Lower Cupsuptic Lower Enchanted Lynchtown Madison Madrid	Southwest harbor Steuben Stonington Sullivan Surry T10 SD T16 MD T18 ED BPP T18 ED BPP T18 MD BPP T19 ED BPP Moxie Gore New Portland New Sharon New Vineyard Newry Norridgewock Parkertown	T30 MD BPP T31 MD BPP T34 MD T35 MD T36 MD BPP T37 MD BPP T42 MD BPP T42 MD BPP T43 MD BPP T5 ND BPP T6 ND BPP T6 ND BPP Richardstown Riley Roxbury Rumford Salem Sandy River Plt.	Trenton Trescott Vanceboro Verona Waite Waltham Wesley Whiting Whitneyville Winter Harbor The Forks Tim Pond Township 6 Township C Township D Township E
Baring Beals Island Beddington Blue Hill Brewer Brooklin Brooksville Bucksport Calais Castine RECGION D Adamstown Alder Stream Andover Anson Athens Avon Bald Mountain Bethel	Columbia Falls Cooper Crawfod Cutler Deblois Dedham Deer Isle Dennysville Devereaux Dyer East Machias Caratunk Carrabasset Valley Carrying Place Carthage Chain of Ponds Chase Stream Chesterville Coburn Gore Concord	Gouldsboro Grand Lake Stream Great Pond Hancock Harrington Holden Indian Jonesboro Jonesport Lambert Lake Embden Eustis Farmington Flagstaff Freeman Grafton Hanover Highland Plt. Indian Stream	Meddybemps Milbridge Mount Desert No 21 Twp Northfield Orland Orrington Osborn Otis Pembroke Lexington Lincoln Lower Cupsuptic Lower Enchanted Lynchtown Madison Madrid Magalloway	Southwest harbor Steuben Stonington Sullivan Surry T10 SD T16 MD T18 ED BPP T18 ED BPP T18 ED BPP T19 ED BPP Moxie Gore New Portland New Sharon New Vineyard Newry Norridgewock Parkertown Parmachenee	T30 MD BPP T31 MD BPP T34 MD T35 MD T36 MD BPP T37 MD BPP T42 MD BPP T42 MD BPP T43 MD BPP T5 ND BPP T6 ND BPP T6 ND BPP Richardstown Riley Roxbury Rumford Salem Sandy River Plt. Seven Ponds Skowhegan Solon	Trenton Trescott Vanceboro Verona Waite Waltham Wesley Whiting Whitneyville Winter Harbor The Forks Tim Pond Township 6 Township C Township D Township E Upper Cupsuptic Upton
Baring Beals Island Beddington Blue Hill Brewer Brooklin Brooksville Bucksport Calais Castine RECGION D Adamstown Alder Stream Andover Anson Athens Avon Bald Mountain Bethel Bigelow	Columbia Falls Cooper Crawfod Cutler Deblois Dedham Deer Isle Dennysville Devereaux Dyer East Machias Caratunk Carrabasset Valley Carrying Place Carthage Chain of Ponds Chase Stream Chesterville Coburn Gore	Gouldsboro Grand Lake Stream Great Pond Hancock Harrington Holden Indian Jonesboro Jonesport Lambert Lake Embden Eustis Farmington Flagstaff Freeman Grafton Hanover Highland Plt.	Meddybemps Milbridge Mount Desert No 21 Twp Northfield Orland Orrington Osborn Otis Pembroke Lexington Lincoln Lower Cupsuptic Lower Enchanted Lynchtown Madison Madrid Magalloway Massachusetts Gore	Southwest harbor Steuben Stonington Sullivan Surry T10 SD T16 MD T18 ED BPP T18 ED BPP T19 ED BPP Moxie Gore New Portland New Sharon New Vineyard Newry Norridgewock Parkertown Parmachenee Perkins Peru	T30 MD BPP T31 MD BPP T34 MD T35 MD T36 MD BPP T37 MD BPP T42 MD BPP T42 MD BPP T43 MD BPP T5 ND BPP T6 ND BPP T6 ND BPP Richardstown Riley Roxbury Rumford Salem Sandy River Plt. Seven Ponds Skowhegan	Trenton Trescott Vanceboro Verona Waite Waltham Wesley Whiting Whitneyville Winter Harbor The Forks Tim Pond Township 6 Township C Township D Township E Upper Cupsuptic Upton Weld
Baring Beals Island Beddington Blue Hill Brewer Brooklin Brooksville Bucksport Calais Castine RECGION D Adamstown Alder Stream Andover Anson Athens Avon Bald Mountain Bethel Bigelow Bingham	Columbia Falls Cooper Crawfod Cutler Deblois Dedham Deer Isle Dennysville Devereaux Dyer East Machias Caratunk Carrabasset Valley Carrying Place Carthage Chain of Ponds Chase Stream Chesterville Coburn Gore Concord Coplin Plt.	Gouldsboro Grand Lake Stream Great Pond Hancock Harrington Holden Indian Jonesboro Jonesport Lambert Lake Embden Eustis Farmington Flagstaff Freeman Grafton Hanover Highland Plt. Indian Stream Industry	Meddybemps Milbridge Mount Desert No 21 Twp Northfield Orland Orrington Osborn Otis Pembroke Lexington Lincoln Lower Cupsuptic Lower Enchanted Lynchtown Madison Madrid Magalloway Massachusetts	Southwest harbor Steuben Stonington Sullivan Surry T10 SD T16 MD T18 ED BPP T18 ED BPP T19 ED BPP T19 ED BPP Moxie Gore New Portland New Sharon New Vineyard Newry Norridgewock Parkertown Parmachenee Perkins	T30 MD BPP T31 MD BPP T34 MD T35 MD T36 MD BPP T37 MD BPP T42 MD BPP T42 MD BPP T43 MD BPP T5 ND BPP T6 ND BPP T6 ND BPP Richardstown Riley Roxbury Rumford Salem Sandy River Plt. Seven Ponds Skowhegan Solon Squaretown	Trenton Trescott Vanceboro Verona Waite Waltham Wesley Whiting Whitneyville Winter Harbor The Forks Tim Pond Township 6 Township C Township D Township E Upper Cupsuptic Upton Weld West Forks Wilton
Baring Beals Island Beddington Blue Hill Brewer Brooklin Brooksville Bucksport Calais Castine RECGION D Adamstown Alder Stream Andover Anson Athens Avon Bald Mountain Bethel Bigelow Bingham Bowmantown	Columbia Falls Cooper Crawfod Cutler Deblois Dedham Deer Isle Dennysville Devereaux Dyer East Machias Caratunk Carrabasset Valley Carrying Place Carthage Chain of Ponds Chase Stream Chesterville Coburn Gore Concord Coplin Plt. Cornivlle	Gouldsboro Grand Lake Stream Great Pond Hancock Harrington Holden Indian Jonesboro Jonesport Lambert Lake Embden Eustis Farmington Flagstaff Freeman Grafton Hanover Highland Plt. Indian Stream Industry Jay Jim Pond	Meddybemps Milbridge Mount Desert No 21 Twp Northfield Orland Orrington Osborn Otis Pembroke Lexington Lincoln Lower Cupsuptic Lower Enchanted Lynchtown Madison Madrid Magalloway Massachusetts Gore Mayfield	Southwest harbor Steuben Stonington Sullivan Surry T10 SD T16 MD T18 ED BPP T18 ED BPP T19 ED BPP T19 ED BPP Moxie Gore New Portland New Sharon New Vineyard Newry Norridgewock Parkertown Parmachenee Perkins Peru Phillips Pierce Pond	T30 MD BPP T31 MD BPP T34 MD T35 MD T36 MD BPP T37 MD BPP T42 MD BPP T42 MD BPP T5 ND BPP T6 ND BPP T6 ND BPP T6 ND BPP Richardstown Riley Roxbury Rumford Salem Sandy River Plt. Seven Ponds Skowhegan Solon Squaretown Starks Stetsontown	Trenton Trescott Vanceboro Verona Waite Waltham Wesley Whiting Whitneyville Winter Harbor The Forks Tim Pond Township 6 Township C Township D Township E Upper Cupsuptic Upton Weld West Forks
Baring Beals Island Beddington Blue Hill Brewer Brooklin Brooksville Bucksport Calais Castine RECGION D Adamstown Alder Stream Andover Andover Andover Andover Anson Athens Avon Bald Mountain Bethel Bigelow Bingham Bowmantown Bowtown	Columbia Falls Cooper Crawfod Cutler Deblois Dedham Deer Isle Dennysville Devereaux Dyer East Machias Caratunk Carrabasset Valley Carrying Place Carthage Chain of Ponds Chase Stream Chesterville Coburn Gore Concord Coplin Plt. Cornivlle Dallas Plt.	Gouldsboro Grand Lake Stream Great Pond Hancock Harrington Holden Indian Jonesboro Jonesport Lambert Lake Embden Eustis Farmington Flagstaff Freeman Grafton Hanover Highland Plt. Indian Stream Industry Jay Jim Pond Kibby	Meddybemps Milbridge Mount Desert No 21 Twp Northfield Orland Orrington Osborn Otis Pembroke Lexington Lincoln Lower Cupsuptic Lower Enchanted Lynchtown Madison Madrid Magalloway Massachusetts Gore Mayfield Mercer	Southwest harbor Steuben Stonington Sullivan Surry T10 SD T16 MD T18 ED BPP T18 MD BPP T19 ED BPP Moxie Gore New Portland New Sharon New Vineyard Newry Norridgewock Parkertown Parmachenee Perkins Peru Phillips Pierce Pond Pleasant Ridge Plt.	T30 MD BPP T31 MD BPP T34 MD T35 MD T36 MD BPP T37 MD BPP T42 MD BPP T42 MD BPP T43 MD BPP T5 ND BPP T6 ND BPP T6 ND BPP Richardstown Riley Roxbury Rumford Salem Sandy River Plt. Seven Ponds Skowhegan Solon Squaretown Starks	Trenton Trescott Vanceboro Verona Waite Waltham Wesley Whiting Whitneyville Winter Harbor The Forks Tim Pond Township 6 Township C Township D Township E Upper Cupsuptic Upton Weld West Forks Wilton
Baring Beals Island Beddington Blue Hill Brewer Brooklin Brooksville Bucksport Calais Castine	Columbia Falls Cooper Crawfod Cutler Deblois Dedham Deer Isle Dennysville Devereaux Dyer East Machias Caratunk Carrabasset Valley Carrying Place Carthage Chain of Ponds Chase Stream Chesterville Coburn Gore Concord Concord Coplin Plt. Cornivlle Dallas Plt. Davis	Gouldsboro Grand Lake Stream Great Pond Hancock Harrington Holden Indian Jonesboro Jonesport Lambert Lake Embden Eustis Farmington Flagstaff Freeman Grafton Hanover Highland Plt. Indian Stream Industry Jay Jim Pond	Meddybemps Milbridge Mount Desert No 21 Twp Northfield Orland Orrington Osborn Otis Pembroke Lexington Lincoln Lower Cupsuptic Lower Enchanted Lynchtown Madison Madrid Magalloway Massachusetts Gore Mayfield Mercer Mexico	Southwest harbor Steuben Stonington Sullivan Surry T10 SD T16 MD T18 ED BPP T18 ED BPP T19 ED BPP T19 ED BPP Moxie Gore New Portland New Sharon New Vineyard Newry Norridgewock Parkertown Parmachenee Perkins Peru Phillips Pierce Pond	T30 MD BPP T31 MD BPP T34 MD T35 MD T36 MD BPP T37 MD BPP T42 MD BPP T42 MD BPP T43 MD BPP T5 ND BPP T6 ND BPP T6 ND BPP T6 ND BPP Richardstown Riley Roxbury Rumford Salem Sandy River Plt. Seven Ponds Skowhegan Solon Squaretown Starks Stetsontown Strong	Trenton Trescott Vanceboro Verona Waite Waltham Wesley Whiting Whitneyville Winter Harbor The Forks Tim Pond Township 6 Township C Township D Township E Upper Cupsuptic Upton Weld West Forks Wilton

DECIONE		TT 1	D'	G1 :	TO DIS WELG	TT DISNELO
<u>REGION E</u>	Bowdoin College	Hammond	Pittston Academy	Skinner	T5 R15 WELS	T7 R15 WELS
Abbot	Grant West	Hobbstown	Grant	Solidertown	T5 R17 WELS	T7 R16 WELS
Alder Brook	Bradstreet	Holeb	Plymouth	Spencer Bay	T5 R18 WELS	T7 R17 WELS
Appleton	Brassua	Jackman	Prentiss	T1 R11 WELS	T5 R19 WELS	T7 R17 WELS
Atkinson	Chesuncook	Johnson Mountain	Rainbow	T1 R12 WELS	T5 R20 WELS	T7 R18 WELS
Attean	Comstock	Kingsbury	Rockwood Strip	T1 R13 WELS	T5 R6 BKP WKR	T7 R19 WELS
Bald Mountain	Days Academy	Lily Bay	Russell Pond	T2 R12 WELS	T5 R7 BKP WKR	T7 R9 NWP
Barnard Twp.	Grant	Little Squaw	Saint John	T3 R11 WELS	T6 R11 WELS	T8 R14 WELS
Beattie	Dennistown Plt.	Lobster	Sandwich	T3 R13 WELS	T6 R12 WELS	T8 R15 WELS
Beaver cove	Dole Brook	Long Pond	Academy	T4 R12 WELS	T6 R13 WELS	TA R11 WELS
Big Six	Dover-Foxcroft	Lowelltown	Grant	T4 R13 WELS	T6 R14 WELS	Thorndike Twp.
Big Squaw	Elliotsville	Merrill Strip	Sandy Bay	T4 R14 WELS	T6 R15 WELS	Upper Enchanted
Big W Twp.	Elm Stream	Misery	Sangerville	T4 R11 WELS	T6 R17 WELS	Wellington
Blake Gore	Forsyth	Monson	Sapling	T4 R15 WELS	T6 R18 WELS	West Middlesex
	Frenchtown	Moose River	Sebec	T4 R5 NBKR	T7 R11 WELS	Canal Grant
Blanchard	Gorham Gore	Parkman	Seboomook	T5 R11 WELS	T7 R12 WELS	Willimantic
Bowdoin College	Greenville	Perlin Pond	Shawtown	T5 R12 WELS	T7 R13 WELS	winninantic
Grant East		Perini Polid				
Bowerbank	Guilford		Shirley	T5 R14 WELS	T7 R14 WELS	
	P 0.14					TO DATES
<u>REGION F</u>	Enfield	Lagrange	North Yarmouth	T11 R3 NBPP	T4 R3 WELS	T8 R3 NBPP
Alton	Forest	Lake View Plt.	Academy Grant	T2 R10 WELS	T4 R7 WELS	T8 R4 NBPP
Amity	Forest City	Lakeville	Old Town	T2 R4 WELS	T4 R8 WELS	TA R10 WELS
Argyle	Forstown	Lee	Orient	T2 R8 WELS	T4 R9 NWP	TA R2 WELS
Bancroft	Glenwood	Lincoln	Orneville	T2 R9 NWP	T4 R9 WELS	TA R7 WELS
Benedicta	Grand Falls	Long A Township	Passadumkeag	T2 R9 WELS	T40 MD	TB R10 WELS
Bradford	Greenbush	Lowell	Patten	T3 Indian Purchase	T41 MD	TB R11 WELS
Bradley	Greenfield	Macwahoc Plt.	Prentiss	T3 ND	T5 R1 NBPP	Topsfield
Brookton	Grindstone	Mattamiscontis	Reed Plt.	T3 R1 NBPP	T5 R7 WELS	Trout Brook
Brownville	Haynesville	Mattawamkeag	Seboeis Plt.	T3 R10 WELS	T5 R8 WELS	Upper Molunkus
Burlington	Herseytown	Maxfield	Sherman	T3 R3 WELS	T5 R9 NWP	Webster Plt.
	Hopkins Academy	Medford	Silver Ridge	T3 R4 WELS	T5 R9 WELS	Weston
Carroll Plt.	Grant	Medway	Solidertown	T3 R7 WELS	T6 R10 WELS	Williamsburg
Cary Plt.	Howland	Milford	Springfield	T3 R8 WELS	T6 R6 WELS	Winn
Charleston						Woodville
Chester	Hudson	Millinocket	Staceybille	T3 R9 NWP	T6 R7 WELS	woodville
Corinth	Island Falls	Molunkus	Summit	T32 MD	T6 R8 WELS	
Crystal	Katahdin Iron	Mount Chase	T1 R10 WELS	T39 MD	T7 R10 WELS	
Danforth	Works	Mount Katahdin	T1 R5 WELS	T4 Indian Purchase	T7 R7 WELS	
Drew Plt.	Kingman	Nesourdnahunk	T1 R6 WELS	T4 ND	T7 R8 WELS	
Edinburg	Kossuth		T1 R9 WELS	T4 R10 WELS	T7 R9 WELS	
DE GYON G						
	T		TIO DIO NUELO	TIADOUELO	T17 D 4 WELG	TO DIA WELC
<u>REGION G</u>	Limestone	T10 R11 WELS	T12 R13 WELS	T14 R6 WELS	T17 R4 WELS	T9 R13 WELS
Allagash	Linneus	T10 R10 WELS	T12 R14 WELS	T14 R7 WELS	T17 R5 WELS	T9 R14 WELS
Allagash Ashland	Linneus Littleton	T10 R10 WELS T10 R12 WELS	T12 R14 WELS T12 R15 WELS	T14 R7 WELS T14 R8 WELS	T17 R5 WELS T18 R10 WELS	T9 R14 WELS T9 R15 WELS
Allagash	Linneus Littleton Ludlow	T10 R10 WELS T10 R12 WELS T10 R13 WELS	T12 R14 WELS T12 R15 WELS T12 R16 WELS	T14 R7 WELS T14 R8 WELS T14 R9 WELS	T17 R5 WELS T18 R10 WELS T18 R11 WELS	T9 R14 WELS T9 R15 WELS T9 R16 WELS
Allagash Ashland	Linneus Littleton Ludlow Madawaska	T10 R10 WELS T10 R12 WELS T10 R13 WELS T10 R14 WELS	T12 R14 WELS T12 R15 WELS T12 R16 WELS T12 R17 WELS	T14 R7 WELS T14 R8 WELS T14 R9 WELS T15 R 15 WELS	T17 R5 WELS T18 R10 WELS T18 R11 WELS T18 R12 WELS	T9 R14 WELS T9 R15 WELS T9 R16 WELS T9 R17 WELS
Allagash Ashland Big Ten	Linneus Littleton Ludlow Madawaska Mapleton	T10 R10 WELS T10 R12 WELS T10 R13 WELS T10 R14 WELS T10 R15 WELS	T12 R14 WELS T12 R15 WELS T12 R16 WELS T12 R17 WELS T12 R7 WELS	T14 R7 WELS T14 R8 WELS T14 R9 WELS T15 R 15 WELS T15 R10 WELS	T17 R5 WELS T18 R10 WELS T18 R11 WELS T18 R12 WELS T18 R13 WELS	T9 R14 WELS T9 R15 WELS T9 R16 WELS T9 R17 WELS T9 R18 WELS
Allagash Ashland Big Ten Big Twenty	Linneus Littleton Ludlow Madawaska Mapleton Masardis	T10 R10 WELS T10 R12 WELS T10 R13 WELS T10 R14 WELS T10 R15 WELS T10 R16 WELS	T12 R14 WELS T12 R15 WELS T12 R16 WELS T12 R17 WELS T12 R7 WELS T12 R8 WELS	T14 R7 WELS T14 R8 WELS T14 R9 WELS T15 R 15 WELS T15 R10 WELS T15 R11 WELS	T17 R5 WELS T18 R10 WELS T18 R11 WELS T18 R12 WELS T18 R13 WELS T19 R11 WELS	T9 R14 WELS T9 R15 WELS T9 R16 WELS T9 R17 WELS T9 R18 WELS T9 R3 WELS
Allagash Ashland Big Ten Big Twenty Blaine	Linneus Littleton Ludlow Madawaska Mapleton Masardis Merrill	T10 R10 WELS T10 R12 WELS T10 R13 WELS T10 R14 WELS T10 R15 WELS	T12 R14 WELS T12 R15 WELS T12 R16 WELS T12 R17 WELS T12 R7 WELS	T14 R7 WELS T14 R8 WELS T14 R9 WELS T15 R 15 WELS T15 R10 WELS	T17 R5 WELS T18 R10 WELS T18 R11 WELS T18 R12 WELS T18 R13 WELS	T9 R14 WELS T9 R15 WELS T9 R16 WELS T9 R17 WELS T9 R18 WELS T9 R3 WELS T9 R4 WELS
Allagash Ashland Big Ten Big Twenty Blaine Bridgewater	Linneus Littleton Ludlow Madawaska Mapleton Masardis	T10 R10 WELS T10 R12 WELS T10 R13 WELS T10 R14 WELS T10 R15 WELS T10 R16 WELS	T12 R14 WELS T12 R15 WELS T12 R16 WELS T12 R17 WELS T12 R7 WELS T12 R8 WELS	T14 R7 WELS T14 R8 WELS T14 R9 WELS T15 R 15 WELS T15 R10 WELS T15 R11 WELS	T17 R5 WELS T18 R10 WELS T18 R11 WELS T18 R12 WELS T18 R13 WELS T19 R11 WELS	T9 R14 WELS T9 R15 WELS T9 R16 WELS T9 R17 WELS T9 R18 WELS T9 R3 WELS
Allagash Ashland Big Ten Big Twenty Blaine Bridgewater Caribou	Linneus Littleton Ludlow Madawaska Mapleton Masardis Merrill	T10 R10 WELS T10 R12 WELS T10 R13 WELS T10 R14 WELS T10 R15 WELS T10 R16 WELS T10 R3 WELS	T12 R14 WELS T12 R15 WELS T12 R16 WELS T12 R17 WELS T12 R7 WELS T12 R8 WELS T12 R9 WELS	T14 R7 WELS T14 R8 WELS T14 R9 WELS T15 R 15 WELS T15 R10 WELS T15 R11 WELS T15 R12 WELS	T17 R5 WELS T18 R10 WELS T18 R11 WELS T18 R12 WELS T18 R13 WELS T19 R11 WELS T19 R12 WELS	T9 R14 WELS T9 R15 WELS T9 R16 WELS T9 R17 WELS T9 R18 WELS T9 R3 WELS T9 R4 WELS
Allagash Ashland Big Ten Big Twenty Blaine Bridgewater Caribou Caste Hill Caswell	Linneus Littleton Ludlow Madawaska Mapleton Masardis Merrill Monticello	T10 R10 WELS T10 R12 WELS T10 R13 WELS T10 R14 WELS T10 R15 WELS T10 R16 WELS T10 R3 WELS T10 R6 WELS	T12 R14 WELS T12 R15 WELS T12 R16 WELS T12 R17 WELS T12 R7 WELS T12 R8 WELS T12 R9 WELS T13 R10 WELS	T14 R7 WELS T14 R8 WELS T14 R9 WELS T15 R 15 WELS T15 R10 WELS T15 R11 WELS T15 R12 WELS T15 R13 WELS	T17 R5 WELS T18 R10 WELS T18 R11 WELS T18 R12 WELS T18 R13 WELS T19 R11 WELS T19 R12 WELS T7 R5 WELS	T9 R14 WELS T9 R15 WELS T9 R16 WELS T9 R17 WELS T9 R18 WELS T9 R3 WELS T9 R4 WELS T9 R5 WELS
Allagash Ashland Big Ten Big Twenty Blaine Bridgewater Caribou Caste Hill Caswell Chapman	Linneus Littleton Ludlow Madawaska Mapleton Masardis Merrill Monticello Moro Plt.	T10 R10 WELS T10 R12 WELS T10 R13 WELS T10 R14 WELS T10 R15 WELS T10 R16 WELS T10 R3 WELS T10 R6 WELS T10 R7 WELS	T12 R14 WELS T12 R15 WELS T12 R16 WELS T12 R17 WELS T12 R7 WELS T12 R8 WELS T12 R9 WELS T13 R10 WELS T13 R11 WELS	T14 R7 WELS T14 R8 WELS T14 R9 WELS T15 R 15 WELS T15 R10 WELS T15 R11 WELS T15 R12 WELS T15 R13 WELS T15 R14 WELS	T17 R5 WELS T18 R10 WELS T18 R11 WELS T18 R12 WELS T18 R13 WELS T19 R11 WELS T19 R12 WELS T7 R5 WELS T7 R6 WELS	T9 R14 WELS T9 R15 WELS T9 R16 WELS T9 R17 WELS T9 R18 WELS T9 R3 WELS T9 R4 WELS T9 R5 WELS T9 R7 WELS
Allagash Ashland Big Ten Big Twenty Blaine Bridgewater Caribou Caste Hill Caswell Chapman Connor	Linneus Littleton Ludlow Madawaska Mapleton Masardis Merrill Monticello Moro Plt. Nashville Plt.	T10 R10 WELS T10 R12 WELS T10 R13 WELS T10 R14 WELS T10 R15 WELS T10 R16 WELS T10 R3 WELS T10 R6 WELS T10 R7 WELS T10 R8 WELS T10 R9 WELS	T12 R14 WELS T12 R15 WELS T12 R16 WELS T12 R17 WELS T12 R7 WELS T12 R8 WELS T12 R9 WELS T13 R10 WELS T13 R11 WELS T13 R12 WELS T13 R13 WELS	T14 R7 WELS T14 R8 WELS T14 R9 WELS T15 R 15 WELS T15 R10 WELS T15 R11 WELS T15 R12 WELS T15 R13 WELS T15 R14 WELS T15 R5 WELS	T17 R5 WELS T18 R10 WELS T18 R11 WELS T18 R12 WELS T18 R13 WELS T19 R11 WELS T19 R12 WELS T7 R5 WELS T7 R6 WELS T8 R18 WELS T8 R10 WELS	T9 R14 WELS T9 R15 WELS T9 R16 WELS T9 R17 WELS T9 R18 WELS T9 R3 WELS T9 R4 WELS T9 R5 WELS T9 R7 WELS T9 R8 WELS T9 R9 WELS
Allagash Ashland Big Ten Big Twenty Blaine Bridgewater Caribou Caste Hill Caswell Chapman Connor Cyr Plt.	Linneus Littleton Ludlow Madawaska Mapleton Masardis Merrill Monticello Moro Plt. Nashville Plt. New Canada New Limerick	T10 R10 WELS T10 R12 WELS T10 R13 WELS T10 R14 WELS T10 R15 WELS T10 R16 WELS T10 R3 WELS T10 R6 WELS T10 R7 WELS T10 R8 WELS T10 R9 WELS T11 R10 WELS	T12 R14 WELS T12 R15 WELS T12 R16 WELS T12 R17 WELS T12 R7 WELS T12 R8 WELS T12 R9 WELS T13 R10 WELS T13 R11 WELS T13 R12 WELS T13 R13 WELS T13 R14 WELS	T14 R7 WELS T14 R8 WELS T14 R9 WELS T15 R 15 WELS T15 R10 WELS T15 R11 WELS T15 R12 WELS T15 R13 WELS T15 R14 WELS T15 R5 WELS T15 R6 WELS T15 R8 WELS	T17 R5 WELS T18 R10 WELS T18 R11 WELS T18 R12 WELS T18 R13 WELS T19 R11 WELS T19 R12 WELS T7 R5 WELS T7 R6 WELS T8 R18 WELS T8 R10 WELS T8 R11 WELS	T9 R14 WELS T9 R15 WELS T9 R16 WELS T9 R17 WELS T9 R18 WELS T9 R3 WELS T9 R4 WELS T9 R5 WELS T9 R7 WELS T9 R8 WELS T9 R9 WELS TD R2 WELS
Allagash Ashland Big Ten Big Twenty Blaine Bridgewater Caribou Caste Hill Caswell Chapman Connor Cyr Plt. Dudley	Linneus Littleton Ludlow Madawaska Mapleton Masardis Merrill Monticello Moro Plt. Nashville Plt. New Canada New Limerick New Sweden	T10 R10 WELS T10 R12 WELS T10 R13 WELS T10 R14 WELS T10 R15 WELS T10 R16 WELS T10 R3 WELS T10 R6 WELS T10 R7 WELS T10 R8 WELS T10 R9 WELS T11 R10 WELS T11 R11 WELS	T12 R14 WELS T12 R15 WELS T12 R16 WELS T12 R17 WELS T12 R7 WELS T12 R8 WELS T12 R9 WELS T13 R10 WELS T13 R11 WELS T13 R12 WELS T13 R13 WELS T13 R14 WELS T13 R15 WELS	T14 R7 WELS T14 R8 WELS T14 R9 WELS T15 R 15 WELS T15 R10 WELS T15 R10 WELS T15 R12 WELS T15 R12 WELS T15 R14 WELS T15 R5 WELS T15 R6 WELS T15 R8 WELS T15 R9 WELS	T17 R5 WELS T18 R10 WELS T18 R11 WELS T18 R12 WELS T18 R13 WELS T19 R11 WELS T19 R12 WELS T7 R5 WELS T7 R6 WELS T8 R18 WELS T8 R10 WELS T8 R11 WELS T8 R16 WELS	T9 R14 WELS T9 R15 WELS T9 R16 WELS T9 R17 WELS T9 R18 WELS T9 R3 WELS T9 R4 WELS T9 R5 WELS T9 R7 WELS T9 R8 WELS T9 R9 WELS TD R2 WELS Van Buren
Allagash Ashland Big Ten Big Twenty Blaine Bridgewater Caribou Caste Hill Caswell Chapman Connor Cyr Plt. Dudley Dyer Brook	Linneus Littleton Ludlow Madawaska Mapleton Masardis Merrill Monticello Moro Plt. Nashville Plt. New Canada New Limerick New Sweden Oakfield	T10 R10 WELS T10 R12 WELS T10 R13 WELS T10 R14 WELS T10 R15 WELS T10 R16 WELS T10 R3 WELS T10 R6 WELS T10 R7 WELS T10 R8 WELS T10 R9 WELS T11 R10 WELS T11 R11 WELS T11 R11 WELS T11 R12 WELS	T12 R14 WELS T12 R15 WELS T12 R16 WELS T12 R17 WELS T12 R7 WELS T12 R9 WELS T13 R10 WELS T13 R10 WELS T13 R11 WELS T13 R12 WELS T13 R13 WELS T13 R14 WELS T13 R15 WELS T13 R16 WELS	T14 R7 WELS T14 R8 WELS T14 R9 WELS T15 R 15 WELS T15 R10 WELS T15 R10 WELS T15 R12 WELS T15 R13 WELS T15 R14 WELS T15 R5 WELS T15 R6 WELS T15 R8 WELS T15 R9 WELS T16 R12 WELS	T17 R5 WELS T18 R10 WELS T18 R11 WELS T18 R12 WELS T18 R13 WELS T19 R11 WELS T19 R12 WELS T7 R5 WELS T7 R6 WELS T8 R18 WELS T8 R10 WELS T8 R11 WELS T8 R16 WELS T8 R17 WELS	T9 R14 WELS T9 R15 WELS T9 R16 WELS T9 R17 WELS T9 R18 WELS T9 R3 WELS T9 R4 WELS T9 R5 WELS T9 R7 WELS T9 R8 WELS T9 R9 WELS TD R2 WELS Van Buren Wade
AllagashAshlandBig TenBig TwentyBlaineBridgewaterCaribouCaste HillCaswellChapmanConnorCyr Plt.DudleyDyer BrookE Township	Linneus Littleton Ludlow Madawaska Mapleton Masardis Merrill Monticello Moro Plt. Nashville Plt. New Canada New Limerick New Sweden Oakfield Oxbow Plt.	T10 R10 WELS T10 R12 WELS T10 R13 WELS T10 R14 WELS T10 R15 WELS T10 R16 WELS T10 R3 WELS T10 R6 WELS T10 R7 WELS T10 R9 WELS T11 R10 WELS T11 R11 WELS T11 R12 WELS T11 R13 WELS	T12 R14 WELS T12 R15 WELS T12 R16 WELS T12 R17 WELS T12 R7 WELS T12 R9 WELS T13 R10 WELS T13 R10 WELS T13 R11 WELS T13 R12 WELS T13 R13 WELS T13 R14 WELS T13 R15 WELS T13 R16 WELS T13 R5 WELS	T14 R7 WELS T14 R8 WELS T14 R9 WELS T15 R 15 WELS T15 R10 WELS T15 R10 WELS T15 R12 WELS T15 R12 WELS T15 R14 WELS T15 R5 WELS T15 R6 WELS T15 R8 WELS T15 R9 WELS T16 R12 WELS T16 R13 WELS	T17 R5 WELS T18 R10 WELS T18 R11 WELS T18 R12 WELS T18 R13 WELS T19 R11 WELS T19 R12 WELS T7 R5 WELS T7 R6 WELS T8 R18 WELS T8 R10 WELS T8 R11 WELS T8 R16 WELS T8 R17 WELS T8 R19 WELS	T9 R14 WELS T9 R15 WELS T9 R16 WELS T9 R17 WELS T9 R18 WELS T9 R3 WELS T9 R4 WELS T9 R5 WELS T9 R7 WELS T9 R8 WELS T9 R9 WELS TD R2 WELS Van Buren Wade Wallagrass
AllagashAshlandBig TenBig TwentyBlaineBridgewaterCaribouCaste HillCaswellChapmanConnorCyr Plt.DudleyDyer BrookE TownshipEagle Lake	Linneus Littleton Ludlow Madawaska Mapleton Masardis Merrill Monticello Moro Plt. Nashville Plt. New Canada New Limerick New Sweden Oakfield Oxbow Plt. Perham	T10 R10 WELS T10 R12 WELS T10 R13 WELS T10 R14 WELS T10 R15 WELS T10 R16 WELS T10 R3 WELS T10 R6 WELS T10 R7 WELS T10 R9 WELS T11 R10 WELS T11 R11 WELS T11 R12 WELS T11 R13 WELS T11 R14 WELS	T12 R14 WELS T12 R15 WELS T12 R16 WELS T12 R17 WELS T12 R7 WELS T12 R8 WELS T12 R9 WELS T13 R10 WELS T13 R11 WELS T13 R12 WELS T13 R13 WELS T13 R14 WELS T13 R15 WELS T13 R16 WELS T13 R5 WELS T13 R8 WELS	T14 R7 WELS T14 R8 WELS T14 R9 WELS T15 R 15 WELS T15 R10 WELS T15 R10 WELS T15 R12 WELS T15 R12 WELS T15 R14 WELS T15 R6 WELS T15 R8 WELS T15 R9 WELS T16 R12 WELS T16 R13 WELS T16 R14 WELS	T17 R5 WELS T18 R10 WELS T18 R11 WELS T18 R12 WELS T18 R13 WELS T19 R11 WELS T19 R12 WELS T7 R5 WELS T7 R6 WELS T8 R18 WELS T8 R10 WELS T8 R11 WELS T8 R16 WELS T8 R17 WELS T8 R19 WELS T8 R2 WELS	T9 R14 WELS T9 R15 WELS T9 R16 WELS T9 R17 WELS T9 R18 WELS T9 R3 WELS T9 R4 WELS T9 R5 WELS T9 R7 WELS T9 R8 WELS T9 R9 WELS TD R2 WELS Van Buren Wade Wallagrass Washburn
AllagashAshlandBig TenBig TwentyBlaineBridgewaterCaribouCaste HillCaswellChapmanConnorCyr Plt.DudleyDyer BrookE TownshipEagle LakeFort Fairfield	Linneus Littleton Ludlow Madawaska Mapleton Masardis Merrill Monticello Moro Plt. Nashville Plt. New Canada New Limerick New Sweden Oakfield Oxbow Plt. Perham Portage Lake	T10 R10 WELS T10 R12 WELS T10 R13 WELS T10 R14 WELS T10 R15 WELS T10 R16 WELS T10 R3 WELS T10 R6 WELS T10 R7 WELS T10 R9 WELS T11 R10 WELS T11 R11 WELS T11 R12 WELS T11 R13 WELS T11 R14 WELS T11 R14 WELS T11 R15 WELS	T12 R14 WELS T12 R15 WELS T12 R16 WELS T12 R17 WELS T12 R7 WELS T12 R9 WELS T13 R10 WELS T13 R10 WELS T13 R12 WELS T13 R12 WELS T13 R14 WELS T13 R15 WELS T13 R16 WELS T13 R5 WELS T13 R8 WELS T13 R9 WELS	T14 R7 WELS T14 R8 WELS T14 R9 WELS T15 R 15 WELS T15 R10 WELS T15 R10 WELS T15 R11 WELS T15 R12 WELS T15 R14 WELS T15 R5 WELS T15 R6 WELS T15 R8 WELS T15 R9 WELS T16 R12 WELS T16 R13 WELS T16 R14 WELS T16 R4 WELS	T17 R5 WELS T18 R10 WELS T18 R11 WELS T18 R12 WELS T18 R13 WELS T19 R11 WELS T19 R12 WELS T7 R5 WELS T7 R6 WELS T8 R18 WELS T8 R10 WELS T8 R10 WELS T8 R16 WELS T8 R17 WELS T8 R19 WELS T8 R2 WELS T8 R2 WELS T8 R3 WELS	T9 R14 WELS T9 R15 WELS T9 R16 WELS T9 R17 WELS T9 R18 WELS T9 R3 WELS T9 R4 WELS T9 R5 WELS T9 R7 WELS T9 R8 WELS T9 R9 WELS TD R2 WELS Van Buren Wade Wallagrass Washburn Webbertown
AllagashAshlandBig TenBig TwentyBlaineBridgewaterCaribouCaste HillCaswellChapmanConnorCyr Plt.DudleyDyer BrookE TownshipEagle LakeFort FairfieldFort Kent	Linneus Littleton Ludlow Madawaska Mapleton Masardis Merrill Monticello Moro Plt. Nashville Plt. New Canada New Limerick New Sweden Oakfield Oxbow Plt. Perham Portage Lake Presque Isle	T10 R10 WELS T10 R12 WELS T10 R13 WELS T10 R14 WELS T10 R15 WELS T10 R16 WELS T10 R3 WELS T10 R6 WELS T10 R7 WELS T10 R9 WELS T11 R10 WELS T11 R11 WELS T11 R12 WELS T11 R13 WELS T11 R14 WELS T11 R15 WELS T11 R16 WELS	T12 R14 WELS T12 R15 WELS T12 R16 WELS T12 R17 WELS T12 R7 WELS T12 R9 WELS T13 R10 WELS T13 R10 WELS T13 R12 WELS T13 R12 WELS T13 R14 WELS T13 R15 WELS T13 R16 WELS T13 R5 WELS T13 R8 WELS T13 R9 WELS T14 R10 WELS	T14 R7 WELS T14 R8 WELS T14 R9 WELS T15 R 15 WELS T15 R10 WELS T15 R10 WELS T15 R11 WELS T15 R12 WELS T15 R13 WELS T15 R4 WELS T15 R6 WELS T15 R8 WELS T16 R12 WELS T16 R13 WELS T16 R14 WELS T16 R4 WELS T16 R5 WELS	T17 R5 WELS T18 R10 WELS T18 R11 WELS T18 R12 WELS T18 R13 WELS T19 R11 WELS T19 R12 WELS T7 R5 WELS T7 R6 WELS T8 R18 WELS T8 R10 WELS T8 R10 WELS T8 R17 WELS T8 R19 WELS T8 R19 WELS T8 R2 WELS T8 R3 WELS T8 R3 WELS T8 R5 WELS	T9 R14 WELS T9 R15 WELS T9 R16 WELS T9 R17 WELS T9 R18 WELS T9 R3 WELS T9 R4 WELS T9 R5 WELS T9 R7 WELS T9 R8 WELS T0 R9 WELS TD R2 WELS Van Buren Wade Wallagrass Washburn Webbertown Westfield
AllagashAshlandBig TenBig TwentyBlaineBridgewaterCaribouCaste HillCaswellChapmanConnorCyr Plt.DudleyDyer BrookE TownshipEagle LakeFort FairfieldFort KentFrenchville	Linneus Littleton Ludlow Madawaska Mapleton Masardis Merrill Monticello Moro Plt. Nashville Plt. New Canada New Limerick New Sweden Oakfield Oxbow Plt. Perham Portage Lake Presque Isle Saint Agatha	T10 R10 WELS T10 R12 WELS T10 R13 WELS T10 R14 WELS T10 R15 WELS T10 R16 WELS T10 R3 WELS T10 R6 WELS T10 R7 WELS T10 R9 WELS T11 R10 WELS T11 R11 WELS T11 R12 WELS T11 R13 WELS T11 R14 WELS T11 R15 WELS T11 R15 WELS T11 R16 WELS T11 R16 WELS T11 R17 WELS	T12 R14 WELS T12 R15 WELS T12 R16 WELS T12 R17 WELS T12 R7 WELS T12 R7 WELS T12 R9 WELS T13 R10 WELS T13 R10 WELS T13 R12 WELS T13 R12 WELS T13 R14 WELS T13 R15 WELS T13 R16 WELS T13 R5 WELS T13 R8 WELS T13 R9 WELS T14 R10 WELS T14 R11 WELS	T14 R7 WELS T14 R8 WELS T14 R9 WELS T15 R 15 WELS T15 R10 WELS T15 R10 WELS T15 R11 WELS T15 R12 WELS T15 R13 WELS T15 R4 WELS T15 R6 WELS T15 R9 WELS T16 R12 WELS T16 R13 WELS T16 R4 WELS T16 R4 WELS T16 R5 WELS T16 R5 WELS T16 R6 WELS	T17 R5 WELS T18 R10 WELS T18 R11 WELS T18 R12 WELS T18 R13 WELS T19 R11 WELS T19 R12 WELS T7 R5 WELS T7 R6 WELS T8 R18 WELS T8 R10 WELS T8 R10 WELS T8 R17 WELS T8 R19 WELS T8 R19 WELS T8 R2 WELS T8 R3 WELS T8 R3 WELS T8 R5 WELS T8 R6 WELS	T9 R14 WELS T9 R15 WELS T9 R16 WELS T9 R17 WELS T9 R18 WELS T9 R3 WELS T9 R4 WELS T9 R5 WELS T9 R7 WELS T9 R8 WELS T9 R9 WELS TD R2 WELS Van Buren Wade Wallagrass Washburn Webbertown Westfield Westmanland
AllagashAshlandBig TenBig TwentyBlaineBridgewaterCaribouCaste HillCaswellChapmanConnorCyr Plt.DudleyDyer BrookE TownshipEagle LakeFort FairfieldFort KentFrenchvilleGarfield Plt.	Linneus Littleton Ludlow Madawaska Mapleton Masardis Merrill Monticello Moro Plt. Nashville Plt. New Canada New Limerick New Sweden Oakfield Oxbow Plt. Perham Portage Lake Presque Isle Saint Agatha Saint Francis	T10 R10 WELS T10 R12 WELS T10 R13 WELS T10 R14 WELS T10 R15 WELS T10 R16 WELS T10 R3 WELS T10 R6 WELS T10 R7 WELS T10 R9 WELS T11 R10 WELS T11 R10 WELS T11 R12 WELS T11 R12 WELS T11 R13 WELS T11 R14 WELS T11 R15 WELS T11 R16 WELS T11 R17 WELS T11 R17 WELS T11 R17 WELS T11 R4 WELS	T12 R14 WELS T12 R15 WELS T12 R16 WELS T12 R17 WELS T12 R7 WELS T12 R7 WELS T12 R9 WELS T13 R10 WELS T13 R10 WELS T13 R12 WELS T13 R12 WELS T13 R14 WELS T13 R15 WELS T13 R16 WELS T13 R5 WELS T13 R8 WELS T13 R9 WELS T14 R10 WELS T14 R11 WELS T14 R12 WELS	T14 R7 WELS T14 R8 WELS T14 R9 WELS T15 R 15 WELS T15 R10 WELS T15 R10 WELS T15 R11 WELS T15 R12 WELS T15 R13 WELS T15 R4 WELS T15 R6 WELS T15 R8 WELS T16 R12 WELS T16 R13 WELS T16 R14 WELS T16 R4 WELS T16 R5 WELS T16 R5 WELS T16 R6 WELS T16 R8 WELS	T17 R5 WELS T18 R10 WELS T18 R11 WELS T18 R12 WELS T18 R13 WELS T19 R11 WELS T19 R12 WELS T7 R5 WELS T7 R6 WELS T8 R18 WELS T8 R10 WELS T8 R10 WELS T8 R17 WELS T8 R19 WELS T8 R2 WELS T8 R3 WELS T8 R3 WELS T8 R5 WELS T8 R6 WELS T8 R6 WELS T8 R7 WELS	T9 R14 WELS T9 R15 WELS T9 R16 WELS T9 R17 WELS T9 R18 WELS T9 R3 WELS T9 R4 WELS T9 R5 WELS T9 R7 WELS T9 R8 WELS T9 R9 WELS TD R2 WELS Van Buren Wade Wallagrass Washburn Webbertown Westfield Westmanland Winterville Plt.
AllagashAshlandBig TenBig TwentyBlaineBridgewaterCaribouCaste HillCaswellChapmanConnorCyr Plt.DudleyDyer BrookE TownshipEagle LakeFort FairfieldFort KentFrenchvilleGarfield Plt.Grand Isle	Linneus Littleton Ludlow Madawaska Mapleton Masardis Merrill Monticello Moro Plt. Nashville Plt. New Canada New Limerick New Sweden Oakfield Oxbow Plt. Perham Portage Lake Presque Isle Saint Agatha Saint Francis Saint John Plt.	T10 R10 WELS T10 R12 WELS T10 R13 WELS T10 R14 WELS T10 R15 WELS T10 R16 WELS T10 R3 WELS T10 R6 WELS T10 R7 WELS T10 R9 WELS T11 R10 WELS T11 R10 WELS T11 R12 WELS T11 R12 WELS T11 R14 WELS T11 R15 WELS T11 R16 WELS T11 R17 WELS T11 R17 WELS T11 R4 WELS T11 R4 WELS T11 R4 WELS T11 R8 WELS	T12 R14 WELS T12 R15 WELS T12 R16 WELS T12 R17 WELS T12 R7 WELS T12 R7 WELS T12 R9 WELS T13 R10 WELS T13 R10 WELS T13 R12 WELS T13 R12 WELS T13 R14 WELS T13 R15 WELS T13 R16 WELS T13 R5 WELS T13 R8 WELS T13 R9 WELS T14 R10 WELS T14 R11 WELS T14 R12 WELS T14 R13 WELS	T14 R7 WELS T14 R8 WELS T14 R9 WELS T15 R 15 WELS T15 R10 WELS T15 R10 WELS T15 R11 WELS T15 R12 WELS T15 R14 WELS T15 R5 WELS T15 R6 WELS T15 R9 WELS T16 R12 WELS T16 R13 WELS T16 R14 WELS T16 R4 WELS T16 R5 WELS T16 R6 WELS T16 R8 WELS T16 R8 WELS T16 R9 WELS	T17 R5 WELS T18 R10 WELS T18 R11 WELS T18 R12 WELS T18 R13 WELS T19 R11 WELS T19 R12 WELS T7 R5 WELS T7 R6 WELS T8 R18 WELS T8 R10 WELS T8 R10 WELS T8 R17 WELS T8 R19 WELS T8 R2 WELS T8 R3 WELS T8 R3 WELS T8 R5 WELS T8 R6 WELS T8 R7 WELS T8 R7 WELS T8 R7 WELS T8 R8 WELS	T9 R14 WELS T9 R15 WELS T9 R16 WELS T9 R17 WELS T9 R18 WELS T9 R3 WELS T9 R4 WELS T9 R5 WELS T9 R7 WELS T9 R8 WELS T9 R9 WELS TD R2 WELS Van Buren Wade Wallagrass Washburn Webbertown Westfield Westmanland
AllagashAshlandBig TenBig TwentyBlaineBridgewaterCaribouCaste HillCaswellChapmanConnorCyr Plt.DudleyDyer BrookE TownshipEagle LakeFort FairfieldFort KentFrenchvilleGarfield Plt.Grand IsleHamlin	Linneus Littleton Ludlow Madawaska Mapleton Masardis Merrill Monticello Moro Plt. Nashville Plt. New Canada New Limerick New Sweden Oakfield Oxbow Plt. Perham Portage Lake Presque Isle Saint Agatha Saint Francis Saint John Plt.	T10 R10 WELS T10 R12 WELS T10 R13 WELS T10 R14 WELS T10 R15 WELS T10 R16 WELS T10 R3 WELS T10 R6 WELS T10 R7 WELS T10 R9 WELS T11 R10 WELS T11 R10 WELS T11 R12 WELS T11 R12 WELS T11 R14 WELS T11 R15 WELS T11 R16 WELS T11 R17 WELS T11 R4 WELS T11 R8 WELS T11 R8 WELS T11 R9 WELS	T12 R14 WELS T12 R15 WELS T12 R16 WELS T12 R17 WELS T12 R7 WELS T12 R7 WELS T12 R9 WELS T13 R10 WELS T13 R10 WELS T13 R12 WELS T13 R12 WELS T13 R14 WELS T13 R15 WELS T13 R16 WELS T13 R5 WELS T13 R8 WELS T13 R9 WELS T14 R10 WELS T14 R11 WELS T14 R13 WELS T14 R13 WELS T14 R14 WELS	T14 R7 WELS T14 R8 WELS T14 R9 WELS T15 R 15 WELS T15 R10 WELS T15 R10 WELS T15 R11 WELS T15 R12 WELS T15 R14 WELS T15 R5 WELS T15 R6 WELS T15 R8 WELS T16 R12 WELS T16 R13 WELS T16 R14 WELS T16 R4 WELS T16 R4 WELS T16 R5 WELS T16 R8 WELS T16 R8 WELS T16 R9 WELS T16 R9 WELS T17 R12 WELS	T17 R5 WELS T18 R10 WELS T18 R11 WELS T18 R12 WELS T18 R13 WELS T19 R11 WELS T19 R11 WELS T7 R5 WELS T7 R6 WELS T8 R18 WELS T8 R10 WELS T8 R10 WELS T8 R17 WELS T8 R19 WELS T8 R2 WELS T8 R3 WELS T8 R5 WELS T8 R6 WELS T8 R7 WELS T8 R8 WELS T8 R8 WELS T8 R9 WELS	T9 R14 WELS T9 R15 WELS T9 R16 WELS T9 R17 WELS T9 R18 WELS T9 R3 WELS T9 R4 WELS T9 R5 WELS T9 R7 WELS T9 R8 WELS T9 R9 WELS TD R2 WELS Van Buren Wade Wallagrass Washburn Webbertown Westfield Westmanland Winterville Plt.
AllagashAshlandBig TenBig TwentyBlaineBridgewaterCaribouCaste HillCaswellChapmanConnorCyr Plt.DudleyDyer BrookE TownshipEagle LakeFort FairfieldFort KentFrenchvilleGarfield Plt.Grand IsleHamlinHammond	Linneus Littleton Ludlow Madawaska Mapleton Masardis Merrill Monticello Moro Plt. Nashville Plt. New Canada New Limerick New Sweden Oakfield Oxbow Plt. Perham Portage Lake Presque Isle Saint Agatha Saint Francis Saint John Plt. Smyrna Soper Mountain	T10 R10 WELS T10 R12 WELS T10 R13 WELS T10 R14 WELS T10 R15 WELS T10 R16 WELS T10 R3 WELS T10 R6 WELS T10 R7 WELS T10 R9 WELS T11 R10 WELS T11 R10 WELS T11 R12 WELS T11 R15 WELS T11 R15 WELS T11 R16 WELS T11 R17 WELS T11 R4 WELS T11 R8 WELS T11 R9 WELS T12 R10 WELS	T12 R14 WELS T12 R15 WELS T12 R16 WELS T12 R17 WELS T12 R7 WELS T12 R7 WELS T12 R9 WELS T13 R10 WELS T13 R10 WELS T13 R12 WELS T13 R12 WELS T13 R14 WELS T13 R15 WELS T13 R16 WELS T13 R5 WELS T13 R9 WELS T13 R9 WELS T14 R10 WELS T14 R10 WELS T14 R13 WELS T14 R13 WELS T14 R14 WELS T14 R15 WELS	T14 R7 WELS T14 R8 WELS T14 R9 WELS T15 R 15 WELS T15 R10 WELS T15 R10 WELS T15 R11 WELS T15 R12 WELS T15 R14 WELS T15 R5 WELS T15 R6 WELS T15 R8 WELS T16 R12 WELS T16 R13 WELS T16 R14 WELS T16 R4 WELS T16 R4 WELS T16 R4 WELS T16 R8 WELS T16 R8 WELS T16 R9 WELS T17 R12 WELS T17 R13 WELS	T17 R5 WELS T18 R10 WELS T18 R11 WELS T18 R12 WELS T18 R13 WELS T19 R11 WELS T19 R11 WELS T7 R5 WELS T7 R6 WELS T8 R18 WELS T8 R10 WELS T8 R10 WELS T8 R10 WELS T8 R17 WELS T8 R19 WELS T8 R2 WELS T8 R5 WELS T8 R6 WELS T8 R7 WELS T8 R8 WELS T8 R9 WELS T8 R9 WELS T9 R10 WELS	T9 R14 WELS T9 R15 WELS T9 R16 WELS T9 R17 WELS T9 R18 WELS T9 R3 WELS T9 R4 WELS T9 R5 WELS T9 R7 WELS T9 R8 WELS T9 R9 WELS TD R2 WELS Van Buren Wade Wallagrass Washburn Webbertown Westfield Westmanland Winterville Plt.
AllagashAshlandBig TenBig TwentyBlaineBridgewaterCaribouCaste HillCaswellChapmanConnorCyr Plt.DudleyDyer BrookE TownshipEagle LakeFort FairfieldFort KentFrenchvilleGarfield Plt.Grand IsleHamlinHammondHodgdon	Linneus Littleton Ludlow Madawaska Mapleton Masardis Merrill Monticello Moro Plt. Nashville Plt. New Canada New Limerick New Sweden Oakfield Oxbow Plt. Perham Portage Lake Presque Isle Saint Agatha Saint Francis Saint John Plt. Smyrna Soper Mountain Scopan Plt.	T10 R10 WELS T10 R12 WELS T10 R13 WELS T10 R14 WELS T10 R15 WELS T10 R16 WELS T10 R3 WELS T10 R6 WELS T10 R7 WELS T10 R9 WELS T11 R10 WELS T11 R10 WELS T11 R12 WELS T11 R15 WELS T11 R15 WELS T11 R16 WELS T11 R17 WELS T11 R4 WELS T11 R8 WELS T11 R8 WELS T11 R9 WELS T12 R10 WELS T12 R10 WELS T12 R11 WELS	T12 R14 WELS T12 R15 WELS T12 R16 WELS T12 R17 WELS T12 R7 WELS T12 R7 WELS T12 R9 WELS T13 R10 WELS T13 R10 WELS T13 R12 WELS T13 R12 WELS T13 R14 WELS T13 R15 WELS T13 R16 WELS T13 R5 WELS T13 R9 WELS T13 R9 WELS T14 R10 WELS T14 R10 WELS T14 R13 WELS T14 R14 WELS T14 R15 WELS T14 R15 WELS T14 R16 WELS	T14 R7 WELS T14 R8 WELS T14 R9 WELS T15 R15 WELS T15 R10 WELS T15 R11 WELS T15 R12 WELS T15 R13 WELS T15 R14 WELS T15 R5 WELS T15 R6 WELS T15 R9 WELS T16 R12 WELS T16 R13 WELS T16 R14 WELS T16 R14 WELS T16 R4 WELS T16 R6 WELS T16 R8 WELS T16 R9 WELS T16 R14 WELS T16 R17 WELS T16 R18 WELS T16 R14 WELS T16 R14 WELS T16 R17 WELS T16 R4 WELS T16 R17 WELS T16 R18 WELS T16 R17 WELS T17 R12 WELS T17 R13 WELS T17 R14 WELS	T17 R5 WELS T18 R10 WELS T18 R11 WELS T18 R12 WELS T18 R13 WELS T19 R11 WELS T19 R11 WELS T7 R5 WELS T7 R6 WELS T8 R18 WELS T8 R10 WELS T8 R10 WELS T8 R17 WELS T8 R19 WELS T8 R2 WELS T8 R3 WELS T8 R5 WELS T8 R6 WELS T8 R7 WELS T8 R8 WELS T8 R9 WELS T8 R9 WELS T9 R10 WELS T9 R10 WELS T9 R11 WELS	T9 R14 WELS T9 R15 WELS T9 R16 WELS T9 R17 WELS T9 R18 WELS T9 R3 WELS T9 R4 WELS T9 R5 WELS T9 R7 WELS T9 R8 WELS T9 R9 WELS TD R2 WELS Van Buren Wade Wallagrass Washburn Webbertown Westfield Westmanland Winterville Plt.
AllagashAshlandBig TenBig TwentyBlaineBridgewaterCaribouCaste HillCase HillCaswellChapmanConnorCyr Plt.DudleyDyer BrookE TownshipEagle LakeFort FairfieldFort KentFrenchvilleGarfield Plt.Grand IsleHamlinHammond	Linneus Littleton Ludlow Madawaska Mapleton Masardis Merrill Monticello Moro Plt. Nashville Plt. New Canada New Limerick New Sweden Oakfield Oxbow Plt. Perham Portage Lake Presque Isle Saint Agatha Saint Francis Saint John Plt. Smyrna Soper Mountain	T10 R10 WELS T10 R12 WELS T10 R13 WELS T10 R14 WELS T10 R15 WELS T10 R16 WELS T10 R3 WELS T10 R6 WELS T10 R7 WELS T10 R9 WELS T11 R10 WELS T11 R10 WELS T11 R12 WELS T11 R15 WELS T11 R15 WELS T11 R16 WELS T11 R17 WELS T11 R4 WELS T11 R8 WELS T11 R9 WELS T12 R10 WELS	T12 R14 WELS T12 R15 WELS T12 R16 WELS T12 R17 WELS T12 R7 WELS T12 R7 WELS T12 R9 WELS T13 R10 WELS T13 R10 WELS T13 R12 WELS T13 R12 WELS T13 R14 WELS T13 R15 WELS T13 R16 WELS T13 R5 WELS T13 R9 WELS T13 R9 WELS T14 R10 WELS T14 R10 WELS T14 R13 WELS T14 R13 WELS T14 R14 WELS T14 R15 WELS	T14 R7 WELS T14 R8 WELS T14 R9 WELS T15 R 15 WELS T15 R10 WELS T15 R10 WELS T15 R11 WELS T15 R12 WELS T15 R14 WELS T15 R5 WELS T15 R6 WELS T15 R8 WELS T16 R12 WELS T16 R13 WELS T16 R14 WELS T16 R4 WELS T16 R4 WELS T16 R4 WELS T16 R8 WELS T16 R8 WELS T16 R9 WELS T17 R12 WELS T17 R13 WELS	T17 R5 WELS T18 R10 WELS T18 R11 WELS T18 R12 WELS T18 R13 WELS T19 R11 WELS T19 R11 WELS T7 R5 WELS T7 R6 WELS T8 R18 WELS T8 R10 WELS T8 R10 WELS T8 R10 WELS T8 R17 WELS T8 R19 WELS T8 R2 WELS T8 R5 WELS T8 R6 WELS T8 R7 WELS T8 R8 WELS T8 R9 WELS T8 R9 WELS T9 R10 WELS	T9 R14 WELS T9 R15 WELS T9 R16 WELS T9 R17 WELS T9 R18 WELS T9 R3 WELS T9 R4 WELS T9 R5 WELS T9 R7 WELS T9 R8 WELS T9 R9 WELS TD R2 WELS Van Buren Wade Wallagrass Washburn Webbertown Westfield Westmanland Winterville Plt.

SEBAGO LAKE REGION Region A

The Sebago Lake region offers the greatest diversity of angling opportunities for both warmwater and coldwater fisheries. The region provides excellent year-round fishing for landlocked salmon, brook trout, splake, lake trout, brown trout, rainbow trout, largemouth bass, smallmouth bass, perch and chain pickerel. Stocking maintains most lake and pond fisheries for salmon and trout. Wild brook trout are common in most small streams. Reclaimed ponds offer quality brook trout fishing during the open water fishing season. - Francis Brautigam, Regional Fisheries Biologist

BROOK TROUT FISHING

Abbott Pond Sumner, Oxford Cty SPECIAL REGULATIONS APPLY Max Depth: 50 ft Area: 24 ac. Primary Fishery: BKT (S) Access: Walk-in access from gate, approximately 1/2 mile. Map: Delorme atlas map 11 section A-1

Adams Pond Bridgton, Cumberland Cty

SPECIAL REGULATIONS APPLY Max Depth: 51 ft Area: 41 ac. Primary Fishery: BKT (S), LMB Access: Carry in access on Pond Rd. Notes: Unimproved launch. Map: Delorme atlas map 4 section B-4

Broken Bridge Pond Albany, Oxford Cty

SPECIAL REGULATIONS APPLY Max Depth: 25 ft Area: 18 ac. Primary Fishery: BKT (S) Access: Carry in access on small access road off Crocker Pond Rd. Notes: White Mountain National Forest. Map: Delorme atlas map 10 section C-3

Little Concord Pond Woodstock,

Oxford Cty SPECIAL REGULATIONS APPLY Max Depth: 56 ft Area: 26 ac. Primary Fishery: BKT (S) Access: Carry in access (3/4 mile walk) on Bald Mountain Trail from Shagg Pond Rd. Notes: Unimproved launch. Map: Delorme atlas map 11 section A-1



Brook Trout

Round Pond Albany, Oxford Cty SPECIAL REGULATIONS APPLY Max Depth: 29 ft Area: 11 ac. Primary Fishery: BKT (S) Access: Carry in access via footpath 1 mile long from south end of Crocker Pond. Notes: No established launch. White Mountain National Forest. Map: Delorme atlas map 10 section C-3

Oversett Pond Greenwood, Oxford Cty SPECIAL REGULATIONS APPLY Max Depth: 42 ft Area: 21 ac. Primary Fishery: BKT (S) Access: Walk-in access from gate on Oversett Pond Road. Notes: Unimproved launch, 0.75 mile walk in on gated road.

Map: Delorme atlas map 10 section C-4

Trout Pond Stoneham, Oxford Cty

SPECIAL REGULATIONS APPLY Max Depth: 68 ft Area: 64 ac. Primary Fishery: BKT (S&W) Access: Carry in from Cushman Pond Rd. Notes: No established launch. Map: Delorme atlas map 10 section D-3

LANDLOCKED SALMON FISHING

Auburn Lake Auburn, Androscoggin Cty SPECIAL REGULATIONS APPLY Max Depth: 118 ft Area: 2,260 ac. Primary Fishery: LLS (S), LKT (S), SMB Access: Trailered boat access on Rte 4. Notes: Improved launch. Map: Delorme atlas map 11 section E-4 & 5

Kezar Lake Lovell, Oxford Cty SPECIAL REGULATIONS APPLY Max Depth: 155 ft Area: 2,510 ac. Primary Fishery: LLS (S&W), LKT (S) Access: Trailered boat access off W. Lovell Rd and on N. Lovell Landing Rd. Notes: Improved launch. Map: Delorme atlas map 10 section D-2

Little Ossipee Lake Waterboro, York Cty Primary Fishery: LLS (S), RBT(S), BKT (S) SEE LISTING ON PAGE 9

Moose Pond Bridgton, Oxford Cty Max Depth: 77 ft Area: 1,694 ac. Primary Fishery: LLS (S), SMB, LMB Access: Trailered boat access off Rte 302. Notes: Improved launch. Map: Delorme atlas map 4 section A-2

Peabody Pond, Sebago, Cumberland Cty SPECIAL REGULATIONS APPLY Max Depth: 64 ft Area: 735 ac. Primary Fishery: CSK, BKT (S), LLS (S), SMB Access: Trailered boat access off Peabody Pond Rd at outlet with limited parking. Notes: Shallow, gravel launch. Map: Delorme atlas map 4 section B-4

Pleasant Lake Casco, Cumberland Cty SPECIAL REGULATIONS APPLY Max Depth: 62 ft Area: 1,077 ac. Primary Fishery: LLS (S), Access: Trailered boat access on Mayberry Hill Rd. Notes: Improved launch. Map: Delorme atlas map 5 section A-1

Sebago Lake Sebago, Cumberland Cty SPECIAL REGULATIONS APPLY Max Depth: 316 ft Area: 28,771 ac. Primary Fishery: LLS (S&W), LKT (W) Access: Trailered boat access: Rte 302 MDIFW launch; Sebago Lake State Park (use fee); Rte 35 Standish (use fee); private marinas. Notes: Improved launches. Map: Delorme atlas map 4 section C-5 and map 5

Thompson Lake Oxford, Oxford Cty SPECIAL REGULATIONS APPLY Max Depth: 121 ft Area: 4,425 ac. Primary Fishery: LLS (S), LKT (W), SMB, LMB Access: Trailered boat access off Rte 121; limited pullout and road shoulder parking and off Heath Rd adjacent marina, limited off rd parking. Notes: Improved launches. Map: Delorme atlas map 11 section E-1 & 2

Trickey Pond Naples, Cumberland Cty Max Depth: 55 ft Area: 311 ac. Primary Fishery: LLS (S), BKT (S), SPK (S), SMB Access: Trailered boat access off Rte 114. Notes: Improved launch. Map: Delorme atlas map 4 section B-5

SPLAKE FISHING

Bryant Pond Woodstock, Oxford Cty SPECIAL REGULATIONS APPLY Max Depth: 63 ft Area: 278 ac. Primary Fishery: BKT (S), SPK (S), LLS (S) Access: Trailered boat access at east end of Rowe Hill Rd. Notes: Improved launch. Map: Delorme atlas map 10 section B-5 **Indian Pond** Greenwood, Oxford Cty SPECIAL REGULATIONS APPLY Max Depth: 62 ft Area: 68 ac. Primary Fishery: BKT (S), SPK (S), SMB Access: Carry in access off Hobbs Hill Rd. Notes: Unimproved launch. Map: Delorme atlas map 10 section B-5

Shagg Pond Woodstock, Oxford Cty

SPECIAL REGULATIONS APPLY Max Depth: 41 ft Area: 64 ac. Primary Fishery: BKT (S), SPK (S) Access: Trailered boat access off Redding Rd with limited parking. Notes: Gravel launch. Map: Delorme atlas map 11 section A-1

Trickey Pond Naples, Cumberland Cty Primary Fishery: SPK (S). BKT (S), LLS (S) SEE LISTING ON PAGE 8 (ABOVE)



BROWN/RAINBOW TROUT FISHING

Hancock Pond Denmark, Oxford Cty Max Depth: 59 ft Area: 858 ac. Primary Fishery: BNT (S), SMB, LMB Access: Improved launch off Shore Rd. Notes: Trailered boat access. Map: Delorme atlas map 4 section B-3 & 4

Lily Pond New Gloucester, Cumberland Cty SPECIAL REGULATIONS APPLY Max Depth: 23 ft Area: 38 ac. Primary Fishery: RBT (S) Access: Carry in access on Snow Hill Rd. Notes: Access is on Private Property. Please respect the Landowner. Map: Delorme atlas map 2 section B & C-2

Little Ossipee Lake Waterboro, York Cty

SPECIAL REGULATIONS APPLY Max Depth: 72 ft Area: 564 ac. Primary Fishery: RBT (S), LLS (S), BKT (S), SMB Access: Trailered boat access off Rte 5. Notes: Improved launch. Map: Delorme atlas map 2 section A-4

Little Sebago Lake Windham, Cumberland Cty

Max Depth: 52 ft Area: 1,898 ac. Primary Fishery: BNT (S), RBT (S), SMB, LMB Access: Trailered boat access on Mt. Hunger Shore Rd. Notes: Improved launch. Map: Delorme atlas map 5 section C-2 & 3 **Long Pond** Parsonfield, York Cty SPECIAL REGULATIONS APPLY Max Depth: 33 ft Area: 275 ac. Primary Fishery: BNT (S), BKT (S), SMB Access: Trailered boat access on Road Between the Ponds. Notes: Improved launch. Map: Delorme atlas map 4 section D-2

Middle Range Pond Poland,

Androscoggin Cty SPECIAL REGULATIONS APPLY Max Depth: 66 ft Area: 366 ac. Primary Fishery: RBT (S), BNT (S), LKT (S), BKT Access: Trailered boat access off Range Hill Rd. Notes: Improved launch. Limited head clearance under bridge. Map: Delorme atlas map 5 section A-3

Mousam Lake Acton, York Cty

SPECIAL REGULATIONS APPLY Max Depth: 98 ft Area: 900 ac. Primary Fishery: BNT (S), LLS (S), LKT (S) Access: Trailered boat access off Rte 109. Notes: MDIFW improved launch. Limited head clearance under bridge. Map: Delorme atlas map 2 section B & C-2

Pennesseewassee Lake Norway, Oxford Cty

SPECIAL REGULATIONS APPLY Max Depth: 48 ft Area: 922 ac. Primary Fishery: RBT (S), LLS (S) Access: Trailered boat access off Rte 118. Notes: Improved launch. Map: Delorme atlas map 11 section D-1

Sabbathday Lake New Gloucester, Cumberland Cty SPECIAL REGULATIONS APPLY

Max Depth: 68 ft Area: 340 ac. Primary Fishery: BNT (S), BKT (S) Access: Trailered boat access off Outlet Rd off Rte 26. Notes: Improved launch, fee charged during the open water season. Map: Delorme atlas map 5 section B-3

Stanley Pond Hiram, Oxford Cty

SPECIAL REGULATIONS APPLY Max Depth: 75 ft Area: 137 ac. Primary Fishery: RBT (S) Access: Trailered boat access on Tripp Rd. Notes: Improved launch for small boats. Map: Delorme atlas map 4 section C-2

Stearns Pond Sweden, Oxford Cty Max Depth: 47 ft Area: 255 ac.

Max Depth: 47 ft Area: 255 ac. Primary Fishery: BNT (S) Access: Trailered boat access on Town Landing Rd off Wint Rd. Notes: Improved launch. Map: Delorme atlas map 10 section E-3

LAKE TROUT (TOGUE) FISHING

Auburn Lake Auburn, Androscoggin Cty Primary Fishery: LKT (S), LLS (S) SEE LISTING ON PAGE 10

Great East Lake Acton, York Cty

SPECIAL REGULATIONS APPLY Max Depth: 102 ft Area: 1,768 ac. Primary Fishery: LKT (S), RBT (S) Access: Trailered boat access off Robertson Rd. Notes: Improved launch. Map: Delorme atlas map 2 section A & B-1

Kezar Lake Lovell, Oxford Cty Primary Fishery: LKT (W), LLS (S) SEE LISTING ON PAGE 8

Middle & Upper Range Ponds Poland,

Androscoggin Cty Primary Fishery: LKT (S), RBT (S), BNT (S) SEE LISTING ON PAGE 9 (LEFT)

Mousam Lake Acton, York Cty Primary Fishery: LKT (S), BNT (S), LLS (S) SEE LISTING ON PAGE 9 (LEFT)

Sebago Lake Sebago, Cumberland Cty Primary Fishery: LKT (W), LLS (S&W) SEE LISTING ON PAGE 8

Thompson Lake Oxford, Oxford Cty Primary Fishery: LKT (W), LLS (S) SEE LISTING ON PAGE 8

BASS FISHING

Auburn Lake Auburn, Androscoggin Cty Primary Fishery: SMB, LKT (S), LLS (S) SEE LISTING ON PAGE 9 (LEFT)

Hancock Pond Denmark, Oxford Cty Primary Fishery: SMB, LMB, BNT (S) SEE LISTING ON PAGE 9 (LEFT)

Lake Arrowhead Waterboro, York Cty SPECIAL REGULATIONS APPLY Max Depth: 25 ft Area: 1,005 ac. Primary Fishery: SMB, LMB Access: Trailered boat access off New Dam Rd. Notes: Improved launch adjacent dam. Map: Delorme atlas map 2 section A-4

Little Ossipee Lake Waterboro, York Cty Primary Fishery: SMB, LMB, RBT (S), LLS (S), BKT (S)

SEE LISTING ON PAGE 9 (LEFT)

Little Sebago Lake Windham, Cumberland Cty Primary Fishery: SMB, LMB, BNT (S), RBT (S) SEE LISTING ON PAGE 9 (LEFT)

Long Lake Naples, Cumberland Cty Max Depth: 59 ft Area: 4,867ac. Primary Fishery: SMB, LMB, LLS (S), BNT (S) Access: Trailered boat access off Rte 35 (Harrison) and off Power House Rd (Bridgton). Notes: Improved launches. Map: Delorme atlas map 4 section A & B-5

Lovewell Pond Fryeburg, Oxford Cty Max Depth: 45 ft Area: 1,120 ac. Primary Fishery: SMB, LMB, BNT (S) Access: Trailered boat access off Rte 5 and Rte 113. Notes: Improved launch. Map: Delorme atlas map 4 section A & B-1

Moose Pond Bridgton, Oxford Cty Primary Fishery: SMB, LMB, LLS (S) SEE LISTING ON PAGE 8

Mousam Lake Acton, York Cty Primary Fishery: SMB, LKT (S), BNT (S), LLS (S) SEE LISTING ON PAGE 9

Sokokis Lake Limerick, York Cty

Max Depth: 32 ft Area: 192 ac. Primary Fishery: SMB, LMB Access: Trailered boat access on Rte 11. Notes: Improved launch. Map: Delorme atlas map 4 section E-3

Square Pond Acton, York Cty

Max Depth: 44 ft Area: 910 ac. Primary Fishery: SMB, LMB, BNT (S) Access: Trailered boat access off W. Shore Rd. Notes: Improved launch. Limited head clearance under road crossing. Map: Delorme atlas map 2 section B-2

Thompson Lake Oxford, Oxford Cty Primary Fishery: SMB, LMB, LKT (W), LLS (S) SEE LISTING ON PAGE 9

RIVERS / STREAMS / BROOKS

Androscoggin River Gilead, Oxford Cty

(Gilead to Rumford Point) SPECIAL REGULATIONS APPLY Primary Fishery: RBT (S), BNT (S) Access: Carry in/walk in access. Notes: Nice float trip, multiple take outs. Map: Delorme atlas map 10 section B-1

Androscoggin River Jay, Franklin Cty (Jay to Brunswick)

SPECIAL REGULATIONS APPLY Primary Fishery: SMB Access: Carry in/walk in access from Rte 140, Rte 4, Rte 219 or Center Bridge Rd. Trailered boat access on Center Bridge Rd. Notes: Improved launch on Center Bridge Rd. Map: Delorme atlas map 19 section E-5, map 11 section C-5

Big Ossipee River Hiram, Oxford Cty (Downstream of Kezar Falls Dam) SPECIAL REGULATIONS APPLY Primary Fishery: BKT (S&W), BNT (S) Access: Carry in/walk in access. Map: Delorme atlas map 4 section D-2 & 3

Blacksmith Brook Wells, York Cty

Primary Fishery: BKT (W) Access: Walk in access. Map: Delorme atlas map 2 section D-5

Branch Brook Sanford, York Cty

Primary Fishery: BKT (W) Access: Walk in access. Map: Delorme atlas map 2 section D-4 & 5

Brandy Brook New Gloucester,

Cumberland Cty Primary Fishery: BKT (W) Access: Walk-in access Map: Delorme atlas map 5 section B & C-4

Cold River Stow, Oxford Cty

Primary Fishery: BKT (S&W), BNT (S&W) Access: Walk in access. Map: Delorme atlas map 10 section D & E-1

Collyer Brook Gray, Cumberland Cty SPECIAL REGULATIONS APPLY

Primary Fishery: BKT (S&W), BNT (S&W) Access: Walk in access. Map: Delorme atlas map 5 section C-4.

Kezar River Lovell, Oxford Cty

Primary Fishery: BKT (W) Access: Walk in access. Map: Delorme atlas map 10 section E-2

Killick Pond Outlet Hollis, York Cty

Primary Fishery: BKT (W) Access: Carry in access. Map: Delorme atlas map 4 section E-5

Little Androscoggin River Oxford, Oxford Cty

(Oxford (below Rte 26), Mechanic Falls (Jordan Rd 'X'ing), Minot (Hackett Mills)) SPECIAL REGULATIONS APPLY Primary Fishery: BNT (S), RBT (S) Access: Carry in/walk in access. Notes: Fish below hydro projects. Map: Delorme atlas map 11 section E-2 & 3

Mousam River Shapleigh, York Cty SPECIAL REGULATIONS APPLY Primary Fishery: BKT (S), BNT (S) Access: Walk in access. Notes: Fish Emery Mills to Springvale and Rte 1 to Rte 9. Map: Delorme atlas map 2 section C-2 & 3

North Branch of Little River & Tributaries Gorham, Cumberland Cty Primary Fishery: BKT (S&W), BNT (S) Access: Walk in access. Map: Delorme atlas map 5 section E-2 & 3

Pleasant River Windham, Cumberland Cty

SPECIAL REGULATIONS APPLY Primary Fishery: BKT (S), BNT (S) Access: Carry in/walk in access. Map: Delorme atlas map 5 section D-2 & 3

Presumpscot River Windham, Cumberland Cty

SPECIAL REGULATIONS APPLY Primary Fishery: BKT (S), BNT (S), LLS (S) Access: Carry in/walk in access. Notes: Fish trout/salmon below hydro dams; Windham (Rte 35 bypass), Gorham (below Mallison Dam and below Dundee Dam). Map: Delorme atlas map 5 section D & E-2

Quaker Brook Baldwin, Cumberland Cty Primary Fishery: BKT (W)

Access: Walk in access from Woods Mill Rd. or walk in from Rte 113. Map: Delorme atlas map 4 section D-4 & 5

Saco River Dayton, York Cty

Union Falls in Dayton to Cataract Dam in Biddeford SPECIAL REGULATIONS APPLY

Primary Fishery: SMB Access: Carry in/walk in access at Skelton Dam. Map: Delorme atlas map 5 section B-1

Shepards River Brownfield, Oxford Cty

Primary Fishery: BKT (W) Access: Walk in access. Map: Delorme atlas map 4 section B-2

Stuart Brook Scarborough, York Cty Primary Fishery: BKT (W) Access: Carry in access. Map: Delorme atlas map 3 section B-3

Tenmile River Hiram, Oxford Cty Primary Fishery: BKT (W) Access: Walk in access. Map: Delorme atlas map 4 section C-2

Wild River Batchelder's Grant, Oxford Cty SPECIAL REGULATIONS APPLY Primary Fishery: BKT (S&W), RBT (S) Access: Carry in access from Rte 2 or Rte 113. Map: Delorme atlas map 10 section B-1

YOUTH FISHING WATERS

Billy Brook Brownfield, Oxford Cty SPECIAL REGULATIONS APPLY Primary Fishery: BKT (W) Access: Walk in access. Map: Delorme atlas map 4 section B-1

Leavitt Brook Limerick, York Cty SPECIAL REGULATIONS APPLY Primary Fishery: BKT (S) Access: Walk in access off Rte 11. Notes: Small pond stocked in F. R. Carroll's pit. Map: Delorme atlas map 4 section E-3

Pennesseewasee (Norway) Lake Outlet

Norway, Oxford Cty SPECIAL REGULATIONS APPLY Primary Fishery: BKT (S) Access: Walk in access Notes: Youth only during April and May. Map: Delorme atlas map 4 section E-3

Round Pond Lyman, York Cty SPECIAL REGULATIONS APPLY Max Depth: 36 ft Area: 6 ac. Primary Fishery: BKT (S) Access: Carry in/walk in access off Rte 35. Notes: York County Fish & Game club; not exclusively youth year round. Map: Delorme atlas map 2 section B-5

Wilcox Pond Biddeford, York Cty SPECIAL REGULATIONS APPLY Max Depth: 6 ft Area: 3 ac. Primary Fishery: BKT (S) Access: Walk in off West Rd. Map: Delorme atlas map 3 section C-2

Tips for Taking Kids Fishing

Fishing with children can be very rewarding and educational. Here are some tips for taking them along.

Be relaxed: As you head out the door, leave behind the tension and take along a smile, an open mind, and a lot of patience.

Make it fun: Above all else, make the fishing trip fun and safe. Don't measure the success of the trip by the number or size of fish caught. Make the trip successful simply by having a fun, safe time outdoors. Praise children for their patience and cooperation.

Make it a shore thing: Teaching children to fish from shore has some important advantages. It provides them more opportunity to go on their own or with friends when they are old enough. Give the first few lessons at a local park, farm pond, or a lake with a dock or gentle shoreline where children can run and play when their attention span runs short. If and when you progress to a boat, be sure to have the proper safety equipment for you and your youngster.

Fish for little fish: Catching fish is important; size isn't. Start new anglers off on species that are plentiful and more easily caught. Popular fish for beginners are sunfish or perch. Most kids prefer to catch lots of fish versus big fish. Larger fish can be sought when the child has developed basic fishing skills.

Start with the basics: Begin with simple equipment and bait. Use simple spincasting equipment, a bobber and a hook with live bait, as it will work well for a variety of fish species. Be sure the equipment your child uses is in good working order to avoid any unnecessary frustration.

Teach skills: People, regardless of their age, enjoy fishing more when they are in control and have the ability to do it themselves. Resist the temptation to do things for your children. If you are using live bait, teach them how to put it on the hook themselves. Teach them how to tie their hook onto their line and how to cast. On future trips, help them develop these skills and their self-esteem, as they begin to master them.



Shane Davis, Josh Steward, Jacob Steward and Dalton Steward display their Smallmouth Bass. Photo Courtesy: Scott Davis

BELGRADE LAKES REGION Region B

The Belgrade Lakes Region extends from central to midcoast Maine and provides a variety of fishing opportunities. Landlocked salmon and lake trout can be found throughout the interior of the region, and brook trout and brown trout can be found virtually region-wide. This area supports numerous populations of largemouth and smallmouth bass that are robust and attract anglers from throughout the country. - Jason Seiders, Regional Fisheries Biologist

BROOK TROUT FISHING

Bowler Pond Palermo, Waldo Cty SPECIAL REGULATIONS APPLY Max Depth: 40 ft Area: 34 ac. Primary Fishery: BKT (S), SMB Access: Carry in access off Level Hill Rd. Notes: Unimproved launch. Map: Delorme atlas map 13 section A-5

Kimball Pond Vienna, Kennebec Cty SPECIAL REGULATIONS APPLY Max Depth: 19 ft Area: 55 ac. Primary Fishery: BKT (S) Access: Carry in access off Kimball Pond Rd. Notes: Unimproved launch. Map: Delorme atlas map 20 section E-3

Little Pond Damariscotta, Lincoln Cty SPECIAL REGULATIONS APPLY Max Depth: 48 ft Area: 78 ac. Primary Fishery: BKT (S), SMB, LMB Access: Carry in access off Biscay Rd. Notes: No developed launch. Map: Delorme atlas map 7 section A-4

Mixer Pond Knox, Waldo Cty

SPECIAL REGULATIONS APPLY Max Depth: 29 ft Area: 49 ac. Primary Fishery: BKT (S) Access: Carry in access off privately owned road off Belfast Rd. Notes: No developed launch. Map: Delorme atlas map 14 section A-3



Toby Hall with a brook trout brute he landed with Reel Affair Guide Service. Photo courtesy: Steve Cole

Puffers Pond Dexter, Penobscot Cty SPECIAL REGULATIONS APPLY Max Depth: 52 ft Area: 96 ac. Primary Fishery: BKT (S), SMB Access: Trailered boat access off Rte 94. Notes: Improved launch. Map: Delorme atlas map 32 section D-1

Spectacle Pond Vassalboro, Kennebec Cty

SPECIAL REGULATIONS APPLY Max Depth: 100 ft Area: 139 ac. Primary Fishery: BKT (S), BNT (S), LMB Access: Carry in access from Alanzo H. Garcelon WMA. Notes: Unimproved launch. Map: Delorme atlas map 13 section B-1

Tyler Pond Manchester, Kennebec Cty SPECIAL REGULATIONS APPLY Max Depth: 70 ft Area: 22 ac. Primary Fishery: BKT (S) Access: Carry in access from Tyler Pond WMA. Notes: Unimproved launch. Map: Delorme atlas map 12 section B-5

LANDLOCKED SALMON FISHING

Echo Lake Mt. Vernon, Kennebec Cty SPECIAL REGULATIONS APPLY Max Depth: 117 ft Area: 1,185 ac. Primary Fishery: LLS (W), LKT (S&W), BKT (S), SPK (S), SMB, LMB Access: Trailered boat access on Rte 41. Notes: Improved launch. Map: Delorme atlas map 12 section A-2

Lake St. George Liberty, Waldo Cty SPECIAL REGULATIONS APPLY Max Depth: 65 ft Area: 1,017 ac. Primary Fishery: LLS (W), BKT (S), SMB Access: Trailered boat access on Rte 3. Notes: Improved launch. Map: Delorme atlas map 13 section B-5

Parker Pond Mt. Vernon, Kennebec Cty SPECIAL REGULATIONS APPLY Max Depth: 76 ft Area: 1,610 ac. Primary Fishery: LLS (W), SMB, LMB Access: Carry in/walk in access off Tower Rd. Notes: No developed launch. Map: Delorme atlas map 12 section A-2 Swan Lake Swanville, Waldo Cty SPECIAL REGULATIONS APPLY Max Depth: 87 ft Area: 1,370 ac. Primary Fishery: LLS (W), LKT (W), BKT (S), SMB Access: Trailered boat access on Rte 141. Notes: Improved launch. Map: Delorme atlas map 22 section E-5

Upper Narrows Pond Winthrop, Kennebec Cty SPECIAL REGULATIONS APPLY Max Depth: 54 ft Area: 279 ac. Primary Fishery: LLS (S), LKT (S), SMB, LMB Access: Carry in access on Narrows Pond Rd.

Notes: No developed launch. Map: Delorme atlas map 12 section C-3 **Wassookeag Lake** Dexter, Penobscot Cty SPECIAL REGULATIONS APPLY Max Depth: 86 ft Area: 1,062 ac. Primary Eichery: LLS (S) LKT (S) SMB

Primary Fishery: LLS (S), LKT (S), SMB Access: Trailered boat access on Rte 23. Notes: Improved launch. Map: Delorme atlas map 32 section D-1

SPLAKE FISHING

Basin Pond Fayette, Kennebec Cty SPECIAL REGULATIONS APPLY Max Depth: 27 ft Area: 106 ac. Primary Fishery: BKT (S), SPK (S) Access: Carry in access off Shore Rd. Notes: Unimproved launch. Map: Delorme atlas map 12 section A-2

Jimmie Pond Hallowell, Kennebec Cty SPECIAL REGULATIONS APPLY Max Depth: 75 ft Area: 107 ac. Primary Fishery: BKT (S), SPK (S), LMB, SMB Access: Carry in access off Meadowhill Rd. Notes: Unimproved launch located in Jamies Pond WMA.

Map: Delorme atlas map 12 section C-4

BROWN/RAINBOW TROUT FISHING

Alford Lake Hope, Knox Cty SPECIAL REGULATIONS APPLY Max Depth: 78 ft Area: 577 ac. Primary Fishery: BNT (S), BKT (S), SMB Access: Trailered boat access on Beaver Lodge Rd. Notes: Improved launch. Map: Delorme atlas map 14 section D-2 **Biscay Pond** Bremen, Lincoln Cty SPECIAL REGULATIONS APPLY Max Depth: 61 ft Area: 377 ac. Primary Fishery: BNT (S), SPK (S), SMB, LMB Access: Trailered boat access off Biscay Rd. Notes: Improved launch. Map: Delorme atlas map 7 section A & B-4

Damariscotta Lake Damariscotta,

Lincoln Cty Max Depth: 114 ft Area: 4,375 ac. Primary Fishery: BNT (S), LKT (S), SMB, LMB Access: Trailered boat access on Rte 213 and on East Neck Rd. Notes: Improved launch. Map: Delorme atlas map 13 section D & E-4

Flying Pond Vienna, Kennebec Cty

SPECIAL REGULATIONS APPLY Max Depth: 80 ft Area: 360 ac. Primary Fishery: BNT (S), BKT (S), SMB, LMB Access: Trailered boat access on Rte 41. Notes: Improved launch. Map: Delorme atlas map 20 section E-3

Great Pond Belgrade, Kennebec Cty

Max Depth: 69 ft Area: 8,239 ac. Primary Fishery: BNT (S), LLS (W), SMB, LMB Access: Trailered boat access off Rte 27. Notes: Improved launch. Map: Delorme atlas map 20 section E-4 & 5

Kaler Pond Waldoboro, Lincoln Cty

Max Depth: 15 ft Area: 87 ac. Primary Fishery: BNT (S) Access: Carry in/walk in access off Rte 1. Notes: No developed launch. Map: Delorme atlas map 13 section E-4

Lake George Canaan, Somerset Cty

SPECIAL REGULATIONS APPLY Max Depth: 68 ft Area: 335 ac. Primary Fishery: RBT (S), BNT (S), BKT (S), SMB Access: Trailered boat access off Rte 2. Notes: Unimproved launch. Map: Delorme atlas map 21 section B-2

Megunticook Lake Lincolnville, Knox Cty

SPECIAL REGULATIONS APPLY Max Depth: 65 ft Area: 1,305 ac. Primary Fishery: RBT (S), BNT (S), SMB Access: Trailered boat access on Rte 105 and Rte 52. Notes: Improved launches. Map: Delorme atlas map 14 section C & D-3

Spectacle Pond Vassalboro, Kennebec Cty Primary Fishery: BNT (S), BKT (S), LMB SEE LISTING ON PAGE 12

Washington Pond Washington, Knox Cty SPECIAL REGULATIONS APPLY Max Depth: 36 ft Area: 551 ac. Primary Fishery: BNT (S), SMB Access: Trailered boat access on Rte 105. Notes: Unimproved launch. Map: Delorme atlas map 13 section C-5

LAKE TROUT (TOGUE) FISHING

Damariscotta Lake Damariscotta, Lincoln Cty Primary Fishery: LKT (S), BNT (S), SMB, LMB

Primary Fishery: LKT (S), BNT (S), SMB, LMB SEE LISTING ON PAGE 13 (LEFT)

Echo Lake Mt. Vernon, Kennebec Cty Primary Fishery: LKT (S&W), LLS (W), BKT (S), SPK (S), SMB, LMB SEE LISTING ON PAGE 12

Lower Narrows Pond Winthrop, Kennebec Cty

SPECIAL REGULATIONS APPLY Max Depth: 106 ft Area: 255 ac. Primary Fishery: LKT (S), LLS (S), SMB, LMB Access: Small boat access from Upper Narrows Pond on Rte 202 or from Narrows Pond Rd. Notes: Unimproved launch on Rte 202. No developed launch on Narrows Pond Rd. Map: Delorme atlas map 12 section C-3

Maranacook Lake Winthrop,

Kennebec Cty SPECIAL REGULATIONS APPLY Max Depth: 118 ft Area: 1,673 ac. Primary Fishery: LKT (S), BNT (S), SMB, LMB Access: Trailered boat access on Rte 41 and in the town of Winthrop. Notes: Improved launches. Map: Delorme atlas map 12 section B & C-3

Sheepscot Lake Palermo, Waldo Cty

SPECIAL REGULATIONS APPLY Max Depth: 132 ft Area: 1,193 ac. Primary Fishery: LKT (W), LLS (W), BKT (S), SPK (S), BNT (S), SMB, LMB Access: Trailered boat access on Rte 3. Notes: Improved launch. Map: Delorme atlas map 13 section B-4

Swan Lake Swanville, Waldo Cty Primary Fishery: LKT (W), LLS (W), BKT (S), SMB SEE LISTING ON PAGE 12

Wassookeag Lake Dexter, Penobscot Cty Primary Fishery: LKT (S), LLS (S), SMB SEE LISTING ON PAGE 12



Steve Greenleaf with his large togue. Photo Courtesy: Steve Greenleaf Page 13

BASS FISHING

Androscoggin Lake Wayne, Kennebec Cty

Max Depth: 38 ft Area: 3,826 ac. Primary Fishery: SMB, LMB, BNT (S) Access: Trailered boat access on Rte 133. Notes: Improved launch. Map: Delorme atlas map 12 section C-1 & 2

Annabessacook Lake Monmouth,

Kennebec Cty SPECIAL REGULATIONS APPLY Max Depth: 49 ft Area: 1,420 ac. Primary Fishery: SMB, LMB, BNT (S) Access: Carry in access from Waugan Rd. Notes: Unimproved launch. Map: Delorme atlas map 12 section B & C-3

China Lake China, Kennebec Cty

SPECIAL REGULATIONS APPLY Max Depth: 85 ft Area: 3,845 ac. Primary Fishery: SMB, LMB, BNT (S), BKT (S) Access: Trailered boat access on Rte 32 and Rte 9. Notes: Improved launches. Map: Delorme atlas map 13 section A-3

Cobbosseecontee Lake Winthrop,

Kennebec Cty SPECIAL REGULATIONS APPLY Max Depth: 100 ft Area: 5,543 ac. Primary Fishery: SMB, LMB, BNT (S) Access: Trailered boat access on Launch Drive and Turtle Run Rd. Notes: Improved launches. Map: Delorme atlas map 12 section C-3 & 4

Damariscotta Lake Damariscotta,

Lincoln Cty Primary Fishery: SMB, LMB, BNT (S), LKT (S) SEE LISTING ON PAGE 13 (LEFT)

East Pond Oakland, Kennebec Cty SPECIAL REGULATIONS APPLY Max Depth: 27 ft Area: 1,823 ac. Primary Fishery: SMB, LMB, BNT (S) Access: Trailered boat access East Pond Rd. Notes: Improved launch. Map: Delorme atlas map 20 section D-5

Great Moose Pond Hartland, Somerset Cty SPECIAL REGULATIONS APPLY

Max Depth: 50 ft Area: 3,584 ac. Primary Fishery: SMB, BNT (S), LLS (S) Access: Trailered boat access on Great Moose Dr. Notes: Improved launch. Map: Delorme atlas map 31 section E-3 & 4

North Pond Smithfield, Somerset Cty SPECIAL REGULATIONS APPLY Max Depth: 20 ft Area: 2,225 ac. Primary Fishery: SMB, LMB, BNT (S) Access: Trailered boat access on North Shore Dr. onto Bog Stream. Boat down to lake. Notes: Improved launch. Map: Delorme atlas map 20 section D-4 Megunticook Lake Lincolnville, Knox Cty Primary Fishery: SMB, BNT (S), RBT (S) SEE LISTING ON PAGE 13

Nequasset Lake Woolwich, Sagadahoc Cty

SPECIAL REGULATIONS APPLY Max Depth: 63 ft Area: 392 ac. Primary Fishery: SMB, LMB, BNT (S) Access: Trailered boat access on George Wright Rd. Boat up to the lake. Notes: Improved launch. Map: Delorme atlas map 6 section B-5

Plymouth Pond Plymouth, Penobscot Cty

Max Depth: 10 ft Area: 480 ac. Primary Fishery: SMB, LMB Access: Trailered boat access on Moosehead Trail. Notes: Improved launch. Map: Delorme atlas map 22 section B-2

Quantabacook Lake Searsmont, Knox Cty

Max Depth: 51 ft Area: 693 ac. Primary Fishery: SMB, LMB, BNT (S) Access: Carry in access on Bryant Rd. off Rte 3. Notes: Unimproved launch. Map: Delorme atlas map 14 section B-2

Unity Pond Unity, Waldo Cty

SPECIAL REGULATIONS APPLY Max Depth: 41 ft Area: 2,528 ac. Primary Fishery: SMB, LMB, BNT (S) Access: Trailered boat access on Kanokolus Rd. Notes: Improved launch. Map: Delorme atlas map 22 section D-1

Webber Pond Vassalboro, Kennebec Cty

Max Depth: 41 ft Area: 1,201 ac. Primary Fishery: SMB, LMB, BNT (S) Access: Trailered boat access on Dam Rd. Notes: Improved launch. Map: Delorme atlas map 13 section B-2

STREAMS / RIVERS / BROOKS

Belgrade Stream Belgrade, Kennebec Cty SPECIAL REGULATIONS APPLY Primary Fishery: SMB, LMB, BKT (S) Access: Carry in access from Wings Mills Rd. and Rte 27. Notes: Unimproved launches. Map: Delorme atlas map 12 section A-4

Kennebec River Augusta, Kennebec Cty SPECIAL REGULATIONS APPLY Primary Fishery: SMB, LMB, BNT (S) Access: Trailered boat access from Waterville, Sidney, Augusta, Hallowell, Gardiner, and Richmond. Notes: Improved launches. Map: Delorme atlas map 12 section C thru E-5 **Kennebec River** Fairfield, Somerset Cty SPECIAL REGULATIONS APPLY Primary Fishery: BNT (S), SMB Access: Trailered boat access from Skowhegan, Hinckley, Shawmut, and Rte 201, Fairfield. Notes: Improved launches. Map: Delorme atlas map 21 section C & D-2

Medomak River Waldoboro, Kennebec Cty SPECIAL REGULATIONS APPLY Primary Fishery: BNT (S), SMB Access: Walk in access.

Access: Walk in access. Map: Delorme atlas map 13 section D & E-5

Messalonskee Stream Oakland,

Kennebec Cty SPECIAL REGULATIONS APPLY Primary Fishery: BKT (S), SMB, LMB Access: Walk in access from E. School St. Map: Delorme atlas map 21 section E-1

Pemaquid River Bristol, Kennebec Cty SPECIAL REGULATIONS APPLY Primary Fishery: BKT (S), BNT (S), LMB Access: Carry in access and walk in access. Notes: No developed launches. Map: Delorme atlas map 7 section C-3

Sebasticook River Benton, Kennebec Cty

SPECIAL REGULATIONS APPLY Primary Fishery: SMB, LMB, BKT (S) Access: Trailered boat access from Peltoma Rd. (Pittsfield), carry in access from Rte 11 (Burnham). Notes: Improved launch on Peltoma Rd, unimproved launch on Rte 11. Map: Delorme atlas map 21 section D-3 & 4

St. George River Searsmont, Waldo Cty

SPECIAL REGULATIONS APPLY Primary Fishery: BKT (S), BNT (S), LMB Access: Walk in access. Map: Delorme atlas map 14 section B-2

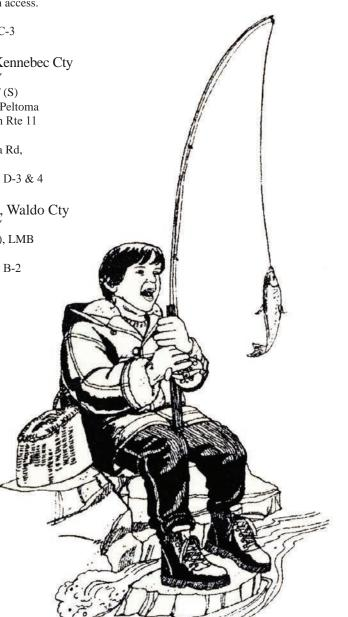
Twenty-five Mile Stream Unity, Waldo Cty

Primary Fishery: SMB Access: Walk in access. Map: Delorme atlas map 21 section D-5

YOUTH FISHING WATERS

Quarry Pond Waldoboro, Lincoln Cty SPECIAL REGULATIONS APPLY Primary Fishery: BKT (S), SMB Access: Walk in access. Map: Delorme atlas map 13 section E-5

Swan Island Richmond, Sagadahoc Cty SPECIAL REGULATIONS APPLY Primary Fishery: BKT (S) Map: Delorme atlas map 6 section A-5



DOWNEAST REGION Region C

The Downeast Region has an exciting mixture of both coldwater and warmwater fishing opportunities from its scenic coastal plain to its undeveloped, tranquil interior. Anglers visiting eastern Maine will have no trouble finding the fish species that suits them. From vibrantly colored brook trout or silvery salmon to hard-fighting smallmouth bass or the eager biting schools of white perch, it's hard to beat the Downeast Region for fishing diversity. —Greg Burr, Regional Fisheries Biologist

BROOK TROUT FISHING

Echo Lake Mount Desert, Hancock Cty SPECIAL REGULATIONS APPLY Max Depth: 66 ft Area: 237 ac. Primary Fishery: BKT (S&W), LLS (S) Access: Trailered boat access off Rte 102. Notes: Improved launch. Map: Delorme atlas map 16 section C-2

Long Pond Great Pond Plt., Hancock Cty

SPECIAL REGULATIONS APPLY Max Depth: 36 ft Area: 271 ac. Primary Fishery: BKT (S) Access: Carry in access 27000 Rd. off Stud Mill Rd. Notes: Unimproved launch. Map: Delorme atlas map 34 section E-3

Monroe Lake T 43 MD, Washington Cty SPECIAL REGULATIONS APPLY Max Depth: 31 ft Area: 45 ac. Primary Fishery: BKT (S) Access: Small boat access via dirt road off Stud Mill Rd. Notes: Unimproved launch. 4WD vehicle recommended. Map: Delorme atlas map 35 section C-4

Pineo Pond Deblois, Washington Cty

SPECIAL REGULATIONS APPLY Max Depth: 52 ft Area: 7 ac. Primary Fishery: BKT (S) Access: Carry in access via gravel road off Schoodic Pond Rd. Notes: 4WD vehicle recommended. Map: Delorme atlas map 25 section C-2

Simmons Pond Hancock, Hancock Cty

SPECIAL REGULATIONS APPLY Max Depth: 27 ft Area: 7 ac. Primary Fishery: BKT (S) Access: Carry in access on Salem Rd. off Wyman Rd. Notes: No developed launch. Map: Delorme atlas map 24 section E-2

Simpson Pond Roque Bluffs, Washington Cty SPECIAL REGULATIONS APPLY

Max Depth: 5 ft Area: 21 ac. Primary Fishery: BKT (S), BNT (S) Access: Carry in access off Schoppee Point Rd. Notes: No developed launch. Map: Delorme atlas map 26 section D-3

West Pike Brook Pond T 18 MD,

Washington Cty SPECIAL REGULATIONS APPLY Max Depth: 32 ft Area: 32 ac. Primary Fishery: BKT (S) Access: Carry in access via gravel road off Schoodic Pond Rd. Notes: 4WD vehicle recommended. Map: Delorme atlas map 25 section C-3

Witch Hole Pond Bar Harbor, Hancock Cty

SPECIAL REGULATIONS APPLY Max Depth: 33 ft Area: 28 ac. Primary Fishery: BKT (S) Access: Walk in from Carriage Rd. at Duck Brook entrance. Notes: No developed launch. Map: Delorme atlas map 16 section B-4

LANDLOCKED SALMON FISHING

Big Lake Greenlaw Chopping Twp, Washington Cty SPECIAL REGULATIONS APPLY Max Depth: 70 ft Area: 10,305 ac. Primary Fishery: LLS (S&W), SMB Access: Carry in access on Big Lake Rd. and off West St. Notes: unimproved launches. Map: Delorme atlas map 35 section B & C-5

Branch Lake Ellsworth, Hancock Cty SPECIAL REGULATIONS APPLY Max Depth: 123 ft Area: 2,703 ac. Primary Fishery: LLS (S&W), BNT (W), LKT (W) Access: Trailered boat access on Happy Town Rd. Notes: Improved launch. Map: Delorme atlas map 23 section D & E-5

Brewer Lake Orrington, Penobscot Cty Max Depth: 48 ft Area: 881 ac. Primary Fishery: LLS (S), SMB Access: Trailered boat access on Brewer Lake Rd. Notes: Improved launch. Map: Delorme atlas map 23 section C-3

Cathance Lake Cooper, Washington Cty SPECIAL REGULATIONS APPLY Max Depth: 75 ft Area: 2,905 ac.

Max Depth: 75 ft Area: 2,905 ac. Primary Fishery: LLS (S), BKT (W) Access: Trailered boat access on Rte 191. Notes: Improved launch. Map: Delorme atlas map 15 section E-3 & 4

Donnell Pond Franklin, Hancock Cty

SPECIAL REGULATIONS APPLY Max Depth: 119 ft Area: 1,120 ac. Primary Fishery: LLS (S&W) Access: Trailered boat access on Moose Rd. off Donnell Pond Rd. Notes: Improved launch. Map: Delorme atlas map 24 section D-4 & 5

Gardner Lake East Machias,

Washington Cty Max Depth: 56 ft Area: 3,886 ac. Primary Fishery: LLS (S) Access: Trailered boat access on Chases Mill Rd and Gardner's Lake Rd. Notes: Improved launches. Gardner's Lake Rd. gated. Map: Delorme atlas map 26 section B-4 (Delorme lists this lake as Garden Lake)

Green Lake Ellsworth, Hancock Cty SPECIAL REGULATIONS APPLY Max Depth: 108 ft Area: 1,613 ac. Primary Fishery: LLS (S&W), LKT (S) Access: Trailered boat access on Nicklyn Rd. Notes: Improved launch. Map: Delorme atlas map 24 section D-1



Chris Fickett Jr. with a Landlocked Salmon. Photo courtesy: Chris Fickett Sr.

Long Pond Mount Desert, Hancock Cty SPECIAL REGULATIONS APPLY Max Depth: 113 ft Area: 897 ac. Primary Fishery: LLS (S&W), BKT (S) Access: Trailered boat access on Rte 102. Notes: Improved launch. Map: Delorme atlas map 16 section B & C-2

Phillips Lake Dedham, Hancock Cty SPECIAL REGULATIONS APPLY Max Depth: 98 ft Area: 828 ac. Primary Fishery: LLS (S&W), LKT (W) Access: Trailered boat access on Rte 1A. Notes: Improved launch. Map: Delorme atlas map 23 section C-4

Tunk Lake T 10 SD, Hancock Cty

SPECIAL REGULATIONS APPLY Max Depth: 222 ft Area: 2,010 ac. Primary Fishery: LLS (S&W), LKT (W), BKT (S) Access: Trailered boat access on Rte 182. Notes: Improved launch. Map: Delorme atlas map 25 section D & E-1

West Grand Lake Grand Lake Stream, Washington Cty

SPECIAL REGULATIONS APPLY Max Depth: 128 ft Area: 14,340 ac. Primary Fishery: LLS (S&W), LKT (W) Access: Trailered boat access at West Grand Dam. Notes: Improved launch. Map: Delorme atlas map 35 section B-3 & 4

BROWN TROUT FISHING

Flanders Pond Sullivan, Hancock Cty Max Depth: 32 ft Area: 537 ac. Primary Fishery: BNT (S) Access: Trailered boat access on Flanders Pond Rd. off Rte 183. Notes: Improved launch. Map: Delorme atlas map 24 section E-5

Great Pond Great Pond Plt, Hancock Cty SPECIAL REGULATIONS APPLY Max Depth: 34 ft Area: 679 ac. Primary Fishery: BNT (S) Access: Trailered boat access on Great Pond Rd. Notes: Improved launch. This road is gated. Map: Delorme atlas map 34 section E-3

Hancock Pond Bucksport, Hancock Cty

Max Depth: 25 ft Area: 59 ac. Primary Fishery: BNT (S) Access: Carry in access on Rte 46. Notes: No developed launch. Map: Delorme atlas map 23 section D-3

King Pond Great Pond Plt., Hancock Cty SPECIAL REGULATIONS APPLY Max Depth: 22 ft Area: 148 ac. Primary Fishery: BNT (S) Access: Carry in access on 27000 Rd. off Stud Mill Rd. Notes: This road is gated. Map: Delorme atlas map 34 section E-3 **Lower Patten Pond** Surry, Hancock Cty SPECIAL REGULATIONS APPLY Max Depth: 87 ft Area: 741 ac. Primary Fishery: BNT (S&W), LLS (S) Access: Trailered boat access on N. Bend Rd. Notes: Improved launch. Map: Delorme atlas map 23 section E-5

Molasses Pond Eastbrook, Hancock Cty SPECIAL REGULATIONS APPLY Max Depth: 47 ft Area: 1,252 ac. Primary Fishery: BNT (S), LLS (S) Access: Trailered boat access on Molasses Pond Rd. Notes: Improved launch. Map: Delorme atlas map 24 section C-4

Pennamaquan Lake Charlotte,

Washington Cty SPECIAL REGULATIONS APPLY Max Depth: 24 ft Area: 1,209 ac. Primary Fishery: BNT (S) Access: Trailered boat access at Porter's Landing off Mt. Tom Rd. Notes: Improved launch. Map: Delorme atlas map 37 section D-1

Rocky Lake Whiting, Washington Cty

SPECIAL REGULATIONS APPLY Max Depth: 33 ft Area: 1,126 ac. Primary Fishery: BNT (S&W) Access: Trailered boat access on Halls Mills Rd. Notes: Improved launch. Map: Delorme atlas map 26 section B-5

Round Lake Charlotte, Washington Cty SPECIAL REGULATIONS APPLY Max Depth: 14 ft Area: 558 ac. Primary Fishery: BNT (S) Access: Trailered boat access off Charlotte Rd. Notes: Improved launch. Map: Delorme atlas map 36 section D-5

Walkers Pond Sedgwick, Hancock Cty SPECIAL REGULATIONS APPLY Max Depth: 47 ft Area: 697 ac. Primary Fishery: BNT (S) Access: Trailered boat access on gravel road off Cooper Farm Rd. off Rte 176. Notes: Improved launch. Map: Delorme atlas map 15 section B & C-3

LAKE TROUT (TOGUE) FISHING

Beech Hill Pond Otis, Hancock Cty SPECIAL REGULATIONS APPLY Max Depth: 104 ft Area: 1,351 ac. Primary Fishery: LKT (W), LLS (S) Access: Trailered boat access on West Shore Rd. off Gary Moore Rd. off Rte 180. Notes: Improved launch. Map: Delorme atlas map 24 section C-1

Branch Lake Ellsworth, Hancock Cty SPECIAL REGULATIONS APPLY Primary Fishery: LKT (W), BNT (W), LLS (S&W) SEE LISTING ON PAGE 15 Phillips Lake Dedham, Hancock Cty Primary Fishery: LKT (W), LLS (S&W) SEE LISTING ON PAGE 15

Notes: Improved launch.

Tunk Lake T 10 SD, Hancock Cty Primary Fishery: LKT (W), LLS (S&W), BKT (S) SEE LISTING ON PAGE 15

Eagle Lake Bar Harbor, Hancock Cty

Primary Fishery: LKT (W), LLS (S), BKT (S)

Access: Trailered boat access on Rte 233.

Map: Delorme atlas map 16 section B-3 & 4

Green Lake Ellsworth, Hancock Cty

SEE LISTING ON PAGE 15

Hopkins Pond Mariaville, Hancock Cty

Access: Trailered boat access on E. Hopkins Pond

Jordan Pond Mount Desert, Hancock Cty

Access: Trailered boat access on Park Loop Rd.

Primary Fishery: LKT (S), LLS (S&W)

SPECIAL REGULATIONS APPLY

Map: Delorme atlas map 24 section B-1

SPECIAL REGULATIONS APPLY

Primary Fishery: LKT (W), LLS (S)

Map: Delorme atlas map 16 section C-3

Max Depth: 150 ft Area: 187 ac.

Max Depth: 65 ft Area: 442 ac. Primary Fishery: LKT (W), BKT (S&W)

Rd. off Rte 9.

Notes: Improved launch.

SPECIAL REGULATIONS APPLY

Max Depth: 110 ft Area: 436 ac.

Notes: Improved launch.

West Grand Lake Grand Lake Stream,

Washington Cty Primary Fishery: LKT (W), LLS (S&W) SEE LISTING ON PAGE 16 (LEFT)

West Musquash Lake Talmadge,

Washington Cty SPECIAL REGULATIONS APPLY Max Depth: 108 ft Area: 1,613 ac. Primary Fishery: LKT (W), LLS (S&W), BKT (W) Access: Trailered boat access via gravel road off Amazon Rd. off Rte 6. Notes: Improved launch. Map: Delorme atlas map 35 section A-3

BASS FISHING

Big Lake Greenlaw Chopping Twp, Washington Cty Primary Fishery: SMB, LLS (S&W) SEE LISTING ON PAGE 15

Branch Lake Ellsworth, Hancock Cty Primary Fishery: SMB, LLS (S&W), LKT (S&W) SEE LISTING ON PAGE 15 Brewer Lake Orrington, Penobscot Cty Primary Fishery: SMB, LLS (S) SEE LISTING ON PAGE 15

Crawford Lake Crawford, Washington Cty

SPECIAL REGULATIONS APPLY Max Depth: 27 ft Area: 1,677 ac. Primary Fishery: SMB, LMB Access: Trailered boat access on International Dr. off Rte 9. Notes: Improved launch. Map: Delorme atlas map 36 section D-2

Love Lake Alexander, Washington Cty

Max Depth: 40 ft Area: 672 ac. Primary Fishery: SMB, LLS (S&W), BKT (S&W) Access: Carry in access on Love Lake Rd. Notes: Unimproved launch. 4WD recommended. Map: Delorme atlas map 36 section D & E-2

Meddybemps Lake Meddybemps,

Washington Cty SPECIAL REGULATIONS APPLY Max Depth: 58 ft Area: 6,765 ac. Primary Fishery: SMB Access: Trailered boat access on Rte 191. Notes: Improved launch. Map: Delorme atlas map 36 section D-4

Pleasant Lake Alexander, Washington Cty

SPECIAL REGULATIONS APPLY Max Depth: 36 ft Area: 339 ac. Primary Fishery: SMB, LLS (S&W) Access: Trailered boat access from campground off Davis Rd. Notes: Improved launch. Fee to launch. Map: Delorme atlas map 36 section D-3

Pocomoonshine Lake Princeton,

Washington Cty SPECIAL REGULATIONS APPLY Max Depth: 40 ft Area: 2,464 ac. Primary Fishery: SMB Access: Trailered boat access Pokey Rd. and Lake Rd. Notes: Improved launches. Map: Delorme atlas map 36 section C-2

West Grand Lake Grand Lake Stream,

Washington Cty Primary Fishery: SMB, LLS (S&W), LKT (W) SEE LISTING ON PAGE 16

Woodland Flowage Baileyville,

Washington Cty SPECIAL REGULATIONS APPLY Max Depth: 32 ft Area: 1,200 ac. Primary Fishery: SMB Access: Trailered boat access on Track Rd. Notes: Improved launch. Map: Delorme atlas map 36 section B-3 & 4

RIVERS / STREAMS / BROOKS

Dennys River Dennysville, Washington Cty SPECIAL REGULATIONS APPLY Primary Fishery: BKT (S) Access: Walk in access. Map: Delorme atlas map 36 section E-5

East Machias River East Machias, Washington Cty SPECIAL REGULATIONS APPLY Primary Fishery: BKT (S)

Primary Fishery: BKT (S) Access: Walk in access off Rte 9. Map: Delorme atlas map 26 section B-4

Grand Lake Stream Grand Lake

Stream, Washington Cty SPECIAL REGULATIONS APPLY Primary Fishery: BKT (S), LLS (S) Access: Walk in access from Village or Grand Lake Stream Rd. Map: Delorme atlas map 35 section B-4

Machias River T25 MD, Washington Cty SPECIAL REGULATIONS APPLY Primary Fishery: BKT (S) Access: Walk in access off Rte 9. Map: Delorme atlas map 25 section A-4

Middle Branch Union River Aurora,

Hancock Cty SPECIAL REGULATIONS APPLY Primary Fishery: BKT (S) Access: Walk in access off Rte 9. Map: Delorme atlas map 24 section A-3

Mopang Stream T30 MD, Washington Cty SPECIAL REGULATIONS APPLY Primary Fishery: BKT (S) Access: Walk in access off Rte 9. Map: Delorme atlas map 25 section A-2

Old Stream T 31 MD, Washington Cty SPECIAL REGULATIONS APPLY Primary Fishery: BKT (S) Access: Walk in access off Rte 9.

Map: Delorme atlas map 25 section A-5

Pleasant River T24 MD, Washington Cty SPECIAL REGULATIONS APPLY Primary Fishery: BKT (S) Access: Walk in access off Hatchery Rd. Map: Delorme atlas map 25 section B-2

St. Croix River Vanceboro, Washington Cty

SPECIAL REGULATIONS APPLY Primary Fishery: LLS (S) Access: Walk in access off Kellyland Rd. Map: Delorme atlas map 46 section C-3

West Branch Union River Amherst,

Washington Cty SPECIAL REGULATIONS APPLY Primary Fishery: BKT (S) Access: Walk in access off River Rd. Map: Delorme atlas map 24 section A-2

YOUTH FISHING WATERS

Foxhole Pond Deblois, Washington Cty SPECIAL REGULATIONS APPLY Max Depth: 12 ft Area: 15 ac. Primary Fishery: BKT (S) Access: Walk in access via gravel road off Rte 193. Map: Delorme atlas map 25 section E-3 & 4

Meyers Ponds, North and South

Columbia, Washington Cty SPECIAL REGULATIONS APPLY Max Depth: 29 ft Area: 9 ac. Primary Fishery: BKT (S) Access: Walk in access via gravel road off Pea Ridge Rd. Map: Delorme atlas map 25 section C-3

Penobscot County Conservation Pond

Brewer, Penobscot Cty SPECIAL REGULATIONS APPLY Max Depth: 8 ft Area: 2 ac. Primary Fishery: BKT (S) Access: Walk in access off Rte 9 in Brewer. Map: Delorme atlas map 15 section E-3 & 4



L-R: Scott Davis, Henry Gingras, Iden Ottman, Thomas Gingras, and Luella Ottman pose with their Smallmouth Bass. Photo Courtesy: Scott Davis

RANGELEY LAKES REGION Region D

The Rangeley Lakes Region extends from the upper New Hampshire border to the easternmost edge of the Upper Kennebec River drainage. Landlocked salmon, lake trout, and smallmouth bass are all popular and plentiful fish species that are regularly caught by anglers, but brook trout are by far the most targeted. Most of the region's lakes, pond, rivers, streams, and brooks are well-suited for brook trout and offer an array of different types of fishing opportunities for them. Regardless of what you fish for, this region provides wonderful fishing adventures. —Dave Howatt, Assistant Regional Fisheries Biologist

BROOK TROUT FISHING

Beaver Pond Twp D, Franklin Cty SPECIAL REGULATIONS APPLY Max Depth: 19 ft Area: 20 ac. Primary Fishery: BKT (S) Access: Carry in access on Rte 17. Notes: Unimproved launch. Map: Delorme atlas map 18 section B-4

Big Dimmick Pond Caratunk, Somerset Cty

SPECIAL REGULATIONS APPLY Max Depth: 39 ft Area: 90 ac. Primary Fishery: BKT (S&W) Access: Carry in access on Baker Dimmick Rd. off Trout Dale Rd. Notes: No developed launch. Map: Delorme atlas map 30 section B-4

Chain of Ponds Chain of Ponds, Franklin Cty

SPECIAL REGULATIONS APPLY Max Depth: 106 ft Area: 700 ac. Primary Fishery: BKT (S&W), LLS (W) Access: Trailered boat access on Rte 27. Notes: Improved launches, mostly from campsites. Map: Delorme atlas map 38 section E-4

Hills Pond Perkins Twp, Franklin Cty

SPECIAL REGULATIONS APPLY Max Depth: 31 ft Area: 22 ac. Primary Fishery: BKT (S) Access: Carry in access on Rte 156. Notes: No developed launch. Map: Delorme atlas map 19 section C-3

Little Austin Pond Bald Mtn Twp,

Somerset Cty SPECIAL REGULATIONS APPLY Max Depth: 33 ft Area: 110 ac. Primary Fishery: BKT (S&W) Access: Carry in access via gravel road off Bald Mtn Pond Rd. Notes: Unimproved launch. Map: Delorme atlas map 30 section B-5

Little Jim Pond Jim Pond Twp, Franklin Cty SPECIAL REGULATIONS APPLY Max Depth: 37 ft Area: 64 ac. Primary Fishery: BKT (S) Access: Carry in access off King & Bartlett Rd. Notes: Unimproved launch. Map: Delorme atlas map 29 section A-2

Quimby Pond Rangeley, Franklin Cty

SPECIAL REGULATIONS APPLY Max Depth: 12 ft Area: 165 ac. Primary Fishery: BKT (S&W) Access: Carry in access on Quimby Pond Rd. Notes: Unimproved launch. Map: Delorme atlas map 28 section E-4

Sandy River Ponds Sandy River Plt, Franklin Cty

SPECIAL REGULATIONS APPLY Max Depth: 58 ft Area: 115 ac. Primary Fishery: BKT (S&W) Access: Carry in access on Rte 4. Notes: Unimproved launch. Map: Delorme atlas map 19 section A-1

West Richardson Pond Adamstown

Twp, Oxford Cty SPECIAL REGULATIONS APPLY Max Depth: 41 ft Area: 423 ac. Primary Fishery: BKT (S&W), LLS (W) Access: Carry in access on West Richardson Rd. off Rte 16. Notes: Unimproved launch. Map: Delorme atlas map 28 section E-1 & 2

LANDLOCKED SALMON FISHING

Aziscohos Lake Lincoln Plt, Oxford Cty SPECIAL REGULATIONS APPLY Max Depth: 60 ft Area: 6,700 ac. Primary Fishery: LLS (W), BKT (W) Access: Trailered boat access on Camp 10 Bridge Rd. and Lincoln Pond Rd. at campground. Notes: Improved launch. Trailered boat access. Map: Delorme atlas map 28 section C-1 & E-2 Chain of Ponds Chain of Ponds, Franklin Cty Primary Fishery: LLS (W), BKT (S&W) SEE LISTING ON PAGE 18 (LEFT)

Jim Pond Jim Pond Twp, Franklin Cty SPECIAL REGULATIONS APPLY Max Depth: 125 ft Area: 320 ac. Primary Fishery: LLS (W), LKT (W), BKT (S&W) Access: Trailered boat access off Jim Pond Rd. Notes: Improved launch. Map: Delorme atlas map 29 section A-1

Loon Lake Dallas Plt, Franklin Cty SPECIAL REGULATIONS APPLY Max Depth: 57 ft Area: 176 ac. Primary Fishery: LLS (S&W), BKT (S&W) Access: Carry in access off Loon Lake Rd. Notes: Unimproved launch.. Map: Delorme atlas map 28 section D-5

Mooselookmeguntic Lake Rangeley, Franklin Cty

SPECIAL REGULATIONS APPLY Max Depth: 139 ft Area: 16,300 ac. Primary Fishery: LLS (W), BKT (W) Access: Trailered boat access off Rte 16, on Haines Landing, or on S. Arm Rd. Notes: Improved launches. Map: Delorme atlas map 28 section E-3

Porter Lake New Vineyard, Franklin Cty SPECIAL REGULATIONS APPLY Max Depth: 86 ft Area: 527 ac. Primary Fishery: LLS (S), LKT (W), BKT (S) Access: Trailered boat access off Pond Rd. Notes: Improved launch. Map: Delorme atlas map 20 section C-1 & 2

Rangeley Lake Rangeley, Franklin Cty SPECIAL REGULATIONS APPLY Max Depth: 149 ft Area: 6,000 ac. Primary Fishery: LLS (S&W), BKT (S&W) Access: Trailered boat access in Rangeley Lake State Park, Rangeley Town park, and on Rte 4. Notes: Improved launches. Map: Delorme atlas map 28 section E-4 & 5

Richardson Lakes Richardsontown

Twp, Oxford Cty SPECIAL REGULATIONS APPLY Max Depth: 108 ft Area: 5,100 ac. Primary Fishery: LLS (S&W), BKT (S&W), LKT (W) Access: Trailered boat access on South Arm Rd and Mill Brook Rd. Notes: Improved launches. Map: Delorme atlas map 18 section A & B-2

Spencer Lake Hobbstown, Somerset Cty

SPECIAL REGULATIONS APPLY Max Depth: 135 ft Area: 1,819 ac. Primary Fishery: LLS (S), LKT (W), BKT (W) Access: Trailered boat access via launch on Fish Pond on gravel road off Spencer Rd. Boat down to Spencer Lake. Notes: Improved launch. Map: Delorme atlas map 39 section D & E-4

Varnum Pond Temple, Franklin Cty

SPECIAL REGULATIONS APPLY Max Depth: 75 ft Area: 370 ac. Primary Fishery: LLS (S), LKT (W). BKT (S) Access: Trailered boat access off of Varnum Pond Rd. Notes: Improved launch. Map: Delorme atlas map 19 section D-5

Wyman Lake Moscow, Somerset Cty

SPECIAL REGULATIONS APPLY Max Depth: 140 ft Area: 3,146 ac. Primary Fishery: LLS (S&W), BKT (S&W), SPK (S), SMB Access: Trailered boat access on Ridge Rd and Canada Rd. Notes: Improved launches. Map: Delorme atlas map 30 section C-3

BROWN TROUT FISHING

Lufkin Pond Phillips, Franklin Cty SPECIAL REGULATIONS APPLY Max Depth: 28 ft Area: 47 ac. Primary Fishery: BNT (S), SPK (S), SMB Access: Carry in access off Number 6 Rd. Notes: No developed launch. Map: Delorme atlas map 19 section A-2

Mount Blue Pond Avon, Franklin Cty

SPECIAL REGULATIONS APPLY Max Depth: 38 ft Area: 134 ac. Primary Fishery: BNT (S), SPK (S), SMB Access: Carry in access off Mount Blue Rd. Notes: No developed launch. Map: Delorme atlas map 19 section B-3 & 4

Sandy Pond Embden, Somerset Cty SPECIAL REGULATIONS APPLY Max Depth: 41 ft Area: 107 ac. Primary Fishery: BNT (S), BKT (S), SMB Access: Carry in access from Fahi Pond Rd. Notes: No developed launch. Map: Delorme atlas map 20 section A-3 Smith Pond Brighton Plt, Somerset Cty SPECIAL REGULATIONS APPLY Max Depth: 32 ft Area: 160 ac. Primary Fishery: BNT (S), BKT (S) Access: Trailered boat access via gravel road off Rte 151. Notes: Unimproved launch. Map: Delorme atlas map 31 section D-1

Staples Pond Temple, Franklin Cty

SPECIAL REGULATIONS APPLY Max Depth: 44 ft Area: 64 ac. Primary Fishery: BNT (S) Access: Carry in access on Staples Rd. Notes: Unimproved launch. Map: Delorme atlas map 19 section C-5

Webb Lake Weld, Franklin Cty SPECIAL REGULATIONS APPLY

Max Depth: 42 ft Area: 2,146 ac. Primary Fishery: BNT (S), BKT (S), SMB Access: Trailered boat access from Mt. Blue State Park. Notes: Improved launch. Map: Delorme atlas map 19 section C-2

Wesserunsett Lake Madison, Somerset Cty SPECIAL REGULATIONS APPLY Max Depth: 22 ft Area: 1,446 ac. Primary Fishery: BNT (S) BKT (S) SMB LMB

Primary Fishery: BNT (S), BKT (S), SMB, LMB Access: Trailered boat access off E. Madison Rd. Notes: Improved launch. Map: Delorme atlas map 20 section A & B-5

LAKE TROUT (TOGUE) FISHING

Clearwater Pond Industry, Franklin Cty SPECIAL REGULATIONS APPLY Max Depth: 129 ft Area: 751 ac. Primary Fishery: LKT (W), BKT (S&W), LLS (S), SMB Access: Trailered boat access on Rte 43. Notes: Improved launch. Map: Delorme atlas map 20 section C-1 & 2

Embden Pond Embden, Somerset Cty SPECIAL REGULATIONS APPLY Max Depth: 180 ft Area: 1,568 ac. Primary Fishery: LKT (W), LLS (S&W), BKT (S), SMB Access: Trailered boat access on Mill Rd. off Embden Pond Rd. Notes: Improved launch. Map: Delorme atlas map 30 section A-3

Jim Pond Jim Pond Twp, Franklin Cty Primary Fishery: LKT (W), BKT (S&W), LLS (W) SEE LISTING ON PAGE 18

Lincoln Pond Parkertown Twp, Oxford Cty SPECIAL REGULATIONS APPLY Max Depth: 95 ft Area: 340 ac. Primary Fishery: LKT (W), BKT (S) Access: Carry in access on Big Buck Mtn Rd. off Alca Rd. Notes: 4WD vehicles only. Map: Delorme atlas map 28 section D-1 Page 19 Porter Lake New Vineyard, Franklin Cty Primary Fishery: LKT (W), BKT (S), LLS (S) SEE LISTING ON PAGE 18

Richardson Lakes Richardsontown

Twp, Oxford Cty Primary Fishery: LKT (W), LLS (W) BKT (S&W) SEE LISTING ON PAGE 19 (LEFT)

Spencer Lake Hobbstown, Somerset Cty Primary Fishery: LKT (W), LLS (S), BKT (W) SEE LISTING ON PAGE 19 (LEFT)

Spring Lake T3 R4 BKP WKR, Somerset Cty

SPECIAL REGULATIONS APPLY Max Depth: 78 ft Area: 762 ac. Primary Fishery: LKT (W), BKT (S) Access: Trailered boat access on Spring Lake Rd. Notes: Improved launch. Map: Delorme atlas map 29 section B-4

Varnum Pond Temple, Franklin Cty Primary Fishery: LKT (W), LLS (S), BKT (S) SEE LISTING ON PAGE 19 (LEFT)

Wilson Pond Wilton, Franklin Cty SPECIAL REGULATIONS APPLY Max Depth: 88 ft Area: 563 ac. Primary Fishery: LKT (W), LLS (S&W), BKT (S&W) Access: Trailered boat access off Pond Rd. and carry in access on Rte 2. Notes: Improved launch off Pond Rd. Unimproved launch at Rte 2. Map: Delorme atlas map 19 section D-4 & 5

THE MAINE FISHING GUIDE



Wondering where to go fishing for a certain species? Try our Google Farth Fishing Guidel

www.mefishwildlife.com

BASS FISHING

Clearwater Pond Industry, Franklin Cty SPECIAL REGULATIONS APPLY Max Depth: 129 ft Area: 751 ac. Primary Fishery: SMB, LKT (W), LLS (S), BKT (S&W) Access: Trailered boat access on Rte 43. Notes: Improved launch. Map: Delorme atlas map 20 section C-1 & 2

Crowell Pond New Sharon, Franklin Cty SPECIAL REGULATIONS APPLY Max Depth: 11 ft Area: 211 ac. Primary Fishery: LMB, BKT (S) Access: Carry in access on Rte 41. Notes: Unimproved launch. Map: Delorme atlas map 20 section D-2

Embden Pond Embden, Somerset Cty Primary Fishery: SMB, LKT (W), LLS (S&W), BKT (S) SEE LISTING ON PAGE 19

Mount Blue Pond Avon, Franklin Cty Primary Fishery: SMB, BNT (S), SPK (S) SEE LISTING ON PAGE 19

Moxie Pond East Moxie Twp, Somerset Cty SPECIAL REGULATIONS APPLY Max Depth: 51 ft Area: 2,370 ac. Primary Fishery: SMB. LLS (S&W), BKT (S&W) Access: Trailered boat access on Indian Pond Rd. Notes: Improved launch.

Map: Delorme atlas map 40 section E-4



Jessica and Bob Stratton, with the smallmouth bass Jessica reeled in. Photo courtesy: Cathy Stratton

Norcross Pond Chesterville, Franklin Cty SPECIAL REGULATIONS APPLY Max Depth: 24 ft Area: 122 ac. Primary Fishery: LMB, BKT (S) Access: Trailered boat access on Ridge Rd. Notes: Improved launch. Map: Delorme atlas map 20 section E-1

North Pond Chesterville, Franklin Cty SPECIAL REGULATIONS APPLY Max Depth: 23 ft Area: 170 ac. Primary Fishery: LMB Access: Carry in access via gravel road off Borough Rd. Notes: No developed launch. Map: Delorme atlas map 20 section E-1

Wentworth Pond Solon, Somerset Cty SPECIAL REGULATIONS APPLY Max Depth: 48 ft Area: 213 ac. Primary Fishery: SMB, SPK (S), BKT (S) Access: Carry in access on Ironbound Pond Rd. Notes: Unimproved launch. Map: Delorme atlas map 20 section A & B-5

Wesserunsett Lake Madison, Somerset Cty Primary Fishery: SMB, LMB, BNT (S), BKT (S) SEE LISTING ON PAGE 19

Wyman Lake Moscow, Somerset Cty Primary Fishery: SMB, LLS (S&W), BKT (S&W), SPK (S) SEE LISTING ON PAGE 19

RIVERS / STREAMS / BROOKS

Alder Brook Perkins Twp., Franklin Cty Primary Fishery: BKT (W) Access: Walk in access on Alder Brook Rd. Map: Delorme atlas map 19 section C-3 & 4

Austin Stream Bingham, Somerset Cty SPECIAL REGULATIONS APPLY Primary Fishery: BKT (W), RBT (W)

Access: Walk in access. Map: Delorme atlas map 30 section C-4

Carrabassett River Anson. Somerset Ctv (Carrabassett Valley to Anson) SPECIAL REGULATIONS APPLY Primary Fishery: RBT (S), BKT (S&W) Access: Walk in access off Rte 27 and Rte 146. Notes: Parts (Kingfield) are Youth Only fishing. Map: Delorme atlas map 20 section A -3

Dead River The Forks Plt, Somerset Cty (From T03 R04 BKP WKR to The Forks Plt.) SPECIAL REGULATIONS APPLY Primary Fishery: BKT (S&W), LLS (S&W) Access: Walk in access. Map: Delorme atlas map 40 section E-2



Kennebec River Bingham, Somerset Cty (Moxie Gore to Skowhegan) SPECIAL REGULATIONS APPLY Primary Fishery: BKT (S&W), RBT (W), BNT (S&W), LLS (W), SMB Access: Rte 201 and Rte 201A (Solon), Madison St. (Anson), and Rte 201A (Norridgewock). Notes: Improved launches. Trailered boat access. Parts are Youth Only fishing. Map: Delorme atlas map 30 section D & E-4

Kennebago River Rangeley, Franklin Cty (Stetsontown Twp to Rangeley) SPECIAL REGULATIONS APPLY Primary Fishery: BKT (W), LLS (W) Access: Walk in access. Carry in access on Boy Scout Rd. Map: Delorme atlas map 28 section D-3

Orbeton Stream Madrid, Franklin Cty Primary Fishery: BNT (W), BKT (W) Access: Walk in access. Map: Delorme atlas map 18 section A & B-2

Phelps Brook Byron, Oxford Cty Primary Fishery: BKT (W) Access: Walk in access off Garland Pond Rd. Map: Delorme atlas map 18 section C-4

Rapid River Upton, Oxford Cty SPECIAL REGULATIONS APPLY Primary Fishery: BKT (W), LLS (W), SMB Access: Walk in access. Map: Delorme atlas map 18 section B-1

Sandy River Phillips, Franklin Cty (Sandy River Plt to Norridgewock) SPECIAL REGULATIONS APPLY Primary Fishery: BKT (S&W), BNT (S), SMB Access: Walk in access. Map: Delorme atlas map 19 section B-4 & 5

Swift River Byron, Oxford Cty (Byron to Rumford) SPECIAL REGULATIONS APPLY Primary Fishery: RBT (S), BNT (S), BKT (S&W) Access: Walk in access. Map: Delorme atlas map 18 section C & D-5

Wilson Stream Wilton, Franklin Cty SPECIAL REGULATIONS APPLY Primary Fishery: BKT (S&W) Access: Main St. Map: Delorme atlas map 19 section D-4

YOUTH FISHING WATERS

Carrabassett River Kingfield, Franklin Cty SPECIAL REGULATIONS APPLY Primary Fishery: BKT (S&W), RBT (S) Access: Walk in access. Map: Delorme atlas map 29 section D & E-5

Hights Pond Skowhegan, Somerset Cty SPECIAL REGULATIONS APPLY Max Depth: 12 ft Area: 1 ac. Primary Fishery: BKT (S) Access: Walk in access off Maple St. Map: Delorme atlas map 21 section B-1

Kennebec River Bingham, Somerset Cty SPECIAL REGULATIONS APPLY Primary Fishery: BKT (W), LLS (W), RBT (W), SMB Access: Trailered boat access off Lander Ave. and River St. Map: Delorme atlas map 30 section D-4

Magalloway River Lincoln Plt., Oxford Cty SPECIAL REGULATIONS APPLY Primary Fishery: BKT (W), LLS (W) Access: Walk in access. Map: Delorme atlas map 17 section A-5

Mill Pond Industry, Franklin Cty SPECIAL REGULATIONS APPLY Max Depth: 10 ft Area: 1 ac. Primary Fishery: BKT (S) Access: Walk in access on Clearwater Rd. Notes: on Muddy Brook. Map: Delorme atlas map 20 section C-2

Mill Stream Embden, Somerset Cty SPECIAL REGULATIONS APPLY Primary Fishery: BKT (S) Access: Walk in access. Map: Delorme atlas map 20 section A–3 & 4

Pinnacle Pond Kingfield, Franklin Cty SPECIAL REGULATIONS APPLY Max Depth: 42 ft Area: 4 ac. Primary Fishery: BKT (S) Access: Walk in access from W. Kingfield Rd. Map: Delorme atlas map 29 section E-5

Tibbetts Pond Concord Twp, Somerset Cty SPECIAL REGULATIONS APPLY Max Depth: 28 ft Area: 6 ac. Primary Fishery: BKT (S) Access: Carry in access on Rte 16. Notes: Unimproved launch. Map: Delorme atlas map 30 section D-4

Toothaker Pond Phillips, Franklin Cty SPECIAL REGULATIONS APPLY Max Depth: 20 ft Area: 30 ac. Primary Fishery: BKT (S) Access: Carry in access on Toothaker Pond Rd. Notes: No developed launch. Youth only solely for ice fishing. Map: Delorme atlas map 19 section A-3



MOOSEHEAD REGION Region E

If you are in search of native or wild brook trout, then the Moosehead Lake Region is the place to be. There are hundreds of lakes, ponds, and streams that support self-sustaining brook trout populations and many have never been stocked. The Moosehead Lake Region is situated in northwestern Maine in the largely undeveloped North Woods. Anglers can enjoy the unique experience of fishing in remote areas for brook trout, salmon, and lake trout. The centerpiece of the region is Maine's largest lake: Moosehead Lake, which at 40 miles long, offers a big lake fishing experience. If you're looking for a moving-water experience, there are numerous large rivers that provide great fishing for wild brook trout and salmon, including some year-round opportunities and nearly every beaver bog and small stream contains native brook trout. —Tim Obrey, Regional Fisheries Biologist

BROOK TROUT FISHING

Allagash Lake T8 R14 WELS, Piscataquis Cty SPECIAL REGULATIONS APPLY Max Depth: 89 ft Area: 4,260 ac. Primary Fishery: BKT (W), LKT (W), LWF (W) Access: Carry in via camp sites or via Allagash Stream. Notes: No developed launch. Map: Delorme atlas map 55 section C & D-3

Big Wood Pond Jackman, Somerset Cty SPECIAL REGULATIONS APPLY Max Depth: 72 ft Area: 2,150 ac. Primary Fishery: BKT (S), LLS (S), SPK (S) Access: Trailered boat access on Mill Rd.

Notes: Improved launch. Map: Delorme atlas map 39 section C-4

Canada Falls Lake T2 R4 NBKP,

Somerset Cty SPECIAL REGULATIONS APPLY Max Depth: 24 ft Area: 2,627 ac. Primary Fishery: BKT (W) Access: Trailered boat access on Canada Falls Rd. Notes: Improved launch. Map: Delorme atlas map 48 section D-2

Chamberlain Lake T6 R11 WELS,

Piscataquis Cty SPECIAL REGULATIONS APPLY Max Depth: 154 ft Area: 11,084 ac. Primary Fishery: BKT (W), LKT (W), LWF (W) Access: Trailered boat access on Telos Rd. Boat up to Chamberlain Lake. Notes: Improved launch. Map: Delorme atlas map 56 section E-1 & 2

Long Pond Long Pond Twp, Somerset Cty SPECIAL REGULATIONS APPLY Max Depth: 44 ft Area: 3,053 ac. Primary Fishery: BKT (S&W), LLS (S&W) Access: Carry in access off Rte 6. Notes: No developed launch. Map: Delorme atlas map 40 section B-1 & 2

Moosehead Lake Greenville, Piscataquis Cty SPECIAL REGULATIONS APPLY Max Depth: 246 ft Area: 74,890 ac. Primary Fishery: BKT (W), LLS (S&W), LKT (W) Access: Trailered boat access on Lily Bay Rd.(Greevnille), Rte 6 (Greenville and Rockwood), Seboomook Dam Rd. (Seboomook), Ross Farm Rd. (Northeast Carry), and in Lily Bay State Park (Greenville). Carry in boat access on Northeast Carry Rd. (Northeast Carry), Hardwood Valley Rd. (Spencer Bay Twp), and in Lily Bay State Park (Greenville). Notes: Improved launches. Unimproved launches. Map: Delorme atlas map 41 and map 49

Rainbow Lake T2 R11 WELS,

Piscataquis Cty SPECIAL REGULATIONS APPLY Max Depth: 130 ft Area: 1,664 ac. Primary Fishery: BKT (W), BBC (W) Access: Walk in access via Appalachian Trail. Notes: No developed launch. No ATV access. Map: Delorme atlas map 50 section E-3

Rum Pond Greenville, Piscataquis Cty SPECIAL REGULATIONS APPLY

Max Depth: 77 ft Area: 245 ac. Primary Fishery: BKT (W) Access: Carry in access via gravel road off K I Rd. Notes: Unimproved launches. Map: Delorme atlas map 41 section D-4

Salmon Pond T4 R13 WELS,

Piscataquis Cty SPECIAL REGULATIONS APPLY Max Depth: 26 ft Area: 107 ac. Primary Fishery: BKT (S) Access: Carry in access via gravel road off Salmon Pond Rd. Notes: Unimproved launch. Map: Delorme atlas map 49 section C-4



Seboomook Lake Seboomook Twp, Somerset Cty SPECIAL REGULATIONS APPLY Max Depth: 48 ft Area: 6,448 ac. Primary Fishery: BKT (W) Access: Trailered boat launches on Seboomook Dam Rd. and Seboomook Rd. Notes: Improved launches. Map: Delorme atlas map 48 section C-4 & 5

Secret Pond Greenville, Piscataquis Cty SPECIAL REGULATIONS APPLY Max Depth: 33 ft Area: 14 ac. Primary Fishery: BKT (W) Access: Walk in access via gravel road off K I Rd. Map: Delorme atlas map 41 section D-3

LANDLOCKED SALMON FISHING

Attean Lake Attean Twp., Somerset Cty SPECIAL REGULATIONS APPLY Max Depth: 55 ft Area: 2,745 ac. Primary Fishery: LLS (S), BKT (S) Access: Trailered boat access on Attean Rd. Notes: Improved launch. Map: Delorme atlas map 39 section C-4

Chesuncook Lake & Caribou Lake

T3 R12 WELS, Piscataquis Cty SPECIAL REGULATIONS APPLY Max Depth: 150 ft Area: 26,200 ac. Primary Fishery: LLS (W), BKT (W) Access: Trailered boat access on Chesuncook Lake Rd. (Chesuncook Lake) and Guy Allen Rd. (Umbazooksus Stream). Carry in access on Golden Rd. (Caribou Lake).

Notes: Improved launches on Chesuncook Lake Rd. and Guy Allen Rd. and unimproved launch on Golden Rd.

Map: Delorme atlas map 49 and map 50

First Roach Pond Frenchtown,

Piscataquis Cty SPECIAL REGULATIONS APPLY Max Depth: 123 ft Area: 3,270 ac. Primary Fishery: LLS (S&W), LKT (W), BKT (S&W) Access: Trailered boat access on Lily Bay Rd. Carry in access on Frenchtown Rd. Notes: Improved launch on Lily Bay Rd. and unimproved launch on Frenchtown Rd. Map: Delorme atlas map 41 section B-5

Harrington Lake T3 R11 WELS,

Piscataquis Cty SPECIAL REGULATIONS APPLY Max Depth: 134 ft Area: 1,332 ac. Primary Fishery: LLS (W), LKT (W), BKT (W) Access: Trailered boat access on Telos Rd. Notes: Improved launch.

Map: Delorme atlas map 50 section C-2 & 3

Indian Pond Sapling Twp, Somerset Cty SPECIAL REGULATIONS APPLY Max Depth: 118 ft Area: 3,746 ac. Primary Fishery: LLS (S&W), BKT (W), LKT (W), SMB

Access: Trailered boat access on Indian Pond Rd. and Burnham Pond Rd. Carry in access on VIP Rd. Notes: Improved launches on Indian Pond Rd. and Burnham Rd. and unimproved launch on VIP Rd. Map: Delorme atlas map 40 section C-5

Kingsbury Pond Kingsbury Plt,

Piscataquis Cty SPECIAL REGULATIONS APPLY Max Depth: 62 ft Area: 390 ac. Primary Fishery: LLS (S&W), SPK (S), BKT (S) Access: Trailered boat access on Rte 16. Notes: Improved launch. Map: Delorme atlas map 31 section C-1 & 2

Lobster Lake Lobster Twp Piscataquis Cty

SPECIAL REGULATIONS APPLY Max Depth: 106 ft Area: 3,475 ac. Primary Fishery: LLS (W), LKT (W), BKT (W) Access: Trailered boat access on Lobster Trip Rd., boat up stream to lake. Notes: Improved launch. Map: Delorme atlas map 49 section D-3

Lower Wilson Pond Greenville,

Piscataquis Cty SPECIAL REGULATIONS APPLY Max Depth: 106 ft Area: 1,380 ac. Primary Fishery: LLS (S&W), LKT (W), BKT (W) Access: Trailered boat launches on North Shore Rd. and Wilson Pond Rd. Notes: Improved launches. Map: Delorme atlas map 55 section C & D-3

Moosehead Lake Greenville, Piscataquis Cty Primary Fishery: LLS (S&W), LKT (W), BKT (W) SEE LISTING ON PAGE 22

Sebec Lake Dover-Foxcroft, Piscataquis Cty

SPECIAL REGULATIONS APPLY Max Depth: 155 ft Area: 6,803 ac. Primary Fishery: LLS (W), LKT (S), SMB Access: Trailered boat access on Sebec Village Rd. and Greely's Landing Rd. Notes: Improved launches. Map: Delorme atlas map 32 section A-1 & 2

SPLAKE FISHING

Ragged Lake T2 R13 WELS, Piscataquis Cty SPECIAL REGULATIONS APPLY Max Depth: 54 ft Area: 2,712 ac. Primary Fishery: BKT (W), SPK (S), LLS (W) Access: Trailered boat access on Sias Hill Rd. Notes: Improved launch. Map: Delorme atlas map 49 section D & E-5

BROWN/RAINBOW TROUT FISHING

Center Pond Sangerville, Piscataquis Cty SPECIAL REGULATIONS APPLY Max Depth: 19 ft Area: 403 ac. Primary Fishery: BNT (S), BKT (S) Access: Trailered boat access off Silver Mills Rd. Notes: Improved launch. Map: Delorme atlas map 32 section C-1

LAKE TROUT (TOGUE) FISHING

Allagash Lake T8 R14 WELS,

Piscataquis Cty Primary Fishery: LKT (W), BKT (W), LWF (W) SEE LISTING ON PAGE 22

Chamberlain Lake T6 R11 WELS,

Piscataquis Cty Primary Fishery: LKT (W), BKT (W), LWF (W) SEE LISTING ON PAGE 22

First Roach Pond Frenchtown,

Piscataquis Cty Primary Fishery: LKT (W), LLS (S&W), BKT (S&W) SEE LISTING ON PAGE 22

Harrington Lake T3 R11 WELS,

Piscataquis Cty Primary Fishery: LKT (W), LLS (W), BKT (W) SEE LISTING ON PAGE 23 (LEFT)

Lobster Lake Lobster Twp, Piscataquis Cty Primary Fishery: LKT (W), LLS (W), BKT (W) SEE LISTING ON PAGE 23 (LEFT)

Lower Wilson Pond Greenville,

Piscataquis Cty Primary Fishery: LKT (W), LLS (S&W), BKT (W) SEE LISTING ON PAGE 23 (LEFT)

Moosehead Lake Greenville, Piscataquis Cty Primary Fishery: LKT (W), LLS (S&W), BKT (W) SEE LISTING ON PAGE 23 (LEFT)

Nahmakanta Lake T1 R11 WELS, Piscataquis Cty SPECIAL REGULATIONS APPLY

SPECIAL REGULATIONS APPLY Max Depth: 110 ft Area: 1,024ac. Primary Fishery: LKT (W), BKT (W), LLS (W) Access: Carry in access on AT trail off Nahmakanta Stream Rd. Notes: Unimproved launch. Map: Delorme atlas map 50 section E-3 Sebec Lake Dover-Foxcroft, Piscataquis Cty Primary Fishery: LKT (S), LLS (W), SMB SEE LISTING ON PAGE 23 (LEFT)

BASS FISHING

Brann's Mill Pond Dover-Foxcroft,

Piscataquis Cty SPECIAL REGULATIONS APPLY Max Depth: 15 ft Area: 271 ac. Primary Fishery: SMB, LMB, BKT (S) Access: Trailered boat access off Rte 23. Notes: Improved launch. Map: Delorme atlas map 32 section C-2 & 3

First Buttermilk Pond Bowerbank Twp,

Piscataquis Cty SPECIAL REGULATIONS APPLY Max Depth: 119 ft Area: 384 ac. Primary Fishery: SMB, LLS (W), BKT (W), LKT (W) Access: Walk in access from Ledge Cut Rd. Notes: No developed launch. Map: Delorme atlas map 32 section A-1

Indian Pond Sapling Twp, Somerset Cty Primary Fishery: SMB, LLS (S&W), BKT (W), LKT (W)

SEE LISTING ON PAGE 23 (LEFT)

Manhanock Pond Sangerville Twp.,

Piscataquis Cty SPECIAL REGULATIONS APPLY Max Depth: 36 ft Area: 595 ac. Primary Fishery: SMB, LMB, BKT (S&W) Access: Trailered boat access off Rte 23. Notes: Improved launch. Map: Delorme atlas map 31 section C-5

Sebec Lake Dover-Foxcroft, Piscataquis Cty Primary Fishery: SMB, LLS (W), LKT (S) SEE LISTING ON PAGE 23 (LEFT)

RIVERS / STREAMS / BROOKS

Caucomogmoc Stream T6 R14 WELS,

Piscataquis Cty SPECIAL REGULATIONS APPLY Primary Fishery: LLS (W), BKT (W) Access: Walk in access. Map: Delorme atlas map 55 section E-3

East Outlet, Moosehead Lake Sapling

Twp, Piscataquis Cty SPECIAL REGULATIONS APPLY Primary Fishery: LLS (S&W), BKT (S&W) Access: Walk in access. Map: Delorme atlas map 41 section C-1

Moose River T1 R1 NBKP, Somerset Cty (Brassua Lake to Moosehead Lake) SPECIAL REGULATIONS APPLY Primary Fishery: LLS (S&W), BKT (W), LKT (W) Access: Walk in access. Map: Delorme atlas map 40 section A & B-5

Penobscot River, North Branch

Comstock Twp, Somerset Cty SPECIAL REGULATIONS APPLY Primary Fishery: BKT (W) Access: Walk in access. Map: Delorme atlas map 48 section C-2

Penobscot River, South Branch

Hammond Twp, Somerset Cty SPECIAL REGULATIONS APPLY Primary Fishery: LLS (W), BKT (W) Access: Walk in access. Map: Delorme atlas map 48 section D-1

Penobscot River, West Branch T4 R14

WELS, Piscataquis Cty SPECIAL REGULATIONS APPLY Primary Fishery: LLS (W), BKT (W) Access: Walk in access. Map: Delorme atlas map 49 section B-4

Piscataquis River Blanchard Twp,

Pisctaquis Cty SPECIAL REGULATIONS APPLY Primary Fishery: BKT (S) Access: Walk in access. Map: Delorme atlas map 31 section A & B-3

Roach River Spencer Bay Twp,

Piscataquis Cty SPECIAL REGULATIONS APPLY Primary Fishery: LLS (W), BKT (W) Access: Walk in access. Map: Delorme atlas map 41 section A-3 & 4

Sebec River Sebec Twp, Pisctaquis Cty SPECIAL REGULATIONS APPLY Primary Fishery: LLS (W), BKT (S), SMB Access: Walk in access. Map: Delorme atlas map 32 section A-4

Upper Moose River Jackman, Somerset Cty

(north of Jackman) SPECIAL REGULATIONS APPLY Primary Fishery: BKT (W) Access: Walk in access. Map: Delorme atlas map 39 section B-4

YOUTH FISHING WATERS


Drummond Pond Abbott, Piscataquis Cty SPECIAL REGULATIONS APPLY Max Depth: 11 ft Area: 2 ac. Primary Fishery: BKT (S) Access: Walk in access. Notes: Youth Only solely during winter. Multiple youth events held here annually. Map: Delorme atlas map 31 section B-4

Gravel Pit Pond Greenville, Piscataquis Cty

SPECIAL REGULATIONS APPLY Max Depth: 11 ft Area: 3 ac. Primary Fishery: BKT (S) Access: Walk in access Notes: Not youth only but handicap accessible with multiple youth events held here annually. Map: Delorme atlas map 41 section D-2

Kiwanis Park Pond Dover-Foxcroft,

Piscataquis Cty SPECIAL REGULATIONS APPLY Max Depth: 4 ft Area: 1 ac. Primary Fishery: BKT (S) Access: Walk in access. Notes: Not youth only but handicap accessible with multiple youth events held here annually. Map: Delorme atlas map 32 section B-1



Preston & Maesea Estabrook display a nice smallmouth bass. Photo courtesy: Karen Estabrook

Page 24

PENOBSCOT REGION Region F

From the highlands and trout ponds of Baxter State Park to the lowlands and bass fisheries of the lower Penobscot River, the Penobscot Region is probably the most diverse in the state in terms of both land terrain and fisheries. The region offers a myriad of opportunity for high quality landlocked salmon, lake trout, brook trout and smallmouth bass fisheries in a stunningly beautiful setting in a variety of lakes, ponds, rivers and streams throughout the north central section of the State of Maine. —Gordon Kramer, Regional Fisheries Biologist

BROOK TROUT FISHING

3rd Debsconeag Lake T1 R10 WELS, Piscataquis Cty SPECIAL REGULATIONS APPLY Max Depth: 162 ft Area: 1,011 ac. Primary Fishery: BKT (W), LKT (W) Access: Carry in access via walking trail off gravel road onto 4th Debsconeag Lake, then boat over to 3rd Debsconeag. By plane. Notes: Unimproved launch. Map: Delorme atlas map 50 section E-4

B Pond TB R11 WELS, Piscataquis Cty SPECIAL REGULATIONS APPLY Max Depth: 34 ft Area: 644 ac. Primary Fishery: BKT (W) Access: Carry in access on B Pond Rd. Notes: Unimproved launch. Map: Delorme atlas map 42 section C-3

Billfish Pond T6R9 WELS, Piscataquis Cty

SPECIAL REGULATIONS APPLY Max Depth: 84 ft Area: 70 ac. Primary Fishery: BKT (S) Access: Walk in access on 3 mile walking trail off Baxter State Park Rd. Map: Delorme atlas map 51 section A-1 & 2

Celia Pond T3R10 WELS, Piscataquis Cty

SPECIAL REGULATIONS APPLY Max Depth: 17 ft Area: 8 ac. Primary Fishery: BKT (S) Access: Walk in access on 1 mile walking trail from west side of Kidney Pond. Notes: Canoes rented at Kidney Pd. Map: Delorme atlas map 50 section D-4

Daicey Pond T3R10 WELS, Piscataquis Cty

SPECIAL REGULATIONS APPLY Max Depth: 26 ft Area: 38 ac. Primary Fishery: BKT (W) Access: Walk in from Daicey Pd. campground. Notes: Canoes for rent at Ranger Station. Map: Delorme atlas map 50 section D-4

Frost Pond T6R9 WELS, Piscataquis Cty SPECIAL REGULATIONS APPLY

Max Depth: 32 ft Area: 37 ac. Primary Fishery: BKT (S) Access: Walk in access on Frost Pond Trail off Park Tote Rd. Map: Delorme atlas map 57 section E-1

Ireland Pond T7R8 WELS, Penobscot Cty SPECIAL REGULATIONS APPLY Max Depth: 35 ft Area: 30 ac. Primary Fishery: BKT (S)

Primary Fishery: BKT (S) Access: Carry in access via gravel road off Huber Rd. Notes: No developed launch. Map: Delorme atlas map 57 section D-2

Kidney Pond T3R10 WELS, Piscataquis Cty SPECIAL REGULATIONS APPLY Max Depth: 33 ft Area: 96 ac. Primary Fishery: BKT (W) Access: Walk in access at Kidney Pond Campground. Notes: Canoe rentals. Map: Delorme atlas map 50 section D-4

Matagamon Lake T6 R8 WELS, Penobscot Cty

SPECIAL REGULATIONS APPLY Max Depth: 95 ft Area: 4,165 ac. Primary Fishery: BKT (W), LLS (W), LKT (S) Access: Carry in access on Grand Lake Rd. Notes: Unimproved launch. Map: Delorme atlas map 51 section A-2

Sourdnahunk Lake T4 R10 WELS, Piscataquis Cty

SPECIAL REGULATIONS APPLY Max Depth: 46 ft Area: 1,394 ac. Primary Fishery: BKT (W) Access: Carry in access on Park Tote Rd. or trailered boat access on gravel road off East Rd. Notes: Unimproved launch on Park Tote Rd, Improved launch off East Rd, private land, ask permission first. Map: Delorme atlas map 50 section B-3 & 4

Tomah Lake Forest Twp, Washington Cty SPECIAL REGULATIONS APPLY Max Depth: 46 ft Area: 56 ac. Primary Fishery: BKT (S) Access: Carry in access on gravel road off Forest City Rd. Notes: No developed launch. Map: Delorme atlas map 45 section B-5

Webster Lake T6 R10 WELS, Piscataquis Cty SPECIAL REGULATIONS APPLY Max Depth: 44 ft Area: 531 ac. Primary Fishery: LKT (W), BKT (W) Access: Carry in access off Fish Hawk Rd. Notes: Carry in from campsite. Map: Delorme atlas map 50 section A-3 & 4

LANDLOCKED SALMON FISHING

Cold Stream Pond Enfield, Penobscot Cty SPECIAL REGULATIONS APPLY Max Depth: 112 ft Area: 3,628 ac. Primary Fishery: LLS (S), LKT (W), BKT (S) Access: Trailered boat access on Old Hatchery Rd. off Rte 188. Notes: Improved launch. Map: Delorme atlas map 33 section A & B-5

Deering Lake Weston, Aroostook Cty SPECIAL REGULATIONS APPLY Max Depth: 49 ft Area: 474 ac. Primary Fishery: LLS (S), BKT (S) Access: Carry in access on Rte 1. Notes: Launch from campground. Map: Delorme atlas map 53 section E-3

Duck Lake T4 ND, Hancock Cty SPECIAL REGULATIONS APPLY Max Depth: 88 ft Area: 1,222 ac. Primary Fishery: LLS (S), BKT (S), LKT (W) Access: Carry in access on Nicatous Lake Rd. off Rte 188. Notes: Unimproved launch. Map: Delorme atlas map 34 section C-5

East Grand Lake Danforth, Washington Cty SPECIAL REGULATIONS APPLY Max Depth: 128 ft Area: 16,070 ac. Primary Fishery: LLS (S), LKT (W), BKT (S), SMB Access: Trailered boat access on Greenland Cover Rd. or Mattigan Point Rd. Notes: Improved launches. Map: Delorme atlas map 45 section A-3 & 4



Greg Massey and Bob Giguere proudly displays a 5lb landlocked salmon. Photo courtesy: Greg Massey

Matagamon Lake T6 R8 WELS, Penobscot Cty Primary Fishery: LLS (W), LKT (S), BKT

Primary Fishery: LLS (W), LKT (S), BKT (W) SEE LISTING ON PAGE 25

Millinocket Lake T1 R8 WELS, Penobscot Cty SPECIAL REGULATIONS APPLY Max Depth: 86 ft Area: 8,960 ac.

Primary Fishery: LLS (S), LKT (S) Access: Trailered boat access on Baxter State Park Rd. Notes: Improved launch. Map: Delorme atlas map 43 section A-2

Pemadumbook Chain T1 R9 WELS,

Penobscot Cty SPECIAL REGULATIONS APPLY Max Depth: 101 ft Area: 18,300ac. Primary Fishery: LLS (W), LKT (S) Access: Trailered boat access on Baxter State Park Rd. or Rte 11. Notes: Improved launches. Map: Delorme atlas map 43 section A-1

Pleasant Lake Island Falls, Aroostook Cty

SPECIAL REGULATIONS APPLY Max Depth: 63 ft Area: 11832 ac. Primary Fishery: LLS (S), BKT (S), SMB Access: Trailered boat access on Pond Rd. Notes: Improved launches. Map: Delorme atlas map 52 section B-4 & 5

Schoodic Lake Brownville, Piscataquis Cty SPECIAL REGULATIONS APPLY Max Depth: 188 ft Area: 7,168 ac. Primary Fishery: LLS (S), LKT (W), BKT (S) Access: Carry in access on Knights Landing Rd. or trailered boat access on Lakeview Rd. Notes: Unimproved launch on Knights Landing Rd, Improved launch on Lakeview Rd. Map: Delorme atlas map 42 section E-5

Scraggly lake T7R8 WELS, Penobscot Cty

SPECIAL REGULATIONS APPLY Max Depth: 70 ft Area: 842 ac. Primary Fishery: LLS (W), BKT (W) Access: Trailered boat access on Scraggly Lake Rd. Notes: Improved launches. Map: Delorme atlas map 57 section E-2 & 3

Upper Cold Stream Pond Lincoln, Penobscot Cty

SPECIAL REGULATIONS APPLY Max Depth: 32 ft Area: 186 ac. Primary Fishery: LLS (S), BKT (S) Access: Trailered boat access on Stanhope Mill Rd. Notes: Improved launch. Map: Delorme atlas map 34 section A-1

West Lake T3 ND, Hancock Cty SPECIAL REGULATIONS APPLY Max Depth: 70 ft Area: 1,344 ac. Primary Fishery: LLS (S), BKT (S) Access: Trailered boat access on Basin Rd. Notes: Improved launch. Map: Delorme atlas map 34 section C-4

SPLAKE FISHING

Cedar Lake T3 R9 NWP, Penobscot Cty Max Depth: 24 ft Area: 685 ac. Primary Fishery: SPK (S), LLS (S) Access: Trailered boat access on Fire Rd 2. Notes: Improved launch. Map: Delorme atlas map 43 section C-2

Endless Lake T3R9 WELS, Penobscot Cty SPECIAL REGULATIONS APPLY Max Depth: 36 ft Area: 1,499 ac. Primary Fishery: SPK (S), LLS (S), SMB Access: Carry in access on Hardy Brook Rd. Notes: Unimproved launch. Map: Delorme atlas map 43 section D-2

Lower Togue Pond T2 R9 WELS, Piscataquis Cty

SPECIAL REGULATIONS APPLY Max Depth: 53 ft Area: 384 ac. Primary Fishery: SPK (S), LLS (W), BKT (W) Access: Carry in access on Baxter Park Rd. Notes: No developed launch. Map: Delorme atlas map 51 section E-1

Nicatous Lake T40 MD WELS, Hancock Cty

Max Depth: 56 ft Area: 5,165 ac. Primary Fishery: SPK (S), LLS (S) Access: Nicatous Stream Rd. or 32-32-0 Rd. Notes: Improved launches. Trailered boat access. Map: Delorme atlas map 34 section C & D-5

Seboeis Lake T4R9 NWP, Piscataquis Cty SPECIAL REGULATIONS APPLY Max Depth: 69 ft Area: 4,201 ac. Primary Fishery: SPK (S), LLS (S), SMB Access: Trailered boat access on West Seboeis Rd. Notes: Improved launch. Map: Delorme atlas map 43 section D-1

LAKE TROUT (TOGUE) FISHING

1st Debsconeag Lake T2 R10 WELS, Piscataquis Cty SPECIAL REGULATIONS APPLY Max Depth: 140 ft Area: 320 ac. Primary Fishery: LKT (W), LLS (W) Access: Trailered boat access via gravel road off Debsconeag Rd. Notes: Improved launch into Debsconeag Deadwater and boat over to 1st Debsconeag Lake. Map: Delorme atlas map 50 section E-5

3rd Debsconeag Lake T1 R10 WELS, Piscataquis Cty

Primary Fishery: LKT (W), BKT (W) SEE LISTING ON PAGE 25 Cold Stream Pond Enfield, Penobscot Cty Primary Fishery: LKT (W), LLS (S), BKT (S) SEE LISTING ON PAGE 25

East Grand Lake Danforth, Washington Cty Primary Fishery: LKT (W), LLS (S), BKT (S), SMB SEE LISTING ON PAGE 26 (LEFT)

Hurd Pond T2R10 WELS, Piscataquis Cty SPECIAL REGULATIONS APPLY Max Depth: 92 ft Area: 640 ac. Primary Fishery: LKT (W), BKT (W) Access: Carry in access on Hurd Pond Rd. Notes: No developed launch. Map: Delorme atlas map 50 section E-4 & 5

Matagamon Lake T6 R8 WELS, Penobscot Cty Primary Fishery: LKT (S), LLS (W), BKT (W) SEE LISTING ON PAGE 25

Millinocket Lake T1 R8 WELS, Penobscot Cty Primary Fishery: LKT (W), LLS (S) SEE LISTING ON PAGE 26 (LEFT)

Pemadumbook Chain T1 R9 WELS, Penobscot Cty Primary Fishery: LKT (S), LLS (W)

Primary Fishery: LKT (S), LLS (W) SEE LISTING ON PAGE 26 (LEFT)

Schoodic Lake Brownville, Piscataquis Cty Primary Fishery: LKT (W), LLS (S), BKT (S) SEE LISTING ON PAGE 26 (LEFT)

BASS FISHING

Caribou, Long, and Egg Ponds Lincoln, Penobscot Cty Max Depth: 46 ft Area: 825 ac. Primary Fishery: SMB Access: Trailered boat access on Sweet Rd. Notes: Improved launch. Map: Delorme atlas map 44 section E-1 & 2

East Branch Lake T3 R9 NWP,

Penobscot Cty SPECIAL REGULATIONS APPLY Max Depth: 23 ft Area: 1,100 ac. Primary Fishery: SMB Access: Trailered boat access on Cedar Lake Rd. Notes: Improved launch. Map: Delorme atlas map 43 section C-3

East Grand Lake Danforth, Washington Cty Primary Fishery: SMB, LLS (S), LKT (W), BKT (S) SEE LISTING ON PAGE 26

Endless Lake T3R9 WELS, Penobscot Cty Primary Fishery: SMB, SPK (S), LLS (S) SEE LISTINGON PAGE 26



Hot Brook Lakes (Upper & Lower)

Danforth, Washington Čty Max Depth: 18 ft & 13 ft Area: 912 ac & 713 ac. Primary Fishery: SMB, WHP, PKL Access: Town landing off SR 169 Map: Delorme atlas map 45 section B-2

Mattanawcook Lincoln, Penobscot Cty Max Depth: 20 ft Area: 832 ac. Primary Fishery: SMB Access: Trailered boat access off Rte 6. Notes: Improved launch. Map: Delorme atlas map 44 section E-1 & 2

Penobscot River Milford, Penobscot Cty SPECIAL REGULATIONS APPLY Primary Fishery: SMB Access: Trailered boat access off Rte 2.

Notes: Milford to Medway. Improved launch. Map: Delorme atlas map 33 section D & E-5

Pleasant Lake Island Falls, Aroostook Cty Primary Fishery: SMB, LLS (S), BKT (S) SEE LISTING ON PAGE 26

Pushaw Lake Old Town, Penobscot Cty Max Depth: 28 ft Area: 5,056 ac. Primary Fishery: SMB Access: Trailered boat access off Pushaw Rd. Notes: Improved launch. Map: Delorme atlas map 33 section E-2

Seboeis Lake T4R9 NWP, Piscataquis Cty Primary Fishery: SMB, SPK (S), LLS (S) SEE LISTING ON PAGE 26

Spednik Lake Vanceboro, Washington Cty SPECIAL REGULATIONS APPLY Max Depth: 54 ft Area: 17,219 ac. Primary Fishery: SMB Access: Trailered boat access on Castle Rd. & Vanceboro Rd. Notes: Improved launch. Map: Delorme atlas map 46 section B-2

RIVERS / STREAMS / BROOKS

East Branch Penobscot River

Grindstone, Penobscot Cty (Grindstone to T6 R8 WELS) SPECIAL REGULATIONS APPLY Primary Fishery: BKT (W), LLS (W) Access: Walk in access from Rte 11. Map: Delorme atlas map 43 section A-4

Mattawamkeag River Winn, Penobscot Cty

(Winn to Haynesville) SPECIAL REGULATIONS APPLY Primary Fishery: SMB Access: Walk in access from River Rd. or Rte 170. Map: Delorme atlas map 44 section C-3

Nicatous Stream T3 ND, Hancock Cty Primary Fishery: BKT (W), SMB Access: Walk in access from Nicatous Stream Rd. Map: Delorme atlas map 34 section C-4

Passadumkeag River Lowell, Penobscot Cty (Lowell to Passadur) SPECIAL REGULATIONS APPLY Primary Fishery: SMB Access: Walk in access. Map: Delorme atlas map 34 section B & C-1

Piscataquis River Howland, Penobscot Cty (Howland to Milo) SPECIAL REGULATIONS APPLY Primary Fishery: SMB Access: Walk in access. Carry in access on Trestle Rd. Notes: Unimproved launch on Trestle Rd. Map: Delorme atlas map 33 section A-2 & 3

Pleasant River Brownville, Piscataquis Cty

SPECIAL REGULATIONS APPLY Primary Fishery: BKT (S) Access: Walk in access. Map: Delorme atlas map 32 section A-5

Stillwater River Orono, Penobscot Cty

Max Depth: 20 ft Primary Fishery: BKT (S), SMB Access: UMO hand carry at Steam Plant and foot access at Stillwater River Trail Map: Delorme atlas map 23 section A-3

Trout Brook Trout Brook Twp,

Piscataquis Cty (Trout Brook Twp to T5 R10 WELS) Primary Fishery: BKT (W) Access: Walk in access. Map: Delorme atlas map 50 section A-5

Wassataquoik Stream T3 R7 WELS, Penobscot Cty

(T3 R7 WELS to T4 R8 WELS) Primary Fishery: BKT (W) Access: Walk in access. Map: Delorme atlas map 51 section C-3

Webster Brook Trout Brook Twp, Piscataquis Cty (Trout Brook Twp to T6 R10 WELS) SPECIAL REGULATIONS APPLY Primary Fishery: BKT (W) Access: Walk in access. Map: Delorme atlas map 56 section E-4 & 5

West Branch Penobscot River T1 R9 WELS, Penobscot Cty (T1 R9 WELS to T2 R10 WELS) SPECIAL REGULATIONS APPLY Primary Fishery: BKT (W), LLS (W) Access: Walk in access. Carry in access off gravel road off Golden Rd. Notes: Unimproved launch off gravel road off Golden Rd. Map: Delorme atlas map 50 section E-5

YOUTH FISHING WATERS

Burlington Fire Pond Burlington, Penobscot Cty SPECIAL REGULATIONS APPLY Primary Fishery: BKT (S) Access: Walk in on Long Ridge Rd. Map: Delorme atlas map 34 section B-1

Cold Stream Enfield, Penobscot Cty SPECIAL REGULATIONS APPLY Primary Fishery: BKT (S) Access: Walk in access. Map: Delorme atlas map 33 section B-5

Giles Pond Patten, Penobscot Cty SPECIAL REGULATIONS APPLY Max Depth: 69 ft Area: 4,201 ac. Primary Fishery: SPK (S), LLS (S) Access: Walk in access from Rt 11 behind Giles Farm. Map: Delorme atlas map 43 section D-1

Hannington Pond Reed Plt., Aroostook Cty SPECIAL REGULATIONS APPLY Max Depth: 69 ft Area: 4,201 ac. Primary Fishery: SPK (S), LLS (S) Access: Walk in access from the Bancroft Rd. Map: Delorme atlas map 43 section D-1

Jerry Pond Millinocket, Penobscot Cty SPECIAL REGULATIONS APPLY Max Depth: 18 ft Area: 66 ac. Primary Fishery: BKT (S) Access: Carry in access. Notes: Maintained by Millinocket Fin & Feather. Map: Delorme atlas map 43 section A-3

Johnny Mack Brook Orono, Penobscot Cty SPECIAL REGULATIONS APPLY Primary Fishery: BKT (S) Access: Walk in access. Map: Delorme atlas map 33 section E-4

Lincoln Kid's Pond Lincoln, Penobscot Cty SPECIAL REGULATIONS APPLY Primary Fishery: BKT (S) Access: Walk in access at Edwards Family Fishing Park Notes: Maintained by the Town of Lincoln. Map: Delorme atlas map 43 section E-5

Little Round Pond Lincoln, Penobscot Cty

SPECIAL REGULATIONS APPLY Max Depth: 15 ft Area: 75 ac. Primary Fishery: BKT (S) Access: Milt's Way. Notes: Dec. 1 - Apr. 30: Kids Only. Map: Delorme atlas map 34 section A-1

Milo Farm Pond Milo, Piscataquis Cty

SPECIAL REGULATIONS APPLY Primary Fishery: BKT (S) Access: Walk in access. Notes: Also known as Harris Pond. Maintained by Milo Recreation Department. Map: Delorme atlas map 32 section A-5

Pickerel Pond T32 MD, Hancock Cty

SPECIAL REGULATIONS APPLY Max Depth: 24 ft Area: 11 ac. Primary Fishery: BKT (S) Access: Trailered boat access on gravel road off Stud Mill Rd. Notes: Improved launch. Maintained by Maine Youth Fish and Game Association. Map: Delorme atlas map 34 section E-1

Rocky Brook Lincoln, Penobscot Cty SPECIAL REGULATIONS APPLY Primary Fishery: BKT (S) Access: Walk in access. Map: Delorme atlas map 44 section E-1

FISH RIVER LAKES REGION Region G

Northern Maine boasts some of the most robust populations of brook trout in the eastern United States. Anglers visiting here will find excellent fishing for brookies whether they prefer small streams, small ponds, large lakes, or large rivers. One of the most unique features is fishing for trout on large rivers. A good example is the Aroostook River, the namesake for Maine's northernmost County, that flows from the remote woodlands of the North Maine Woods to the farmland of the east. For anglers seeking a trophy salmonid fish, there are several larger lakes, especially on the Fish River Chain of Lakes, that support above average landlocked salmon and lake trout. —Frank Frost, Regional Fisheries Biologist

BROOK TROUT FISHING

Carr Pond T13 R8 WELS, Aroostook Cty SPECIAL REGULATIONS APPLY Max Depth: 72 ft Area: 307 ac. Primary Fishery: BKT (W), LLS (W), LKT (S&W) Access: Carry in access on Fish Lake Rd. Notes: Unimproved launch. Map: Delorme atlas map 63 section C-3

Churchill Lake T9 R12 WELS,

Piscataquis Cty SPECIAL REGULATIONS APPLY Max Depth: 62 ft Area: 3,720 ac. Primary Fishery: BKT (W), LKT (W) Access: Trailered boat access on Churchill Dam Rd. Notes: Improved launch. Map: Delorme atlas map 56 section B-1

Cross Lake Cross Lake Twp, Aroostook Cty SPECIAL REGULATIONS APPLY

Max Depth: 46 ft Area: 2,515 ac. Primary Fishery: BKT (W), LLS (S&W) Access: Trailered boat access on Disy Rd. Notes: Improved launch. Map: Delorme atlas map 68 section D-3

Eagle Lake Eagle Lake, Aroostook Cty SPECIAL REGULATIONS APPLY Max Depth: 136 ft Area: 5,581 ac. Primary Fishery: BKT (W), LLS (S&W), LKT (S&W) Access: Trailered boat access on Lower Main St. Notes: Improved launch. Map: Delorme atlas map 67 section E-5

Fish River Lake T13 R8 WELS,

Aroostook Cty SPECIAL REGULATIONS APPLY Max Depth: 46 ft Area: 2,642 ac. Primary Fishery: BKT (W), LLS (W) Access: Trailered boat access via gravel road off Wilderness Rd. Notes: Unimproved launch. Map: Delorme atlas map 63 section B & C-3



Hunnewell Lake St John Plt., Aroostook Cty

SPECIAL REGULATIONS APPLY Max Depth: 36 ft Area: 64 ac. Primary Fishery: BKT (W) Access: Carry in access off Hunnewell Lake Rd. Notes: Unimproved launch. Map: Delorme atlas map 67 section D-2

Long Lake St. Agatha, Aroostook Cty SPECIAL REGULATIONS APPLY Max Depth: 163 ft Area: 6,000 ac. Primary Fishery: BKT (W), LLS (S&W) Access: Trailered boat access on Route 163, Cleveland Rd., and Bam Brook Rd. Notes: Improved launches. Map: Delorme atlas map 68 section C-4

Square Lake T16R5 WELS, Aroostook Cty SPECIAL REGULATIONS APPLY Max Depth: 122 ft Area: 8,150 ac. Primary Fishery: BKT (W), LLS (S&W) Access: Trailered boat access on Burnt Landing Rd. Notes: Improved launch. Map: Delorme atlas map 68 section E-2

St. Froid Lake Winterville, Aroostook Cty SPECIAL REGULATIONS APPLY Max Depth: 114 ft Area: 2,400 ac. Primary Fishery: BKT (W), LLS (W), LKT (S) Access: Trailered boat access on Red River Rd. and South Shore Rd. Notes: Improved launches. Map: Delorme atlas map 63 section A-4

Ugh Lake T12R14 WELS, Aroostook Cty SPECIAL REGULATIONS APPLY Max Depth: 7 ft Area: 79 ac. Primary Fishery: BKT (S) Access: Carry in access via gravel road off 17 Rd. Notes: No developed launch. Map: Delorme atlas map 61 section D-3

Umsaskis Lake T11 R13 WELS, Aroostook Cty

SPECIAL REGULATIONS APPLY Max Depth: 58 ft Area: 1,222 ac. Primary Fishery: BKT (W), LKT (S&W) Access: Carry in access off Realty Rd. Notes: Unimproved launch. Map: Delorme atlas map 61 section E-5

LANDLOCKED SALMON FISHING

Carr Pond T13 R8 WELS, Aroostook Cty Primary Fishery: LLS (W), LKT (S&W), BKT (W) SEE LISTING ON PAGE 29 (LEFT)

Eagle Lake Eagle Lake, Aroostook Cty Primary Fishery: LLS (S&W), LKT (S&W), BKT (W) SEE LISTING ON PAGE 29 (LEFT)

Fish River Lake T13 R8 WELS,

Aroostook Cty Primary Fishery: LLS (W), LKT (W), BKT (W) SEE LISTING ON PAGE 29 (LEFT)

Long Lake St. Agatha, Aroostook Cty Primary Fishery: LLS (S&W), BKT (W) SEE LISTING ON PAGE 29 (LEFT)

Square Lake T16R5 WELS, Aroostook Cty Primary Fishery: LLS (S&W), BKT (W) SEE LISTING ON PAGE 29 (LEFT)

St. Froid Lake Winterville, Aroostook Cty Primary Fishery: LLS (W), LKT (S), BKT (W) SEE LISTING ON PAGE 29 (LEFT)

SPLAKE FISHING

Scopan Lake Scopan Twp, Aroostook Cty SPECIAL REGULATIONS APPLY Max Depth: 58 ft Area: 5,120 ac. Primary Fishery: BKT (S&W), SPK (S), LLS (S&W) Access: Trailered boat access on Scopan Rd. at Outlet. Notes: Improved launch. Map: Delorme atlas map 58 section A-3 & 4

LAKE TROUT (TOGUE) FISHING

Beau Lake T19R11 WELS, Aroostook Cty SPECIAL REGULATIONS APPLY Max Depth: 180 ft Area: 1,788 ac. Primary Fishery: LKT (S&W), LLS (W), BKT (S&W) Access: Trailered boat access (Quebec side). Carry in access via gravel road off Landry Rd. (US side).

Notes: Border water. Improved launch (Quebec). No developed launch (US). Map: Delorme atlas map 66 section A & B-4 **Big Eagle Lake** T8 R13 WELS, Piscataquis Cty SPECIAL REGULATIONS APPLY Max Depth: 124 ft Area: 9,500 ac. Primary Fishery: LKT (W), BKT (W) Access: Carry in access. Notes: No developed launch. Map: Delorme atlas map 55 section C-5

Eagle Lake Eagle Lake, Aroostook Cty Primary Fishery: LKT (S&W), BKT (W), LLS (S&W)

SEE LISTING ON PAGE 29

Glazier Lake T18R10 WELS, Aroostook Cty SPECIAL REGULATIONS APPLY

Max Depth: 118 ft Area: 1,029 ac. Primary Fishery: LKT (S) Access: Trailered boat access (New Brunswick side). Carry in access on Sowish Lake Rd. and trailered boat access on Connors Cove Rd. (US side). Notes: Border water. Improved launch (New Brunswick). Unimproved and improved launch (US). Map: Delorme atlas map 66 section C-4 & 5

Nickerson Lake New Limerick,

Aroostook Cty SPECIAL REGULATIONS APPLY Max Depth: 107 ft Area: 234 ac. Primary Fishery: LKT (S&W), BKT (S), BNT (S), SMB Access: Trailered boat access on Aspen Ln. Notes: Improved launch. Map: Delorme atlas map 53 section A-2

St. Froid Lake Winterville, Aroostook Cty Primary Fishery: LKT (S), BKT (W), LLS (W) SEE LISTING ON PAGE 29

RIVERS / STREAMS / BROOKS

Aroostook River Fort Fairfield,

Aroostook Cty (For Fairfield to T9 R7 WELS) SPECIAL REGULATIONS APPLY Primary Fishery: BKT (W), LLS (W) Access: Trailered boat access. Notes: Improved launches Map: Delorme atlas map 65 section C-3

Caribou Stream Caribou, Aroostook Cty (Caribou to Woodland) Primary Fishery: BKT (W) Access: Walk in access. Map: Delorme atlas map 65 section B-1

Chimenticook Stream T16 R13 WELS,

Aroostook Cty Primary Fishery: BKT (W) Access: Walk in access. Map: Delorme atlas map 70 section E-5 **Fish River** Fort Kent, Aroostook Cty (Fort Kent to Eagle Lake) SPECIAL REGULATIONS APPLY Primary Fishery: LLS (W) Access: Trailered boat access on Sly Brook Rd. and Town of Fort Kent, Blockhouse. Notes: Improved launches. Map: Delorme atlas map 67 section D-5

Little Black River Allagash, Aroostook Cty SPECIAL REGULATIONS APPLY Primary Fishery: BKT (W) Access: Walk in access. Map: Delorme atlas map 66 section D-3

Mattawamkeag River, West Branch

Moro Plt, Aroostook Cty SPECIAL REGULATIONS APPLY Primary Fishery: BKT (W), LLS (W) Access: Walk in access. Map: Delorme atlas map 52 section A-3

Meduxnekeag River Houlton, Aroostook Cty

SPECIAL REGULATIONS APPLY Primary Fishery: BKT (W), BNT (W) Access: Walk in access via private land. Trailered boat access Town of Houlton. Map: Delorme atlas map 53 section A-4

Pocwok Stream T16 R12 WELS,

Aroostook Cty Primary Fishery: BKT (W) Access: Walk in access. Map: Delorme atlas map 66 section E-1

St. Croix Stream Masardis, Aroostook Cty Primary Fishery: BKT (W) Access: Walk in access. Map: Delorme atlas map 58 section B-2

St. John River Allagash, Aroostook Cty (Hamlin to Big 10 Twp.) SPECIAL REGULATIONS APPLY Primary Fishery: BKT (W), LLS(W), SMB(W) Access: Carry in access. Notes: Unimproved launches. Map: Delorme atlas map 66 section D-4

YOUTH FISHING WATERS

Aroostook River Caribou Aroostook Cty (Sections in Caribou and Fort Fairfield) SPECIAL REGULATIONS APPLY Primary Fishery: BKT (W), LLS(W) Access: Trailered boat access. Notes: Improved launches. Map: Delorme atlas map 65 section B-2

Brown Pond Houlton., Aroostook Cty SPECIAL REGULATIONS APPLY Primary Fishery: BKT (S) Access: Walk in access. Map: Delorme atlas map 53 section A-3

Corbin Pond Grand Isle, Aroostook Cty

SPECIAL REGULATIONS APPLY Primary Fishery: BKT (W) Access: Walk in access. Map: Delorme atlas map 68 section B-5

Daigle Pond Madawaska, Aroostook Cty

SPECIAL REGULATIONS APPLY Primary Fishery: BKT (S) Access: Walk in access. Map: Delorme atlas map 68 section B-4

Mantle Lake Presque Isle., Aroostook Cty SPECIAL REGULATIONS APPLY Primary Fishery: BKT (S) Access: Walk in access. Map: Delorme atlas map 65 section D-1

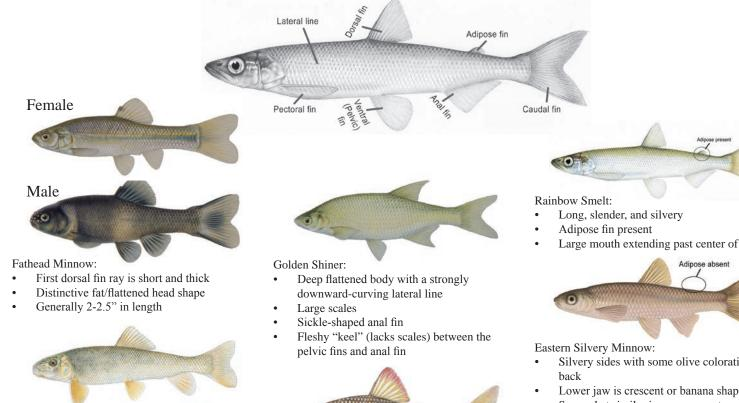
Michaud Pond Fort Kent, Aroostook Cty SPECIAL REGULATIONS APPLY Primary Fishery: BKT (S) Access: Walk in access. Notes: Fort Kent Community Golf Course. This pond is only open to youths 12 and under and accompanied by an adult. Map: Delorme atlas map 67 section C-4

Pearce Brook Houlton, Aroostook Cty SPECIAL REGULATIONS APPLY Primary Fishery: BKT (W) Access: Walk in access. Map: Delorme atlas map 53 section A-4

Stewart Pond Hodgdon, Aroostook Cty SPECIAL REGULATIONS APPLY Primary Fishery: BKT (S) Access: Walk in access. Map: Delorme atlas map 53 section B-3



How to Identify Common Legal (and Illegal) Baitfish



Sucker (White and Longnose):

- Mouth points downward with thick lips
- Large scales
- Adults can be over 22" in length



Lake Chub:

- Similar in appearance to Creek Chub, but lacks a dot at the base of the dorsal fin
- Mature adults may have bright orange/red spots where the pectoral fins meet the body



Creek Chub:

- Similar to Lake Chub but with a dark spot at base of dorsal fin
- Upper jaw extends at least to below front of eye



Northern Redbelly Dace:


- Two black lateral bands down body
- Males may exhibit bright red coloration on bellies
- Similar legal species include blacknose, longnose, pearl, and finescale dace



Common Shiner:

- Deep bodies with a slightly downward curving lateral line (curved less deeply than the golden shiner)
- Scales on sides near the front of the body are obviously taller than they are wide
- Mature individuals may have red fins (also known as the "Redfin Shiner")

Large mouth extending past center of the eye



- Silvery sides with some olive coloration on
- Lower jaw is crescent or banana shaped
- Somewhat similar in appearance to rainbow smelt, but adipose fin absent

<u>Please note</u>: These are common batifish, but are not the only legal baitfish species. For a complete list of legal and illegal baitfish, please consult the appropriate section of the most recent fishing rules and regulations law book. Thank you.

It is Illegal to Use These Fish as Bait WHEN IN DOUBT OR IF IT CANNOT BE IDENTIFIED, DON'T USE IT!





Brown Bullhead (hornpout, catfish)



Anything in the pike, muskie, or pickerel family



Spiny rayed fish: including, but not limited to, any bass, sunfish, perch, crappie, or any other fish that has hard, spiny rays on their fins.

*Any species not listed as legal baitfish: including, but not limited to, carp, rudd, goldfish, walleye, alewives, and sculpin.

Page 30

Use this measurement table to estimate the weight of your largemouth and smallmouth bass. It allows you to measure and release your catch quickly, without possibly injuring your bass by weighing it. This table was compiled using data collected from thousands of bass caught in Maine.

Smallmouth Bass				Largemouth Bass			
LENGTH	WEIGHT	LENGTH	WEIGHT	LENGTH	WEIGHT	LENGTH	WEIGHT
(in.)	(lb-oz)	(in.)	(lb-oz)	(in.)	(lb-oz)	(in.)	(lb-oz)
12	0 — 13	17 1/4	2 — 7	12	0 — 15	17 1/8	2 — 13
12 1/8	$0 - 13 \\ 0 - 14$	17 3/8	2 - 7 2 - 8	12 1/8	0 - 15 = 0 - 15	17 1/3	2 - 13 2 - 14
12 1/8	0 - 14	17 1/2	2 - 9	12 1/8	1 - 0	17 3/8	2 - 14 2 - 15
12 3/8	0 - 14	17 5/8	2 - 10	12 3/8	1 - 0	17 1/2	3 - 0
12 1/2	0 - 15	17 3/4	$2 - 10^{-10}$	12 1/2	1 - 1	17 5/8	3 - 1
12 5/8	0 - 15	17 7/8	2 - 12	12 5/8	1 - 1	17 3/4	3 - 2
12 3/4	1 — 0	18	2 — 13	12 3/4	1 — 2	17 7/8	3 — 3
12 7/8	1 — 0	18 1/8	2 — 14	12 7/8	1 — 2	18	3 — 4
13	1 — 1	18 1/4	2 — 15	13	1 — 3	18 1/8	3 — 5
13 1/8	1 — 1	18 3/8	3 — 0	13 1/8	1 — 4	18 1/4	3 — 6
13 1/4	1 — 2	18 1/2	3 — 1	13 1/4	1 — 4	18 3/8	3 — 8
13 3/8	1 — 2	18 5/8	3 — 2	13 3/8	1 — 5	18 1/2	3 — 9
13 1/2	1 — 3	18 3/4	3 — 3	13 1/2	1 — 5	18 5/8	3 — 10
13 5/8	1 — 3	18 7/8	3 — 4	13 5/8	1 — 6	18 3/4	3 — 11
13 3/4	1 — 4	19	3 — 5	13 3/4	1 — 7	18 7/8	3 — 12
13 7/8	1 — 4	19 1/8	3 — 6	13 7/8	1 — 7	19	3 — 14
14	1 — 5	19 1/4	3 — 7	14	1 — 8	19 1/8	3 — 15
14 1/8	1 — 6	19 3/8	3 — 8	14 1/8	1 — 9	19 1/4	4 — 0
14 1/4	1 — 6	19 1/2	3 — 9	14 1/4	1 — 9	19 3/8	4 — 1
14 3/8	1 — 7	19 5/8	3 — 10	14 3/8	1 - 10	19 1/2	4 — 3
14 1/2	1 — 7	19 3/4	3 — 11	14 1/2	1 - 11	19 5/8	4 — 4
14 5/8	1 — 8	19 7/8	3 — 12	14 5/8	1 — 11	19 3/4	4 — 5
14 3/4	1-9	20	3 — 13	14 3/4	1 — 12	19 7/8	4 — 7
14 7/8	1-9	20 1/8	3 — 15	14 7/8	1 — 13	20	4 — 8
15	1 - 10	20 1/4	4-0	15	1 — 14	20 1/8	4 — 10
15 1/8	1 - 10	20 3/8	4-1	15 1/8	1 — 14	20 1/4	4 - 11
15 1/4	1 - 11	20 1/2	4-2	15 1/4	1 - 15	20 3/8	4 — 12
15 3/8	1 - 12	20 5/8	4-3	15 3/8	2 - 0	20 1/2	4 — 14
15 1/2	1 - 12	20 3/4	4 5	15 1/2	2 - 1	20 5/8	4 — 15
15 5/8	1 - 13	20 7/8 21	4 - 6	15 5/8	2 - 2	20 3/4	5 - 1
15 3/4 15 7/8	$1 - 14 \\ 1 - 15$	21 21 1/8	4 - 7 4 - 9	15 3/4 15 7/8	2 - 2 2 - 3	20 7/8 21	5 - 2 5 - 4
15 7/8	1 - 15 1 - 15	21 1/8	4 - 9 4 - 10	16	2 - 3 2 - 4	21 1/8	5 - 4 5 - 5
16 1/8	1 - 13 2 - 0	21 1/4 21 3/8	4 - 10 4 - 11	16 1/8	2 - 4 2 - 5	21 1/8	5 - 3 5 - 7
16 1/8	2 = 0 2 = 1	21 3/8	4 - 11 4 - 12	16 1/8	2 - 3 2 - 6	21 1/4 21 3/8	5 - 7 5 - 9
16 3/8	2 - 1 2 - 2	21 1/2 21 5/8	4 - 12 4 - 14	16 3/8	2 = 0 2 = 7	21 3/8	5 - 10
16 1/2	2 - 2 2 - 2	21 3/8	4 - 14 4 - 15	16 1/2	2 - 7 2 - 8	21 1/2 21 5/8	5 - 10 5 - 12
16 5/8	2 - 3	21 7/8	5 - 1	16 5/8	2 - 9	21 3/8	5 - 12 5 - 13
16 3/4	2 - 4	22 22	5 - 2	16 3/4	2 - 10	21 7/8	5 - 15
16 7/8	2 - 5			16 7/8	2 - 10 2 - 11	22	6 - 1
17	$\frac{2}{2-6}$			17	$\frac{2}{2} - 12$		
17 1/8	$\frac{1}{2} - \frac{1}{6}$						



MOSES is reeling in a big one!

Now it's your turn....

Purchase your fishing license online, and you can enjoy the outdoors immediately! Licenses are available 24 hours a day, seven days a week!

Go to <u>www.mefishwildlife.com</u> and click this button:

Buy Licenses

and click this button:


Lifetime Licenses Available!



Pass on a Maine

tradition... ...and a gift to last a lifetime!

Support Public Access, Sustain Maine's Outdoor Traditions, Become An Outdoor Partner! When you join the Outdoor Partners Landowner Relations Program, your money



Go to **www.mefishwildlife.com** for more info!



OUTDOOR PARTNERS

By Becoming An Outdoor Partner You:

- Preserve, protect and enhance Maine's outdoors.
- Help ensure access for outdoor recreation.
- + Receive outstanding value and discounts throughout Maine.

You also receive:

- + Membership card
- + Newsletter
- + Decal



goes directly to protecting Maine's longstanding tradition of public access. Johning is simple – purchase with your license or on our online store for just \$15.00, and agree to abide by a code of ethics. Join today, and receive valuable discounts from these supporting businesses!

Mathematical Structure

Interview

<t





Fishing Notes

